

No. 44 of 1970

### IN THE JUDICIAL COMMITTEE OF THE PRIVY COUNCIL

ON APPEAL

FROM THE FEDERAL COURT OF MALAYSIA (APPKILATE JURISDICTION)

### BETWEEN:

THE GOVERNMENT OF THE STATE OF PENANG and

THE CENTRAL ELECTRICITY BOARD OF THE FEDERATION OF MALAYA

(Defendants) Appellants

- and -

BENG HONG OON alias LIM BENG HONG (Married Woman) OON GUAN YONG OON PEH TCHIN and OON PEH SENG

(Plaintiffs) Respondents

### RECORD OF PROCEEDINGS

UMIVERGITY OF LONDON
INSTITUTE CONTROL OF CONTROL

LECT OF AN ACCUSE

25 RUCCES, LONG
LONGON, LONG

STEPHENSON HARWOOD & TATHAM, Saddlers' Hall, Gutter Lane, Cheapside, London, E.C.2. Solicitors for the Appellants.

COWARD CHANCE & CO., St. Swithin's House, Walbrook, London, E.C.4.

Solicitors for the Respondents.

### IN THE JUDICIAL COMMITTEE OF THE PRIVY COUNCIL

### ON APPEAL

FROM THE FEDERAL COURT OF MALAYSIA (APPELLATE JURISDICTION)

### BETWEEN:

THE GOVERNMENT OF THE STATE OF PENANG

and

THE CENTRAL ELECTRICITY BOARD OF THE FEDERATION OF MALAYA

(Defendants) Appellants

- and -

BENG HONG OON alias LIM BENG HONG (Married Woman) OON GUAN YONG OON PEH TCHIN and OON PEH SENG

(Plaintiffs) Respondents

### RECORD OF PROCEEDINGS

### INDEX OF REFERENCE

Description of Document	Date	Page		
IN THE HIGH COURT OF THE FEDERATION OF MALAYSIA AT PENANG				
Amended Writ of Summons	17th April 1962	1		
Further Amended Statement of Claim	3rd November 1966	4		
Amended Statement of Defence and Counterclaim of First Defendants	28th February 1968	11		
Defence of Second Defendants	30th August 1963	14		
ment of Defence of First Defendants Defence and Defence to Counterclaim of First Defendant	16th July 1968	16		
	N THE HIGH COURT OF THE FEDERATION  MALAYSIA AT PENANG  Amended Writ of Summons  Further Amended Statement of Claim  Amended Statement of Defence and Counterclaim of First Defendants  Defence of Second Defendants  Amended Reply to Amended Statement of Defence of First  Defendants Defence and Defence to Counterclaim of First	N THE HIGH COURT OF THE FEDERATION OF  MALAYSIA AT PENANG  Amended Writ of Summons  Further Amended Statement of Claim  Amended Statement of Defence and Counterclaim of First Defendants  Defence of Second Defendants  Amended Reply to Amended Statement of Defence of First Defendants Defence and Defence to Counterclaim of First  17th April 1962  3rd November 1966  28th February 1968  30th August 1963		

No.	Description of Document	Date	Page
6.	Amended Reply to Defence of Second Defendants	16th July 1968	19
7.	Notes of Evidence		
	Sub-Index		
	Plaintiffs' Counsel's Opening		21
	Plaintiffs' Evidence:-		
	P.W.1 - Beng Hong Oon alias Lim Beng Hong a/s in English	8th/9th July 1968	
	Examination	Ì	25
	Cross-Examination on behalf of Second Defendants	10th July 1968	35
	Cross-Examination on behalf of First Defendants		<b>3</b> 8
	Re-Examination		39
	P.W.2 - Ayub bin Saub a/s in English - interposed		
	Examination	9th July 1968	28
	Cross-Examination on behalf of First Defendants		29
	Cross-Examination on behalf of Second Defendants		32
	Re-Examination		32
	First Defendants' Evidence:		
·	D.W.l - Piara Singh a/s in English		
	Examination	10th July 1968	40
	Cross-Examination on behalf of Second Defendants		42
	Cross-Examination on behalf of Plaintiffs		43
	Re-Examination		45
ļ			

No.	Description of Document	Date	Page
7.	Notes of Evidence (continued)		
	First Defendants' Evidence (conti	inued):	
	D.W.2 - Mohamed bin Khamis a/s in English		
	Examination	10th July 1968	46
	Cross-Examination on behalf of Second Defendants		48
	Cross-Examination on behalf of Plaintiffs		49
	Re-Examination		51
	Counsel for Second Defendants' Address to the Court	llth July 1968	52
	Counsel for First Defendants' Address to the Court		55
	Counsel for Plaintiffs' Closing Speech		57
8.	Judgment of Mr. Justice Gill	19th February 1969	59
9.	Formal Judgment	19th February 1969	83
	IN THE FEDERAL COURT OF MALAYSIA (APPELLATE JURISDICTION)		
10.	Notice of Appeal	14th March 1969	84
11.	Amended Memorandum of Appeal	29th July 1969	86
12.	Notes of Argument recorded by Azmi, Lord President	29th July 1969	88
13.	Notes of Argument recorded by Ali, J.	29th July 1969	95
14.	Notes of Argument recorded by Suffian J.	29th July 1969	99

No.	Description of Document	Date	Page
15.	Judgment of Azmi, Lord President	9th February 1970	104
16.	Judgment of Ali, J.	9th February 1970	115
17.	Judgment of Suffian, J.	9th February 1970	134
18.	Order of Federal Court	9th February 1970	135
19.	Order granting Final Leave to Appeal to His Majesty the Yung Di Pertuan Agong	17th August 1970	138

## EXHIBITS

Exhibit Mark	Description of Document	Date	Page
Pla	untiffs' Exhibits		
AB.1	Map - Standard Sheet 8-C-IV relating to Bagan Ajam area		139
AB.2	Agreed Bundles of Title Deeds as follows:-		
	1. List for Requisition for Official Search		140
	2. Form of Requisition for Official Search		140
	3. Form of Official Certifi- cate of Search of Lot 275 Mk. 14 B.W.H.	4th May 1963	142
	4. Form of Official Certifi- cate of Search of Lot 275 (1) Mk.14 B.W.H.	4th May 1963	147
	5. True copy of Indenture No. 4276	10th November 1852	152
	6. True copy of Deed Regd. No. 492 of 1881 in favour of Walter Scott Pether- bridge	11th June 1880	155
		i	

	<del></del>			,
Exhibit Mark		Description of Document	Date	Page
AB.2 (contd.		True copy of Deed Regd.No. 493 of 1881 in favour of David Brown and Lawrence Combe Brown	11th June 1880	161
	8.	True copy of Deed Regd.No.727 of 1881 in favour of Abdul Cauder	8th August 1881	164
	9.	Certified copy of Deed Regd. No. 913 of 1885 in favour of Frank Arthur Palmer	lst May 1883	172
	10.	Certified copy of Deed Poll Regd. No. 155 Volume XVII in favour of Arthur Palmer	24th March 1887	173
	11.	Copy of Indenture in favour of Khoo Chow Eng Regd.No. 138 - Volume XII	27th August 1897	175
	12.	Copy of Deed Poll in favour of Khoo Chow Eng Regd.No. 139 - Volume XII	27th August 1897	177
	13.	Certified copy of Deed Poll in favour of Lim Huck Cheow Regd. No. 46 - Volume 113	18th February 1903	179
	14.	Certified copy of Deed Poll in favour of Goh Goh Regd. No. 80 - Volume 335	8th July 1913	181
	15.	Certified copy of Statutory Reconveyance in favour of Goh Goh Regd.No. 187 - Volume 555	22nd January 1923	183
		Certified copy of Order of Court made in O.S. 1934 No. 104 Regd. No. 107 - Volume 783	31st August 1934	185
	17.	Certified copy of Conveyance in favour of M. Goh Regd.No.60 - Volume 785	11th March 1935	187
	18.	Certified copy of Conveyance in favour of Chow Hok Kin and Hiar Eng Goay (Lot 275(3))	11th March 1935	189
				· · · · · · · · · · · · · · · · · · ·
				ŧ

Exhibi Mark	†	Description of Document	Date	Page
AB.2 (contd.	19.	Certified copy of Conveyance in favour of Goh Cheng Be and 3 others Regd. No. 62 - Volume 837	5th November 1938	191
	20.	Conveyance in favour of Tan Gook Kim Regd. No. 32 - Volume 858	14th June 1940	194
	21.	Conveyance in favour of Ng Khoon Kioon Regd. No. 38 - Volume 861	26th August 1940	198
	22.	Conveyance in favour of Ng Khoon Kioon Regd. No. 76 - Volume 865	27th November 1940	201
	23.	Certified copy of Conveyance in favour of Lim Beng Hong - Lot 275(1) - 1/4 share - Regd. No. 59 - Volume 893	9th August 1904	204
	24.	Conveyance in favour of Beng Hong Oon (Lot 275(3)) Regd. No. 147 - Volume 903	26th June 1947	206
	25.	Conveyance in favour of Oon Guan Yong (Lot 275(1) - 1/4 share) Regd. No. 31 - Volume 964	1st November 1952	210
	26.	Conveyance in favour of Oon Beh Tchin and Oon Beh Seng (Lot 275(1) - 2/4 share) Regd. No. 70 - Volume 985	22nd June 1955	213
	27.	Lease 1182	11th August 1959	216
AB.3		eed Bundle of Survey Maps follows:-		
	1.	Plan Sheet No. 139 of land containing an area of 94a. 3r.llp. Prior to 1852		222
	2.	Plan of Block Sheet (Kelly Plan)	1891/93	223
	3.	Plan of Marginal Sheet (Kelly Plan)	1891/93	224

	_			
Exhibit Mark	4	Description of Document	Date	Page
AB.3 (contd.)		Plan of Published Sheet (Kelly Plan)	1891/93	225
	5.	Plan No. 1174 showing survey for fixation of Obelisks along sea coat Mukim 14 P.W. North	9th December 1924	226
	6.	Plan No. 4234 of Lots 275(1), 275(2), 275(3) etc. Mukim 14 P.W. North	30th December 1924	227
	7-	Plan No. 2867 of Lots 275(1), 275(3) and 275(4) Mukim 14 P.W. North	2nd February 1935	228
AB.4	and	eed Bundle of Correspondence Miscellaneous Documents as lows:-		
	1-2.	. Photostat copy of Government Notification No. 363	27th June 1895	229
	3.	Letter B.H. Oon to Collector of Land Revenue Butterworth	28th June 1955	233
	4.	Letter Collector of Land Revenue Butterworth to Lim, Lim & Oon	21st November 1955	234
	5.	Letter B.H. Oon to Collector of Land Revenue Butterworth	16th March 1956	235
	6.	Letter Hogan, Adams & Allan to Collector of Land Revenue Butterworth	8th November 1958	236
:	7•	Letter Collector of Land Revenue Butterworth to Hogan, Adams & Allan	12th December 1958	237
	8.	Letter Hogan, Adams & Allan to Collector of Land Revenue Butterworth	18th December 1958	238
	9.	Letter B.H. Oon to Collector of Land Revenue Butterworth	lst November 1961	239
:	10,	Letter Collector of Land Revenue Butterworth to Lim, Lim & Oon	2nd November 1961	239
	11.	Letter B.H. Oon to Collector of Land Revenue Butterworth	4th November 1961	240

## (viii)

***************************************			d
Exhibi Mark	Description of Document	Date	Page
AB.4 (contd.)	12. Letter District Officer Butterworth to Lim, Lim & Oon	7th December 1961	241
	13. Letter Lim, Lim & Oon to Collector of Land Revenue Butterworth	9th December 1961	242
	14. Notice No. 87 of 1962 from Lim, Lim & Oon to the State Secretary, the Central Electricity Board and the Legal Adviser Penang	13th March 1962	243
	15. Letter Penasihat Undang Pulau Pinang to Lim, Lim & Oon	15th March 1963	245
	16. Letter Lim, Lim & Oon to the District Manager, Central Electricity Board Butterworth	16th March 1962	246
	17. Letter from Shearn, Delamore & Co. to Lim, Lim & Oon	22nd March 1962	247
	18- Letter Timbalan Pemungut Hasil 19. Tanah Butterworth to Lim, Lim & Oon	24th July 1963	248
	20. Letter Collector of Land Revenue Butterworth to the Secretary, Central Electricity Board	28th December 1957	250
	21. Letter Lim, Lim & Oon to the Legal Adviser Penang	23rd July 1964	252
	22- Booklet entitled "Your Land" 35.		253
	36- Le ter Shearn, Delamore & Co. 37. to Lim, Lim & Oon	20th February 1967	264
P5	Letter	23rd May 1968	265
P15	A Plan		266
Def	endants' Exhibits		
<b>D</b> 6	Register of T.O.L. for years 1949 and 1950		267
107	Register of T.O.L. for the year 1959		269
}			

Exhibit Mark	Description of Document	Date	Page
D8	Notice of Revocation	12th May 1955	272
D9	T.O. Licence	lst April 1954	273
Dlo	T.O. Licence		274
DllA	Letter from District Officer Butterworth	29th October 1957	275
DllB	Letter from District Officer Butterworth	22nd October 1958	277
D12	Kellys Plan	In fold	ler
D13	Original Plan	In folder	
D14	Original Plan	In fold	ler

# PRIVY COUNCIL BUT NOT REPRODUCED

Description of Document	Date
Notice of Motion for leave to amend Memorandum of Appeal	18th July 1969
Affidavit in support of above Motion	17th July 1969
Order allowing amendment to Memorandum of Appeal	29th July 1969
Written Submissions on behalf of the Appellants	
Notice of Motion for conditional leave to appeal to His Majesty the Yang di Pertuan Agong	2nd March 1970
Affidavit in support of above Motion	2nd March 1970
Order granting conditional leave to Appeal	11th May 1970

### IN THE JUDICIAL COMMITTEE OF THE PRIVY COUNCIL

#### ON APPEAL

FROM THE FEDERAL COURT OF MALAYSIA (APPELLATE JURISDICTION)

### BETWEEN:

THE GOVERNMENT OF THE STATE OF PENANG and THE CENTRAL ELECTRICITY BOARD OF THE FEDERATION OF MALAYA

(Defendants) Appellants

- and -

BENG HONG OON alias LIM BENG HONG (Married Woman) OON GUAN YONG OON PEH TCHIN and

OON PEH SENG (Plaintiffs) Respondents

#### RECORD OF PROCEEDINGS

### No. 1

### AMENDED WRIT OF SUMMONS

AMENDED WRIT OF SUMMONS (0.2)r. 3)

IN THE HIGH COURT AT PENANG

Civil Suit 1962 No. 118

### Between

1. Beng Hong Oon alias Lim Beng Hong (m.w.)

2. Oon Guan Yong

3. Oon Peh Tchin

4. Oon Peh Seng Plaintiffs

### And

1. The Government of the State of Penang

2. The Central Electricity Board of the Federation of Malaya

Defendants

In the High Court of the Federation of Malaysia at Penang

No. 1

Amended Writ of Summons

17th April 1962

Amended 18th day of June 1963 oursuant to Order of Court dated 20 Assistant Registrar Court, day Senior A Supreme the

No. 1

Amended Writ of Summons

17th April 1962 (continued) DATO SIR JAMES THOMSON, P.M.N., P.J.K. CHIEF JUSTICE OF THE FEDERATION OF MALAYA IN THE NAME AND ON BEHALF OF HIS MAJESTY THE YANG DI-PERTUAN AGONG.

- To 1. The Government of the State of Penang.
  - 2. The Central Electricity Board of the Federation of Malaya.

We COMMAND you, that within 8 days after the service of this Writ on you, inclusive of the day of such service, you do cause an appearance to be entered for you in an action at the suit of Beng Hong Oon alias Lim Beng Hong, Oon Guan Yong, Oon Peh Tchin, Oon Peh Seng

10

AND TAKE NOTICE that in default of your so doing the Plaintiffs may proceed therein and judgment may be given in your absence.

WITNESS Sarwan Singh Gill Registrar of the Supreme Court in Federation of Malaya the 17th day of April, 1962.

Sd. Lim, Lim & Oon

Sd. Ajaib Singh

Plaintiffs Solicitors

Assistant Registrar, High Court. 20

N.B. - This Writ is to be served within twelve months from the date thereof, or, if renewed, within six months from the date of the last renewal, including the day of such date and not afterwards.

The Defendant (or Defendants) may appear hereto by entering an appearance (or appearances) either personally or by Solicitor, at the Registry of the High Court at

A Defendant appearing personally may, if he desires, enter his appearance by post, and the appropriate forms may be obtained by sending a Postal Order of \$3.00 with an addressed envelope to the Assistant Registrar of the High Court at

- 1. The 1st Plaintiff as owner in fee simple in possession of Lot 275(3) Mukim 14 in the Northern District of Province Wellesley claims a declaration that the said Lot 275(3) is bounded on the west by the sea beach as set out in Indenture No. 4276 dated the 10th day of November 1852 and not by Lot 808 Mukim 14 in the Northern District of Province Wellesley.
- 2. The Plaintiffs as owners in equal shares in possession of Lot 275(1) Mukim 14 in the Northern District of Province Wellesley jointly and severally claim a declaration that the said Lot 275(1) is bounded on the west by the sea beach as set out in Indenture No. 4276 dated 10.11.1852 and not by the said Lot 808.
  - 3. The Plaintiffs jointly and severally claim a declaration that as such co-owners they are entitled to that portion being alluvion above high water mark at ordinary spring tides which has adhered to and still is increasingly adhering the said Lots 274(1) and 275(3) by gradual slow imperceptible and natural degrees and part of which alluvion is now known as the said Lot 808.

20

40

- 4. The 1st Plaintiff claims a declaration that as owner in fee simple in possession of the said Lot 275(3) she is entitled to free and unrestricted access to the sea over every part of the said alluvion from every part of the said Lot 275(3).
- 5. The Plaintiffs claim a declaration that as coowners of the said Lot 275(1) they are jointly and severally entitled to free and unrestricted access to the sea over every part of the said alluvion from every part of the said Lot 275(3).
  - 6. The Plaintiffs claim that Lease dated the 12th day of August 1959 granted by His Excellency the Governor of the State of Penang to the second Defendant the Central Electricity Board of the Federation of Malaya and registered at the Land Office Butterworth as No. 831 of 1959 be declared null and void.
  - 7. An Order for removal of the brick building fence or any erection on the said Lot 808.
  - 8. An injunction restraining the Defendant, its

In the High Court of the Federation of Malaysia at Penang

No. 1

Amended Writ of Summons

17th April 1962 (continued)

agents and servants from further building or erecting on the said Lot 808.

9. Peaceable vacant possession of the said Lot 808.

No. 1

10. Damages.

Amended Writ of Summons

11. Other reliefs.

12. Costs.

17th April 1962 (continued)

Sd. Lim, Lim & Oon.

### Solicitors for the Plaintiffs.

THIS WRIT was issued by Messrs. LIM, LIM & OON, of No. 29, Church Street, Penang whose address for service is at No. 29, Church Street, Penang, solicitors for the said Plaintiffs who resides at No. 2837 Bagan Jermal, Butterworth.

A copy of this Writ was served by me at Legal Adviser Office at Supreme Court Building, Penang on the Defendant Mohamed Haji Ishar Chief Clerk Legal Adviser, Penang, on Wednesday the 18th day of April, 1962 at the hour of 9.35 a.m.

(Signed)

20

10

Indorsed the 18th day of April, 1962.

(Signed)

(Address) c/o Supreme Court, Penang.

No. 2

No. 2

FURTHER AMENDED STATEMENT OF CLAIM

Further Amended Statement of Claim

## FURTHER AMENDED STATEMENT OF CLAIM

3rd November 1966

l. The first Plaintiff is the wife of the second Plaintiff. The third and fourth Plaintiffs are the sons of the first and second Plaintiffs. The fourth Plaintiff is a student residing in Essex, England and sues by his attorney the first Plaintiff.

- 2. The second Defendant is a body corporate incorporated by statute under the Electricity Ordinance 1949 (No. 30 of 1949).
- 3. The first second third and fourth Plaintiffs are together the registered owners in equal undivided shares of the fee simple absolute in possession of the land known as Lot 275(1) situate in Mukim 14 in the Northern District of Province Wellesley (hereinafter referred to as Lot 275(1)) and the first Plaintiff is the registered owner of the fee simple absolute in possession of the land known as Lot 275(3) situated in the said Mukim and District (hereinafter referred to as Lot 275(3)).

10

- By an Indenture No. 4276 (hereinafter called "the Original Grant") dated the 10th November 1852 and made between the East India Company on behalf of Her Majesty Queen Victoria of the one part and Forbes Scott Brown of the other part the East India Company granted to the said Forbes Scott 20 Brown all that piece of land (comprising inter alia the land now known as Lots 275(1) and 275(3)) situated in the Division of Bagan Bahroo in the District of Telok Ayer Tawar in Province Wellesley, bounded and measuring as follows, East by E.I. Company, and Boontah Loosoo's grounds Four thousand Nine hundred and thirty five feet West by Sea Beach Four thousand and sixty seven feet North by Road One thousand nine hundred and four feet South by 30 Fakir and Che Mohamed's lands Eight hundred and ninety six feet agreeably to the Plan endorsed thereon, certified under the hand of Ian Moniet Land Surveyor, Estimated to contain an area of Ninety four square acres three square roods and eleven square poles together with the appurtenances TO HAVE and TO HOLD the same unto the said Forbes Scott Brown Esquire, his Executors, Administrators and Assigns, for ever. The Plaintiffs will refer to the Original Grant at the trial for the full 40 terms and effect thereon.
  - 5. The Plaintiffs will at the trial refer to an Official Search to show the intermediate dealings in the lands upon which the Plaintiffs' titles are based.
  - 6. By an Indenture dated the 9th August 1944 (Registered No. 59 Volume 893) a one undivided

In the High Court of the Federation of Malaysia at Penang

No. 2

Further Amended Statement of Claim

3rd November 1966 (continued)

No. 2

Further Amended Statement of Claim

3rd November 1966 (continued) fourth (1) share right title and interest in and to Lot 275(1) was conveyed to the first Plaintiff in fee simple.

- 7. By an Indenture dated the 26th June 1947 (Registered No. 147 Volume 903) Lot 275(3) was conveyed to the first Plaintiff in fee simple.
- 8. By an Indenture dated the 1st November 1952 (Registered No. 31 Volume 964) a further undivided fourth (4) share in and to Lot 275(1) was conveyed to the second Plaintiff in fee simple.

10

20

30

- 9. By an Indenture dated the 22nd June 1955 (Registered No. 70 Volume 985) the remaining two undivided fourth (2/4) share in and to Lot 275(1) was conveyed to the third and fourth Plaintiffs in fee simple as joint tenants.
- 10. Since the date of the Original Grant a strip of dry land (hereinafter called "the Alluvion") comprising an area of about four (4) acres or thereabouts has been forced by the action of the sea and now lies above the high water mark of ordinary tides along the westerly extremity of Lots 275(1) and 275(3). The Alluvion has increased gradually slowly imperceptibly and naturally through the years and is still increasing in like manner.
- 11. The Plaintiffs and their predecessors in title have for upwards of sixty years planted and cultivated coconut trees on the Alluvion and are and were at all material times together in possession thereof until they were wrongfully ousted from a part thereof by the first and second Defendants in the manner hereinafter alleged.
- 12. In the premises the Plaintiffs contend that the line of medium high tide of the sea between the ordinary spring and neap tides from time to time constitutes the westerly boundary of Lots 275(1) and 275(3) and that accordingly the first second third and fourth Plaintiffs are together entitled to the fee simple absolute in possession of that part of the Alluvion (hereinafter called "the Alluvion of Lot 275(1)") which lies along the westerly extremity of Lot 275(1) and the first Plaintiff is entitled to the fee simple absolute in possession of that part of the Alluvion (hereinafter called "the Alluvion of Lot 275(3)") which

lies along the westerly extremity of Lot 275(3).

- 13. In the alternative the first second third and fourth Plaintiffs are in the premises severally entitled to free and unrestricted access to the sea from every part of Lot 275(1) over every part of the Alluvion of Lot 275(1) and the first Plaintiff is entitled to free and unrestricted access to the sea from every part of Lot 275(3) over every part of the Alluvion of Lot 275(3).
- 10 14. The first Defendant well knowing that the Plaintiffs were together in possession of the Alluvion and that they claimed together to be entitled to the fee simple absolute in possession therefor purported by an Indenture of Lease dated the 12th August 1959 under the hand of His Excellency the Governor of Penang (registered at the Land Office Butterworth as No. 831 of 1959) to demise a portion (therein called Lot 808 Mukim 14 Northern District of Province Wellesley and hereinafter called "Lot 808") of the Alluvion estimated to contain an area of 119,287 square feet for a term of 33 years to the Second Defendant.
  - 15. In the premises the Plaintiffs contend that the said Indenture of Lease is and was at all material times null and void and of no effect.
  - 16. Sometime about the year 1958 the second Defendant by its servants or agents wrongfully entered into possession of Lot 808 and has since that date wrongfully remained and threatened to continue to remain in wrongful possession thereof.

30

40

- 17. Sometime about the year 1958 the second Defendant by its servants or agents wrongfully cut down coconut trees growing on Lot 808 and erected thereon a one storey brick building.
- 18. By reason of the acts of the first and second Defendants alleged in paragraphs 14, 15, 16 and 17 hereof the first second third and fourth Plaintiffs have suffered loss and damage. Further and in the alternative by reason of the aforesaid acts the first second third and fourth Plaintiffs have been denied free and uninterrupted access to the sea from every part of Lot 275(1) over every part of Lot 808 as is comprised in the Alluvion of Lot 275(1) and the first Plaintiff has been denied

In the High Court of the Federation of Malaysia at Penang

No. 2

Further Amended Statement of Claim

3rd November 1966 (continued)

No. 2

Further Amended Statement of Claim

3rd November 1966 (continued) free and uninterrupted access to the sea from every part of Lot 275(3) over every part of Lot 808 as is comprised in the Alluvion of Lot 275(3).

- 19. In the premises the second Defendant wrongfully retains possession of lot 808 and the first Defendant wrongfully retains possession thereof through the second Defendant.
- 20. The Plaintiffs therefore claim as follows:-
  - (1) The first Plaintiff claims against the first and second Defendants:-
    - (a) A declaration that the line of the medium high tide of the sea between the ordinary spring and neap tides from time to time constitutes the westerly boundary of Lot 275(3).
    - (b) A declaration that the first Plaintiff is entitled to the fee simple absolute in possession of that part of the Alluvion which lies along the westerly extremity of Lot 275(3) 20 and above the line of the medium high tide of the sea between ordinary spring and neap tides.

10

30

- (c) In the alternative a declaration that the first Plaintiff as the owner in fee simple in possession of Lot 275(3) is entitled to free and uninterrupted access to the sea over every part of such part of the Alluvion from every part of Lot 275(3).
- (d) In the further alternative a declaration that as against the first and second Defendants the first Plaintiff is entitled to possession of that part of the Alluvion which lies along the westerly extremity of Lot 275(3) and above the line of the medium high tide of the sea between ordinary spring and neap tides.

- (e) (d) A mandatory injunction for the removal of the said fence and the said brick building erected on and any or whatever construction or constitution on Lot 808.
- (f) (e) Vacant possession of all that part of Lot 808 which adjoins Lot 275(3).
- (g) (f) Mesne profits from about the year 1958 until delivery of possession of all the Alluvion which adjoins Lot 275(3).
- (h) (g) Damages.
- (2) The first second third and fourth Plaintiffs claim against the first and second Defendants:-
  - (a) A declaration that the line of the medium high tide of the sea between the ordinary spring and neap tides from time to time constitutes the westerly boundary of Lot 275(1).
  - (b) A declaration that the first second third and fourth Plaintiffs are together entitled in equal undivided shares to the fee simple absolute in possession of that part of the Alluvion which lies along the westerly extremity of Lot 275(1) and above the line of medium high tide of the sea between ordinary spring and neap tides.
  - (c) In the alternative a declaration that the first second third and fourth Plaintiffs as the owners in equal undivided shares of the fee simple absolute in possession of Lot 275(1) are severally entitled to free and uninterrupted access to the sea over every part of such part of the Alluvion from every part of Lot 275(1).
  - (d) In the further alternative a declaration that as against the first and second Defendants the first second

No. 2

Further Amended Statement of Claim

3rd November 1966 (continued)

20

10

**3**0

In the High Court of the Federation of Malaysia at Penang No. 2		third and fourth entitled to posse of the Alluvion w westerly extremit above the line of tide of the sea b spring and neap to
Further Amended Statement of Claim	(e) <b>(d)</b>	A declaration that of Lease dated the is void and of no
3rd November	(f) <del>(e)</del>	Vacant possession

Plaintiffs are ession of that part which lies along the ty of Lot 275(1) and the medium high etween ordinary des.

at the said Indenture he 12th August 1959 o effect.

10

- 1966 (continued)
- n of all that part of Lot 808 which adjoins Lot 275(1).
- (g) <del>(£)</del> Mesne profits from about the year 1958 until delivery of possession of all the Alluvion which adjoins Lot 275(1).
- (h) (g) Damages.
- (3) (a) Costs.
  - (b) Further or other relief.

Delivered this 3rd day of May 1962.

20

Re-Delivered this 18th day of June 1963. Re-Delivered this 3rd day of November 1966.

### Sd. Lim, Lim & Oon. Solicitors for the Plaintiffs.

Amended 18th day of June 1963 pursuant to Order of Court herein dated the 6th day of June 1963.

> Sd. Ajaib Singh (L.S.) Senior Assistant Registrar Supreme Court, Penang.

30

Amended this 3rd day of November 1966 pursuant to Order of Court herein dated the 21st day of October 1966.

> Sd. Amuar  $(L_s)$ Senior Assistant Registrar High Court, Penang.

### No. 3

# AMENDED STATEMENT OF DEFENCE AND COUNTER-CLAIM OF FIRST DEFENDANTS

### AMENDED STATEMENT OF DEFENCE OF DEFENDANT NO. 1

- 1. The First Defendant admits paragraphs 1, 2, 3, 4, 5, 6, 7, 8 and 9 of the Amended Statement of Claim. The First Defendant will refer at the trial to the indenture No. 4276 referred to in paragraph 4 of the Amended Statement of Claim for the full terms and effect thereof.
- 2. With regard to paragraph 10 of the Amended Statement of Claim, the First Defendant admits that a strip of dry land above high water mark (hereinafter referred to as "Alluvion") has been formed along the western extremity of Lots 275(1) and 275(3), but makes no admission as to the manner in which such alluvion was formed.
- 3. Paragraph 11 of the Amended Statement of Claim is denied.
- 20 4. Paragraph 12 and 13 of the Amended Statement of Claim are denied.

10

30

- 5. With regard to paragraph 14 of the Amended Statement of Claim the First Defendant admits that by an indenture of lease dated 12th August 1959 under the hand of His Excellency the Governor of Penang Lot 808 Mukim 14 Northern District of Province Wellesley was demised to the 2nd Defendant, and denies that the Plaintiffs were ever in possession of or entitled to any fee simple in respect of the alluvion.
- 6. Paragraphs 15, 16 and 17 of the Amended Statement of Claim are denied.
- 7. Paragraph 18 of the Amended Statement of Claim is denied.
- 8. Paragraph 19 of the Amended Statement of Claim is denied.
- 9. The 1st Defendant denies paragraph 20(1)(d) of the further smended Statement of Claim of the Plaintiffs and aver that the Plaintiffs are not

In the High Court of the Federation of Malaysia at Penang

No. 3

Amended Statement of Defence and Counter-Claim of First Defendants

28th February 1968

No. 3

Amended Statement of Defence and Counter-Claim of First Defendants

28th February 1968 (continued) entitled to a declaration sought for in that paragraph.

10. The 1st Defendant denies paragraphs 20(2)(d) and aver that the Plaintiffs are not entitled to a Declaration sought for in that paragraph.

### 11. The Defendant maintains:-

- (a) that the land originally granted by the indenture dated 10th of November, 1852 was of a specific area of approximately 94 acres 3 roods 11 poles.
- (b) that the western boundary of the said land as set out in the said indenture dated 10th November, 1852 was fixed and determined and not removable.
- (c) that the ownership of Lots 275(1) and 275(3) does not give the Plaintiffs any right over the alluvion.
- (d) that the alluvion is the property of the First Defendant.
- (e) that the Plaintiffs having on their own accord and volition applied for temporary occupation licences over the alluvion are estopped from denying the First Defendant's title thereto.
- (f) that the lease dated the 12th of August 1959 granted by His Excellency the Governor of Penang to the Central Electricity Board of the Federation of Malaya and registered in the Land Office as 831 of 1959 was lawfully granted and therefore valid in law.
- (g) that the Plaintiffs are not entitled to any right whatsoever over the alluvion by reason of the ownership of Lots 275(1) and 275(3).
- (h) That the Plaintiffs have not suffered any loss or damage by reason of the lease dated the 12th of August, 1959 of Lot 808.
- 10. The First Defendant prays that the Plaintiffs' claims be dismissed with costs.

10

20

### COUNTER-CLAIM

- l. In the year 1956 the First Plaintiff erected a fence on the land comprised in Lot 808 and thereby committed trespass. The said fence encroached onto the said lot to the distance of 141 feet approximately. The First Plaintiff has failed to remove the said fence in spite of requests by the First Defendant so to do.
- 2. The Defendant prays for:-
- 10 (a) an order requiring the First Plaintiff to remove the said fence.
  - (b) damages for trespass.
  - (c) costs.
  - (d) and such other order as this Honourable Court may deem fit.

Dated this 28th day of February, 1968.

Sd. Ajaib Singh

(AJAIB SINGH)

Senior Federal Counsel for and on behalf of the First Defendant abovenamed whose address for service is c/o Attorney-General's Chambers, Malaysia, Kuala Lumpur.

To:

Messrs. Lim, Lim & Oon, Advocates & Solicitors, 29 Church Street, Penang.

(Solicitors for the Plaintiffs)

Messrs. Shearn, Delamore & Co.,
Advocates & Solicitors,
The Eastern Bank Building,
2, Benten,
Kuala Lumpur.
(Solicitors for the Second Defendant)

In the High Court of the Federation of Malaysia at Penang

No. 3

Amended Statement of Defence and Counter-Claim of First Defendants

28th February 1968 (continued)

30

### No. 4

### DEFENCE OF SECOND DEFENDANTS

No. 4

Defence of Second Defendants

30th August 1963

- 1. The Second Defendants admit paragraphs 1, 2, 3, 4, 6, 7, 8 and 9 of the Further Amended Statement of Claim. The Second Defendants will refer at the trial to the Indenture No. 4276 referred to in Paragraph 4 of the Further Amended Statement of Claim for the full terms and effect thereof.
- 2. The Second Defendants in reply to Paragraph 10 of the Further Amended Statement of Claim admit that a strip of dry land above high water mark (hereinafter referred to as "Alluvion") had been formed along the Western Boundary of Lot 275(1) and 275(3) but make no admission as to the manner in which such alluvion was formed and puts the Plaintiffs to proof thereof.

10

20

30

- 3. The Second Defendants in reply to Paragraph 11 of the Further Amended Statement of Claim deny that the Plaintiffs or their predecessors in title had at the material time or at any time the alleged or any right to enter into possession of the land therein referred to or that they have entered into possession except by virtue of Temporary Occupation Licences. It is also denied that the Plaintiffs have been wrongly ousted therefrom by the Defendants.
- 4. The Second Defendants in reply to Paragraph 12 of the Further Amended Statement of Claim deny that the Plaintiffs are the owners of the land therein referred to. The Alluvion is and was at all material times the property of the State of Penang.
- 5. The Second Defendants in reply to Paragraph 13 of the Further Amended Statement of Claim deny that the Plaintiffs or any of them are entitled to free and unrestricted access to the sea as therein alleged.
- 6. The Second Defendants in reply to Paragraph 14 of the Further Amended Statement of Claim admit that on the 12th day of August 1959 they were granted a Lease for 33 years from the 12th day of December 1957 in consideration of a premium of \$7804/- and subject to the payment of an annual rent of \$1418/- in respect of 119,287 square feet of Lot 808 but

say that at the time of the signing of the said lease and at all material times thereafter the land in question was vested in the State of Penang. The said lease has been registered in the Land Office on the 17th day of September 1959.

- 7. The Second Defendants deny Paragraph 15 of the Further Amended Statement of Claim.
- 8. The Second Defendants in reply to paragraph 16 of the Further Amended Statement of Claim admit that they went into possession of the land in question but deny that they did so wrongfully. The Second Defendants went into possession and remain in possession by virtue of the lease referred to in paragraph 6 hereof to which they will refer at the trial for the full terms and effect thereof.
- 9. The Second Defendants in reply to Paragraph 17 of the Further Amended Statement of Claim admit that they cut down the coconut trees and erected the building in question but maintain that they were bound so to do by virtue of the lease referred to in paragraph 6 hereof.
- 10. The Second Defendants deny Paragraphs 18 and 19 of the Further Amended Statement of Claim and also deny that any of the Plaintiffs are entitled to any of the relief asked for in Paragraph 20 of the Further Amended Statement of Claim.
- 11. The Second Defendants maintain:-
  - (a) That the land as originally granted by the Indenture dated the 10th day of November 1852 (No. 4276) was of a specified area estimated to contain 94 square acres, 3 square roods and 11 square poles.
  - (b) That the Western Boundary of the said land as set out in the Indenture dated the 10th day of November 1852 was fixed and determined not moveable.
  - (c) That the Western Boundaries of Lots 275(1) and 275(3) is in law not the sea beach.
  - (d) That the ownership of Lots 275(1) and 275(3) does not give the Plaintiffs any right over the Alluvion.

In the High Court of the Federation of Malaysia at Penang

No. 4

Defence of Second Defendants

30th August 1963 (continued)

40

10

20

No. 4

Defence of Second Defendants

30th August 1963 (continued)

- (e) That the Alluvion is and was at all material times the property of the State.
- (f) That the Plaintiffs having of their own accord applied for Temporary Occupation Licences over the Alluvion are estopped from denying the title of the State of Penang.
- (g) That the lease referred to in Paragraph 6 hereof was lawfully granted and is valid.
- (h) That the Plaintiffs are not entitled to any rights whatsoever over the Alluvion by reason of their ownership of Lots 275(1) and 275(3).
- 12. Save as herein admitted each and every one of the allegations contained in the Further Amended Statement of Claim is denied as though set out herein individually and traversed seriatim.

Dated this 30th day of August 1963.

Sd. Shearn, Delamore & Co.

SOLICITORS FOR THE SECOND DEFENDANTS. 20

No. 5

Amended Reply to Amended Statement of Defence of First Defendants' Defence and Defence to Counterclaim of First Defendants

16th July 1968 No. 5

AMENDED REPLY TO AMENDED STATEMENT OF DEFENCE OF FIRST DEFENDANTS' DEFENCE AND DEFENCE TO COUNTERGRAIM OF FIRST DEFENDANTS

AMENDED REPLY TO THE AMENDED STATEMENT OF DEFENCE OF THE FIRST DEFENDANTS AND DEFENCE TO COUNTERCLAIM OF THE FIRST DEFENDANTS

#### REPLY

- 1. The Plaintiffs join issue with the first Defendants on their defence save insofar as the same consists of admissions.
- 2. In reply to paragraph ll(e) of the Amended Statement of Defence of the first Defendants the second, third and fourth Plaintiffs deny that they

30

applied for temporary occupation licences over the Alluvion. The Plaintiffs will maintain

(i) that in 1954 and 1955 the first Defendants purported to grant temporary occupation licences for the occupation of the said Alluvion referred to in paragraph 10 of the Further Amended Statement of Claim. The Plaintiffs accepted the said temporary occupation licences because they were under a misapprehension as to their rights induced by representations made to the first Plaintiff by one Teoh Seng Hoo a clerk in the Land Office at Butterworth being a servant or agent of the first Defendants.

### Particulars of the said representations

The said Teoh Seng Hoo came to the first Plaintiff's house in 1954 to inform her that if temporary occupation licences were not taken out the coconut trees planted by the Plaintiffs and their predecessors would be cut down and the temporary licences would be granted to another person other than the Plaintiffs, but if temporary occupation licences were taken out then the Plaintiffs could later be granted alienation.

(i) that at some date unknown to the first Plaintiff the first Defendants purported to grant a temporary occupation licence for the occupation of a stated but undefined area of the said alluvion referred to in paragraph 10 of the Further Amended Statement of Claim. The first Plaintiff, but not the second third and fourth Plaintiffs who did not know of any such purported grant, accepted the said temporary occupation licence being under a misapprehension as to her right induced by representation made to the first Plaintiff by one Tech Seng Hoo a clerk in the Land Office at Butterworth being a servant or agent of the first Defendants.

### Particulars of the said representation

The said Tech Seng Hoo came to the first

In the High Court of the Federation of Malaysia at Penang

No. 5

Amended Reply to Amended Statement of Defence of First Defendants' Defence to Counterclaim of First Defendants

16th July 1968 (continued)

40

30

10

No. 5

Amended Reply to Amended Statement of Defence of First Defendants' Defence to Counterclaim of First Defendants

16th July 1968 (continued) Plaintiff's house at some date unknown to the first Plaintiff but prior to the purported grant of the said temporary occupation licence to inform her that if temporary occupation licences were not taken out the coconut trees planted by the Plaintiffs and their predecessors would be cut down and the temporary licences would be granted to another person other than the Plaintiffs, but if temporary 10 occupation licences were taken out then the Plaintiffs could later be granted alienation.

- (ii) that in the premises the Plaintiffs did not apply for the said temporary occupation licences of their own accord.
- (iii) that the said temporary occupation licences were and are null and void because the said Alluvion was not at the time and never has been state land.
- (iv) the said temporary occupation licences were void for uncertainty in that they did not refer to any particular area of land.
- (v)(iv) that in the premises the Plaintiffs are not estopped from denying the first Defendants' title to the said Alluvion for the reasons alleged in paragraphs ll(e) of the Amended Statement of Defence of the first Defendants or at all.

### DEFENCE TO COUNTER-CLAIM

3. The first Plaintiff admits that in the year 1956 she caused to be erected a fence on the land comprised in Lot 808 and that the said fence extended a distance of approximately 141 feet on the said Lot. The first Plaintiff denies that she committed trespass and maintains that by reason of the matters already set out in the Further Amended Statement of Claim herein she was entitled to erect the said fence. She will maintain that she is under no legal obligation to remove the same.

4. Save as otherwise admitted each and every

30

20

allegation in the Counterclaim is denied and the Plaintiffs will further maintain that the Counterclaim as pleaded discloses no cause of action.

Dated and Delivered this 16th day of March, 1968.

Sd. Lim, Lim & Oon.

Solicitors for the Plaintiffs.

No. 6

### AMENDED REPLY TO DEFENCE OF SECOND DEFENDANTS

## AMENDED PEPLY TO THE DEFENCE OF THE SECOND DEFENDANT

1. The Plaintiffs join issue with the Second Defendant on paragraphs 3 to 11 inclusive of its defence save insofar as the same consist of admissions.

10

20

- 2. In reply to paragraph ll(f) of the Second Defendant's defence the Second, Third and Fourth Plaintiffs deny that they applied for Temporary Occupation Licences over the alluvion and the Plaintiffs will maintain:-
  - (i) that in 1954 and 1955 the First Defendant purported to grant Temporary Occupation Licences to them for the occupation of the said alluvion referred to in paragraph 10 of the Further Amended Statement of Claim. The Plaintiffs accepted the said Temporary Occupation Licences because they

In the High Court of the Federation of Malaysia at Penang

No. 5

Amended Reply to Amended Statement of Defence of First Defendants' Defence to Counterclaim of First Defendants

16th July 1968 (continued)

No. 6

Amended Reply to Defence of Second Defendants

16th July 19**6**8

No. 6

Amended Reply to Defence of Second Defendants

16th July 1968 (continued) were under a misapprehension as to their rights induced by representations made to the First Plaintiff by THOH SENG HOO a clerk in the Land Office at Butterworth, Province Wellesley, being a servant or agent of the First Defendant.

10

20

30

40

(i) that at some date unknown to the first plaintiff the first Defendants purported to grant a temporary occupation licence for the occupation of a stated but undefined area of the said alluvion referred to in paragraph 10 of the Further Amended Statement of Claim. The first Plaintiff, but not the second third and fourth Plaintiffs who did not know of any such purported grant, accepted the said temporary occupation licence being under a misapprehension as to her right induced by representations made to the first Plaintiff by one Teoh Seng Hoo a clerk in the Land Office at Butterworth being a servant or agent of the first Defendants.

### Particulars of the said Representations

Particulars of the said representation

The said Teoh Seng Hoo came to the First Plaintiff's house in 1954. The said Teoh Seng Hoo came to the first Plaintiff's house at some date unknown to the first Plaintiff but prior to the purported grant of the said temporary occupation licence to inform her that if Temporary Occupation Licences were not taken out the coconut trees planted by the Plaintiffs and their predecessors would be cut down and the Temporary Occupation Licences would be granted to another person other than the Plaintiffs, but if Temporary Occupation Licences were taken out then the Plaintiffs could later be granted alienation.

- (ii) that in the premises they did not apply for the said Temporary Occupation Licences of their own accord;
- (iii) that the said Temporary Occupation

Licences were and are null and void because the said alluvion was not at the time and never has been State Land;

(iv) the said temporary occupation licences were void for uncertainty in that they did not refer to any particular area of land;

In the High Court of the Federation of Malaysia at Penang

No. 6

(v)(iv) that in the premises they are not estopped from denying the First Defendant's title to the said alluvion for the reasons alleged in paragraph ll(f) of the defence or at all.

Amended Reply to Defence of Second Defendants

16th July 1968 (continued)

Delivered this 6th day of March 1967.

Sd. Lim. Lim & Oon

Solicitors for the Plaintiffs.

No. 7

No. 7

### NOTES OF EVIDENCE

Notes of Evidence

In Open Court Before Gill J. 8th July, 1968.

20

30

10

Enche Graham Hill with Enche Ho for the plaintiffs Enche Ajaib Singh for the first defendant Enche L. Kandan for the second defendant.

Graham Hill: Suit to determine ownership of land approximately 4 acres in area which the plaintiffs maintain has been created by the sea withdrawing over a period of time leaving the land high and dry. Lot numbers of the land have changed from time to time. The lots material for the purposes of this case are Lots 275(1) and 275(3) which belong to the plaintiffs.

Plaintiffs' Counsel's Opening

The first defendant says that this is State land and never belonged to the plaintiffs and that a portion of it has been leased to the second defendants. The portion leased is not comprised in

No. 7

Notes of Evidence

Plaintiffs' Counsel's Opening (continued) Lot No. 808. The lessee must stand or fall by his landlord's title.

I put in a map which is agreed to by the other parties (put in and marked ABI). Lands shown on the top left corner of ABI. I put in an agreed bundle of title deeds (put in and marked AB2), an agreed bundle of survey maps (put in and marked AB3) and an agreed bundle of correspondence and miscellaneous documents (put in and marked AB4).

Refer to pleadings. Statement of claim. Plaintiffs' title set out in paragraphs 1 to 9, which are admitted by the Statements of defence of the two defendants. Paragraph 10 of the Statement of claim. Plaintiffs claim in paragraph 12 that they are entitled to the land. You can have a title which fluctuates in area. Claim in the alternative under paragraph 13. Claim under paragraph 20 of the Statement of claim.

10

20

30

40

I will hand up to Court a copy of my arguments on the case. Original ground at page 7 of AB2. Was the beach the fixed boundary? Intermediate titles are set out in AB2. Evidence of accretion is contained in the bundle marked AB3. First evidence of accretion in the survey maps produced in Title descends through various conveyances. Sub-division in 1935 shown at page. Subdivided areas passed under various conveyances. Page 64 as to Lot 275(3). No express reference to a plan in later conveyances. Plaintiffs' case that whatever was subject of the Grant in 1852 at page 7 of AB2 has passed intact and unaltered to the Plaintiffs. The question is, what did the original grantee get? Question of construing the original That is the crux of the case. grant.

Alluvion was always occupied with the original land by the owners of the two lots. That means that the accretion passed to each successive owner. Refer Doe d.Norton v. Webster (1840) 113 E.R. 879, 882; Watcham v. A.G. of the East Africa Protectorate (1919) A.C.533, 537. Evidence as to what passed under the original grant.

Defences disclosed. Main defence that it was a grant of a specific area. Defence that the western boundary was fixed and determined in the original grant and not removable. Estoppel by

reason of an alleged application for temporary occupation licence over the alluvion.

Law on the subject. Braddell on Straits
Settlements Law Vol.I page 100; Stroud's Dictionary
(3rd edition) Vol.2 page 1138; Scratton v. Brown
(1825) 107 E.R. 1140, 1144; A.G. v. Chambers 43
E.R. 486; Parker v. Lord Advocate (1904) A.C. 364,
368; Scratton v. Brown (1825) 107 E.R. 1140, 1145,
1146, 1147. First defendant in no special position.
Refer to Norton on Deeds (2nd edition) page 294;
Halsbury Laws of England (3rd edition) Vol. 39
page 561 paragraph 780; Hull v. Selby Railway
(1839) 151 E.R. 139, 141; R. v. Yarborough 4 E.R.
1087, 1090, 1091, 1092 and 1093.

10

20

30

40

General principles relating to land abutting on the foreshore. Halsbury (3rd edition) Vol.3 page 363, para 691; Halsbury (3rd edition) Vol.39, page 560-1, paras 777-82, Lopez v. Muddun Thakoor (1870) 20 E.R. 625, 627; R. v. Yarborough 4 E.R. 1087; Hull v. Selby Railway 151 E.R. 139; Brighton & Hove General Gas Co. v. Hove Bungalows Ltd. (1924) 1 Ch. 372, 381, 391; Gifford v. Lord Yarborough 130 E.R. 1023 and 6 E.R. 491, 492.

No evidence that the land in dispute is land formed as a result of perceptible accretion. Refer to A.G. v. Reeve (1885) 1 T.L.R. 675; A.G. v. Chambers, A.G. v. Rees (1859) 45 E.R. 22, 27.

Whether general principles are displaced in the present case by the use of term "sea beach" in Grant No. 4276? Meaning of the term "sea beach". Ordinary dictionary meaning, Shorter Oxford Dictionary. Refer to Cameron v. Gunn & Ainslie 1848 20 Sc. Jur. referred to in 44 Empire Digest 66; Mellor v. Treat (1919) 121 L.T. 657, 658. Coast line meaning high water mark.

Case on which defendants right rely - Musselburgh Magistrates v. Musselburgh Real Estate Co. (1905)
A.C. 491 which merely decided that "sea" and "sea beach" in terms of boundaries were two different things. Stroud's Dictionary (3rd edition) Vol.4 page 2678.

If there is any discrepancy between the words of the deed and the plan annexed, the plan will be rejected as "falsa demonstratio". Refer to Mellor v. Walmsley (1904) 2 Ch. 525, 533.

Adjourned until 2.30 p.m. Sd. S.S. Gill.

In the High Court of the Federation of Malaysia at Penang

No. 7

Notes of Evidence

Plaintiffs' Counsel's Opening (continued)

No. 7

Notes of Evidence

Plaintiffs'
Counsel's
Opening
(continued)

Resumed at 2.45 p.m.

### Hill (continuing):

Principles in English cases where land has been specifically measured and abuts on the foreshore have been applied by the Privy Council in appeals from other countries. Refer to A.G. of Southern Nigeria v. John Holt & Co. (1915) A.C. 599, 610, 611: Secretary of State for India in Council v. Foucer & Co. (1934) T.L.R. 241 (P.C.), 1933 61 L.R. Ind.Att. 18 P.C. L.T.R. 242. Nothing in this case to exclude 10 the doctrine of accretion.

Plaintiffs' possession relevant. We can show possession of some of the land for 30 years, something on which accretion can enure. Refer to Megarry & Wade on the Law of Real Property (2nd edition) pages 954 & 960; Asher v. Whitlock (1865) L.R. 1 Q.B. 1, 5; Perry v. Clissold (1907) A.C. 73, 79; Nicholls v. Ely Beet Sugar Factory (1931) 2 Ch. 84. Once possession established onus of proving title shifts to defendant; Davidson & others v. Gent (1857) 156 E.R. 1400, 1403.

Estoppel by reason of the issue of T.O.L. The position of a licensee the same as that of a tenant: Refer to Tadman v. Henman (1893) 2 Q.B. 168, 171; Doe d. Knight v. Smythe (1815) 105 E.R. 862; Doe d. Johnson v. Baytup (1835) 111 E.R. 384. Plaintiffs did not enter into possession by virtue of the T.O.L. because they were already there.

In any event estoppel enures only during the tenancy (and a fortiori the licence) by which it is created. Refer to Woodfall on Landlord & Tenant (26th edition) Vol. 1 page 16; James v. Landon 78 E.R. 302.

Circumstances under which the T.O.Ls were issued clearly negatives any acquiescence by the plaintiffs.

Refer to AB4, pages 1 and 2 and correspondence between parties on the following pages. Lease to the C.E.B. at pages 75, 76 of AB2.

I now call evidence.

20

P.W.1 Beng Hong Oon alias Lim Beng Hong a/s in English:

My address is 283, Bagan Jermal, Butterworth, Province Wellesley. I am the wife of the second plaintiff. I am an admitted Advocate & Solicitor of this Court and I practised as such as a partner with the firm of Lim, Lim & Oon until 1963 and now as an associate.

I am the first plaintiff named in these proceedings. The second plaintiff is my husband. The third and fourth plaintiffs are my sons. The fourth plaintiff is at the moment in England. I have the authority of the other plaintiffs to give evidence in this case in so far as it affects them.

10

20

30

40

I first came to live in my present house in April, 1938. My house stands on Lot 271(1), which is not the subject matter of this suit. It is near the lots which are the subject matter of dispute.

In June 1940 my family purchased ‡ share in Lot 275(1). I see page 49 of AB2. It is a conveyance from Goh Cheng Chuan to Tan Geok Kim who was the niece of my husband and was living with us. She held the land on a verbal trust for my husband. In August, 1940 Ng Khoen Kioen purchased ‡ share in the same lot from Goh Cheng Seng. He was my husband's nephew. He held the land on a verbal trust for my two sons who were then infants. They are now the 3rd and 4th plaintiffs. The conveyance appears at page 53 of AB2.

I see conveyance at page 57 of AB2 whereby Goh Cheng Ee transferred to Ng Khoen Kioen another 4 share in the same lot. The land was held on a verbal trust for the 3rd and 4th plaintiffs.

Under the conveyance at page 61 of AB2 I became the owner of the remaining #2 share in the same lot.

My husband's niece transferred her 4 share to my husband by the conveyance at page 68 of AB2. In June 1955 Ng Khoen Kioen transferred the two quarter shares in the same lot to the 3rd and 4th plaintiffs.

That completes the devolution of Lot 275(1) in equal shares to all four of us plaintiffs.

In the High Court of the Federation of Malaysia at Penang

No. 7

Notes of Evidence

Plaintiffs' Evidence

Beng Hong Oon

Examination

No. 7

Notes of Evidence

Plaintiffs' Evidence

Beng Hong Oon

Examination (continued)

On 26th June 1947 I became owner of Lot 275(3) by virtue of conveyance by Chew Kok Kim and Kiar Eng Goay to me. This conveyance appears at page 64 of AB2.

We are thus the owners of the lands which are the subject matter of this matter.

The title deeds were delivered to me by the vendors. The old title deeds were looted during the Japanese occupation. I did not ever recover the original title deeds. I officially requisitioned the searches of the title deeds. As a result of those searches I obtained certified copies of the title deeds, and they are set out in the agreed bundle AB2.

10

20

30

40

The land comprised in Lot 271(1) on which I lived ran down to the sea. It was fenced by the The fence surrounded the coconuts previous owner. and was several yards from the trees and nearer the There was in relation to Lot 271(1) land corresponding to the alluvion of Lots 275(1) and 275(3). The fence on Lot 271(1) enclosed part of the alluvion in relation to that lot. I occupied the whole of the area that was fenced. occupy a larger area. I was not allowed to live there during the occupation period. I returned to the house in November 1945 and I found that all the fences had been torn up by the Japanese. a few cement posts and gate posts were left. and pigs used to come into the house beause there was no fence. So I obtained permission from the Commanding officer of the Royal Sussex Regiment to use Japanese prisoners and I had a fence put up along the lines of the old fence. By that time the alluvion had increased. The land beyond the old fence had increased. During the Emergency I pushed the fence right up to the edge of the sea. The fence is still there.

There was no fencing on the seaward side of Lots 275(1) and 275(3) when I purchased them, but there were houses built on the alluvion. Two of the houses were occupied by the former owners. One house was on the land itself and two on the alluvion. There were also other houses on the alluvion. The previous owners received ground rents on those houses on the alluvion which were occupied by other people, mainly fishermen. Those on the land itself were pig rearers or poultry farmers.

My agents were introduced to the people, other than the owners, living on the lands when I purchased them. I in fact collected rents from them until 1941, until the Japanese came. My motor car driver used to collect the rents. He is dead now. I did not collect rent from the previous owners. The houses were all attap houses. There were more houses on the alluvion than on the land itself. There was no physical mark on the land to indicate where the lot ended and the alluvion began. There were some coconut trees on the lot itself. were more than 70 years old, some of them not bearing. There were coconut trees on the alluvion. There were about 200 of them. They were planted. As one got nearer the sea They were full-bearing. These trees have since the trees were younger. been cut down by the Central Electricity Board.

10

20

30

40

It was a restricted area during the Japanese occupation. People were not allowed to walk along the road because it was quite close to the aerodrome. The houses were demolished.

I planted one or two rows of coconut trees after I bought the lots. They were nearer to the sea. I think I planted the coconuts after the war.

There was no fencing on the west side of Lots 275(1) and 275(3) when I bought them. I put up the fencing during the Emergency, in or about the year 1952, both on lots 275(1) and 275(3). I enclosed the area right down to the sea. This fencing was damaged by people from time to time. I repaired it. I did not allow any squatters on lot 275(1) or the alluvion. But there were squatters on lot 275(3) with the previous owners' permission. I did not permit any new tenants on lot 275(3).

The alluvion on lot 271(1) on which I lived had increased between 1938 and 1962 by at least 50 feet. When I went back there after the Japanese occupation I found that the sea had gone further back. The alluvion increased gradually and imperceptibly. There is about 15 feet of alluvion beyond the fence today. There was a bigger increase of alluvion on lots 275(1) and 275(3). The process was similar to that on lot 271(1).

Adjourned until 9.30 a.m. tomorrow.

Sd. S.S. Gill.

In the High Court of the Federation of Malaysia at Penang

No. 7

Notes of Evidence

Plaintiffs Evidence

Beng Hong Oon

Examination (continued)

No. 7

Notes of Evidence

Plaintiffs' Evidence

Ayub bin Saub

Examination

Hearing continued. Counsel as before.

Enche Hill wishes to call the surveyor at this stage.

Counsel for other parties have no objection.

## P.W.2 Ayub bin Saub a/s in English:

I practise as a surveyor at Room No. 106, First Floor, Malayan Banking Building, 9 Union Street, Penang. I am a licensed surveyor.

I was employed in the Government Survey Department from 1941 to 1960. I held posts in various parts of the country but mainly in Penang. Since 1960 I have been in private practice as surveyor.

A "natural feature boundary" is a term known to surveyors. Generally, a natural feature bound-If I was ary is a long river, stream or the sea. asked to survey a piece of land bounded on one side by the sea beach I would consider the boundary along the sea beach to be the high water mark. calculate the position of that line from tide tables, 7 feet above sea level. It is the mean between the spring and neap tides. I would start off from a known beach mark and mark out along the beach the points where you have the height of 7 feet above sea level. Those points when joined would constitute the boundary mark. If the beach is level the boundary would be a straight line.

If I was told that there were no tide tables, I would fix the boundary by looking at the debris brought in by the tide. That would be the line where the debris would be deposited as the water recedes. This would mean the actual physical observation of the sea beach.

There is a term known to the surveyors as "right line boundary". The right line boundaries are boundaries as marked on the ground as close as possible to the natural feature boundary. I would mark it by boundary stones. A right line boundary is used only next to a natural feature boundary. If on a survey plan there is a right line boundary, the boundary stones would be shown.

I am aware of the existence of an early survey

20

10

30

I am familiar of Penang done by a Mr. Moniot. with a book written by Mr. Walker Taylor entitled "Preparation and Use of Maps required under the Boundary and Survey Map Ordinance" published in 1952 by the Survey Department of what was then the The book mentions at page 7 Federation of Malaya. about the occupational boundaries having been probably defined by Mr. Moniot by circumferentor or A plane table survey is one of the plane table. methods of picking up details for the purpose of You have a flat surface which you put You orientate it to the north. on a tripod. then pick out a particular feature on the ground by means of sight rule and chains. In this way you physically measure the distance. I could do a plane table survey on a line of rubbish on the beach if it was visible.

I see the plan at page 9 of AB2. This plan shows a natural feature boundary. It is after a proper survey called a revision survey has been carried out that one would get on some other plan a right line boundary. I do not see any control points or physical markers on the plan at page 9 of AB2. The line shown on this plan is the mean high water mark on the date when the survey was done.

XXd: Ajaib Singh:

10

20

30

40

There is an indication on the plan at page 9 of AB2 that it is a natural feature boundary by the reason of the words "sea beach" written on the plan. That is not a right line boundary. A right line boundary comes only after a revision survey.

The plan at page 1 of AB3 is not identical with the plan at page 9 of AB2. But the natural feature boundary line shown at page 1 of AB3 is the same as the natural feature boundary line shown at page 9 of AB2. The natural feature boundary line at page 1 of AB3 is also the mean high water mark.

I see page 2 of AB3. Lot 275 is shown there. The western boundary shown on this plan is the natural feature boundary. Point "l" shown on the boundary, I presume, is some sort of control point for plane table survey.

A right line boundary is a boundary marked on

In the High Court of the Federation of Malaysia at Penang

No. 7

Notes of evidence

Plaintiffs' Evidence

Ayub bin Saub

Examination (continued)

Crossexamination on behalf of First Defendants

No. 7

Notes of Evidence

Plaintiffs' Evidence

Ayub bin Saub

Crossexamination on behalf of First Defendants (continued) the ground as close as possible to the natural feature boundary by a proper theodolite survey. A line away from a natural feature boundary is seldom called a right line boundary. It is possible to have a right line boundary along a natural feature boundary in a straight line. If the boundary is along a winding river then there may be many straight line boundaries.

10

20

30

40

The plan at page 2 of AB3 is not a revision The plan at page 3 of AB3 is not a survey plan. revision survey plan. This is still a plane table I would describe the western boundary survey plan. of Lot 275 on this plan as a natural feature boundary. The northern boundary of Lot 275 on this plan is a straight line separating it from another There is a road on the eastern boundary of lot. lot 275. The eastern boundary of lot 275 follows the western edge of the roadside drain. southern boundary is a straight line separating lot 275 from another lot. There is a double line on the western side of Lot 275. The one nearer to the sea is not the boundary line. It is a control line joining Pints H and I. In all types of surveys we must have control points in order to limit the errors of our surveys. The control points can be planted anywhere. They do not signify boundary They may be on the boundary or may not be on the boundary. Normally they are not. the sea as natural feature boundary the control points are planted at salient points. various forms of control marks. They may be marks planted in the ground with beacons erected above. I would agree that there was land between the control point line and the western boundary of lot 275.

I see plan at page 4 of AB3. This is also a plane table plan showing lot 275 at the bottom. I cannot say what the double line which almost half way up the lot becomes a single line is. But lot 275 is marked at 275 which indicates subdivision. The subdivision may have been done at the request of the owner or on acquisition. Looking at the plan I would say that the method of plane table survey was adopted for the purposes of subdivision.

I see page 5 of AB3. I do not know what this plan is.

I see page 6 of AB3. This is a proper theodolite survey plan and not a plane table survey

It is a proper resurvey plan, but I cannot say under what law it was made. I am aware of the Boundaries and Survey Maps Ordinance, 1884 in Volume 3 of the Laws of the Straits Settlements, For a revision survey the request does not It is done by the Government come from the owner. of its own initiative. The owners are informed about it as required by law and given an opportunity to object. The revision survey plans are not open to the public for inspection, but any member of the public can obtain a copy on payment. The owners are given notices by the Collector of Land Revenue to attend for purposes of inspection and objection.

10

20

30

40

Lot 275 is shown on the plan at page 6 of The western boundary of Lot 275 shown in AB3. There is a this plan is a right line boundary. strip of land between that boundary and the sea. According to scale the width of this strip of land varies from about 60 feet to about 100 feet. theodolite survey is accepted as the final accurate survey for the purpose of issuing a title to the owners of the lots. No account is taken in this plan of the high water mark. Neap tide is the high tide and spring tide is low tide. A mean is taken of the two tides to determine the high water It is done nowadays by looking at tide tables supplied by the Government. The area of lot 275 in this plan does not include the area from the boundary to the high water mark.

I see plan at page 7 of AB3. It is a plan of lot 275 as subdivided. This is the plan referred to in the plan at page 6. I agree that this is a proper accurate and final plan of the subdivision of lot 275 prepared by the Survey Department. date of this plan is 12th March, 1935. The plan at page 6 of AB3 is dated 30th December, 1924. the survey plan of 1935 there is a bigger stretch of land between the boundary of lot 275 and the high water mark. There is a number shown on this strip of land - number 808. The width of this strip is more or less constant and is approximately 120 feet.

I see plan at page 77 of AB2. This is a photostat copy of a plan showing Lot 808 adjoining Lot 275. The width of the northern boundary of Lot 808 is shown as 196 feet in this plan and the southern boundary 185 feet. This plan shows a

In the High Court of the Federation of Malaysia at Penang

No.7

Notes of Evidence

Plaintiffs' Evidence

Ayub bin Saub

Crossexamination on behalf of First Defendants (continued)

strip of land between the western boundary of Lot 808 and the high water mark, about one chain in width. It is constant throughout the whole length of the boundary.

No.7

MO. 7

Notes of Evidence

Plaintiffs' Evidence

Ayub bin Saub

Crossexamination on behalf of First Defendants (continued)

Crossexamination on behalf of Second Defendants Xxd: Kandan:

Walter Taylor was the Chief Surveyor of Penang for some years. His book is the only book I know of which speaks of the early surveys of Penang.

I see page 7 of AB3. The western boundary of the former lot 275 on this plan is a most accurate boundary because it was fixed under a modern survey. The seaward boundary of the strip of land beyond the western boundary of lot 275 is not a right line boundary. It is an indication of the sea line. I call it the sea line because the word "sea" appears on the plan. But for the word "sea" I would not know whether it is a sea line or any other boundary line. Similarly in the other plans in AB3 but for the word "sea" I would not know whether they were the natural feature boundaries or right line boundaries. That applies to the plan at page 9 of AB2.

I cannot express any opinion on the statement in Taylor's Book at page 7 that Moniot's 1851-1854 survey was of occupational boundaries and that the complete set of plans is still intact.

I do not know what circumferentor survey means. It is my opinion that Moniot might have used planetable survey.

I do not know what an obelisk is.

Reexamination ReXd:

If I am given the details of the four sides of a piece of land comprised in a Grant I cannot ignore one of them for the purpose of my survey. If one of the boundaries of a plot occupied by somebody is the sea I would regard the sea as the natural feature boundary and would take it into account.

I see page 2 of AB4 where there is mention of Mukim XIV. That is the mukim in which lot 275 is situate. The notice mentions the sea as the

10

20

boundary on the West. I do not know much about the sort of notice mentioned here. The plans would show the sea line when an owner went to inspect it, and not the high water mark. There would be no land between the sea and the owner's land.

Control points can be planted anywhere. They may be points anywhere with a beacon on top. The beacon would be an erection with a diamond shaped signal which could be seen from a distance. The control point could be on land covered with water.

10

20

30

40

The plans referred to in the notification at pages 1 and 2 of AB4 would be plans of the type shown at page 3 of AB3. The western boundary of lot 275 on page 3 of AB3 is the inner line. If after reading the notification I went to see the plan I would expect to find the western boundary as indicating the sea. That could fix the control points in the sea or on the foreshore.

The plan at page 4 of AB3 shows lot  $275^{I}$ , which indicates that the old lot 275 had been subdivided. Looking at the plan I cannot say where the rest of lot 275 is. There is nothing else on the plan to indicate subdivision.

The plan at page 5 of AB3 is a theodolite survey plan. The purpose of the plan is indicated by what the Government has written on it.

Court adjourned and resumed after 10 minutes.

## P.W.1 Beng Hong Oon (on former oath)

Since I and my family have owned lots 275(1) and 275(3) we have received no notifications from the Government about subdivision or alteration of In particular I received nothing in connection with the creation of lot 808. only when I found that the coconut trees had been cut down that I made inquiries. I do not know who cut down the coconut trees. About 200 coconut trees were cut down. They were all on the seaside. They were the trees on what is now known as lot 808 that were cut down. The best of the trees were then valued at about \$18 per down. I think the Central Electricity Board paid about that much to have the trees cut down.

In the High Court of the Federation of Malaysia at Penang

No.7

Notes of Evidence

Plaintiffs' Evidence

Ayub bin Saub

Reexamination (continued)

Beng Hong Oon

Examination (continued)

No.7

Notes of Evidence

Plaintiffs' Evidence

Beng Hong Oon

Examination (continued)

I do not think I have in my possession any actual temporary occupation licence. I have looked for it but I have been unable to find it. I think my firm have asked for a copy. I produce a letter received from the Collector of Land Revenue. Butterworth (put in and marked P5).

There was a temporary occupation licence issued to me. As far as I can recollect temporary occupation licences were issued to me in 1954 and I did not apply for them without any approach from the Department. One Tech Seng Hoo was a clerk in the Land Office, Butterworth. wife was a friend of mine. They came to visit me one evening. Mrs. Tech came to consult my husband. Mr. Teoh and I walked to the garden. He saw the extension of the fencing which I had He said that I had to get a temporary occupation licence from the Government for that I asked what for. He said that if I did area. not, someone else might apply and I would have someone squatting in front of me and my coconut trees might be cut down. I asked what was the area. He told me to make an estimate. him that I would go to the Land Office for the T.O.L. if I had the time. He said that he would get the T.O.L. ready for me and tell me how much to pay. He also said that if I continued taking out T.O.Ls and looking after the land I could later on ask for a Grant. There was no approach made by any of the other plaintiffs to the Government for a T.O.L. Mr. Teoh and Mrs. Teoh are now My conversation with Mr. Tech took place dead. during the Emergency. I was very busy at the time.

10

20

30

40

I see copy of letter at page 5 of AB4. There is other correspondence in AB4 relating to the dispute as to the Government's right to issue a T.O.L. to me. Before that I was rather busy.

I see copy of letter at page 14 of AB4 whereby I gave notice of action to the Central Electricity Board. Their reply disputing the claim is at page 17 of AB4.

Adjourned until 9.30 a.m. tomorrow.

Sd. S.S. Gill.

10th July, 1968: Hearing continued. Counsel as before.

P.W.1 Beng Hong Oon (on former oath)

## Xxd: Kandan:

10

20

30

40

I am giving evidence on behalf of all the plaintiffs. I am the attorney of the 4th plain-I know The other plaintiffs are here. most of the facts. I am not appearing as the agent of the 2nd and 3rd plaintiffs. What I say in this case need not necessarily represent the views of the 2nd and 3rd plaintiffs. The 2nd and 3rd plaintiffs have authorised me to give evidence on their behalf. I did the legal transactions as regards the purchase of lots 275(1) and 275(3). My husband, the 2nd plaintiff, provided the money for lot 275(1). I provided the money for lot All intermediate dealings with lot 275(1) were done by me, as was the case with lot 275(3). These dealings were done with the authority of my husband and my sons who were then infants and in The 3rd plaintiff was not an infant when the land was transferred to him in 1955. Neither of my sons is an infant now. When my sons became majors I still had authority to deal with the land.

I was called to the Bar here in 1927. I started the legal firm of Lim and Lim with my brother in 1927. The firm became Lim, Lim & Oon in 1950. I have been a practising lawyer for 41 years. I was a nominated member of the Federal Legislative Council from February 1948 to June 1955.

The visit of Mr. Teoh Seng Hoo to me was a Mrs. Tech had come to consult my social one. husband who is a doctor. This was at my house on Lot 271(1), which is not one of the lots in this The house number is 2837, Bagan Jermal, Butterworth. Lot 271(1) is less than a quarter of a mile from lot 275 on the same side of the Between 275 and lot 271 there are intermediate lots. The intermediate lots were occupied. There were houses on them. There were trees and This was before the Japanese occupation. There were intermediate lots with houses, coconut trees and shrubs in 1955 when Mr. Tech visited my house.

In the High Court of the Federation of Malaysia at Penang

No.7

Notes of Evidence

Plaintiffs' Evidence

Beng Hong Oon

Crossexamination on behalf of Second Defendants

No.7

Notes of Evidence

Plaintiffs' Evidence

Beng Hong Oon

Crossexamination on behalf of Second Defendants (continued) There is now no access from lot 271 to lot 275 except by road or by the sea. The position was the same in 1955. The intermediate lots are not fenced and were not fenced in 1955.

When Teoh came to visit we walked to the garden towards the sea. I walked towards the alluvion on Mr. Teoh mentioned to me about taking out a T.O.L. for the alluvion on which there were coco-Pursuant to that suggestion a T.O.L. nut trees. was given to me. Mr. Tech mentioned about T.O.L. By that time I had fenced my for all my lands. adjoining lot 270(1). I said yesterday that I distinctly remember receiving T.O.Ls for 1954 and I knew that T.O.L. means temporary occupa-1955. tion licence of State Land.

As far as I can remember I did not make a written application for a T.O.L. in respect of the lands west of lots 275(1) and 275(3). T.O.Ls in respect of lands west of lots 275(1) and 275(3) were issued in my name B.H. Oon.

I cannot remember whether I made any verbal or written application for a temporary occupation licence to the Collector of Land Revenue, Butterworth. Mr. Teoh said to me that if I continued to take out T.O.Ls and look after the lands I could later ask for a Grant of the Land. I understood Mr. Teoh to mean a Grant from the government. I did not dispute Mr. Teoh's statement because I have had experience of some of my clients applying for Grants for lands in respect of which they had temporary occupation licences.

(Mr. Kandan produces a Register of T.O.Ls for the years 1949 and 1950 which he wishes to show to the witness. Mr. Hill says that he has no objection to questions being asked on this and the Register being put in, but would like the Court to make a note that this Register was not produced before on discovery).

Mr. Ajaib: I wish to have it recorded that attempts were being made all the time to trace the records of the T.O.L. and that Mr. Hill was informed about it as soon as this Register was discovered.

(Shown Register). I see this Register of T.O.Ls (marked D6 for identification) at page 32

10

20

30

of which my name appears as one of the persons to whom a T.O.L. has been issued to lands adjacent to lots 275(1) and 275(3).

Having seen the Register I agree that T.O.Ls were issued to me in 1949 and 1950 in respect of lands west of lots 275(1) and 275(3).

I am not sure of the date when Mr. and Mrs. Teoh called at my house. But I do say that I did not apply for T.O.Ls until Mr. Teoh gave me the suggestion. If Mr. Teoh had come to see me in 1954 it would be correct that I obtained T.O.Ls for 1954 and 1955 (shown Register). I see that this is a T.O.L. register for 1939 (marked D7 for identification) at page 40 of which there is a note that my T.O.Ls were cancelled.

10

20

30

40

I had a T.O.L. in respect of the land west of lot 275(1) until the end of 1955. I also had a T.O.L. in respect of the land west of lot 275(3) until the end of 1955.

(Shown a notice). I did not receive this Notice of Vacation of my T.O.L. No. 23035/55 dated 12th May, 1955 (marked D8 for identification). The signature of the recipient on this notice is that of Phee Joo Teik. I recognise the signature. Phee Joo Teik was a friend of the family. He was not then living on either of the lots.

I agree that the records show that I had T.O.Ls in respect of both lots in 1949 and 1950 and then in 1954 and 1955. I cannot remember whether I had T.O.Ls for a continuous period. I cannot remember whether I had T.O.Ls for the intermediate years.

Apart from what Mr. Teoh said to me, there was no other suggestion made to me that I should take out a T.O.L.

Tan Geok Kin, my husband's niece, is now in England. Ng Khoen Kioen lives somewhere in Penang. I am not calling him to give evidence. I am still the registered proprietor of lot 275(3). I sold lot 275(1) to developers, I think, some time in January 1964. I sold it to three persons who were in partnership. I do not remember their names. The sale was with the authority of the other plaintiffs. There was agreement with the

In the High Court of the Federation of Malaysia at Penang

No.7

Notes of Evidence

Plaintiffs' Evidence

Beng Hong Oon

Crossexamination on behalf of Second Defendants (continued)

No.7

Notes of Evidence

Plaintiffs' Evidence

Beng Hong Oon

Crossexamination on behalf of Second Defendants (continued) purchasers that the alluvion was excepted from the conveyance, and I told them about this civil suit. I am not calling those purchasers as witnesses.

I was driven out from all the lands by the Japanese and I returned to them in November, 1945. I then found a considerable increase to the alluvion. I did not measure the alluvion, nor did anybody else to my knowledge. The State did it without my knowledge.

There were no brick buildings on any part of lot 275(1) or lot 275(3) or the alluvion. I had coconut trees planted on the alluvion by my gardener, who was one of the former owners, from 1946 or 1947 onwards. This gardener was Goh Cheng Chuan. On the whole of lot 275 there was one plank house which was the family house of the former owners. The other houses were all attap huts.

I first questioned the State's title to the alluvion in my letter of 28th June, 1955 (page 3 of 20 AB4). Tech Seng Hoo died on 30.11.1960 and his wife died on 1.9.1954. His wife was ill when she came to see my husband.

10

30

40

I first thought of my right to the alluvion in 1955.

I see paragraph 6 of the second defendant's statement of defence. I accept the contents of that paragraph except that I deny that the land in question was ever vested in the State of Penang.

At no time did I surrender any of my T.O.Ls (shown a T.O.L.). This is the type of T.O.L. which was issued to me (marked D9 for identification).

<u>Xxd</u>: Ajaib Singh:

Crossexamination on behalf of First Defendants

I see Indenture at page 49 of AB2. This was the first of the conveyences to my family of the lands in question. I agree that it was a conveyance of a particular piece of land which was described in a particular way as lot 275 and estimated to contain a specified area. All subsequent conveyances to my family are described in

the same way. I agree that the plan at page 7 of AB3 shows the exact locations of lots 275(1) and 275(3). At the time of the first conveyance I did not have a look at any survey plan of the area then in existence. I had a look at the land at the time of the conveyance. It was close to the lot on which I lived. My husband through me provided the money for the purchase.

I had previously dealt with T.O.Ls for my clients in respect of Government Reservation lands but never for alluvion.

10

20

30

I do not remember from how many people on the land I collected ground rent. Ground rent was purely nominal, a sum of 50 cents.

In the High Court of the Federation of Malaysia at Penang

No.7

Notes of Evidence

Plaintiffs' Evidence

Beng Hong Oon

Crossexamination on behalf of First Defendants (continued)

ReXd: When I dealt with the purchase of the lots on behalf of my family I as a lawyer investigated the title of the vendors in the usual way. I see page 51 of AB2. My signature appears there as having attested the conveyance. I had investigated the title before the conveyance was made. As part of the investigation of title I did not see the 1852 Indenture. I went back to the root of title for 30 years. I inspected the land. It did not occur to me at any time that the land did not extend to the sea.

When Mr. Tech said to me that the alluvion was Government land I had no time to consider whether the Government had any title to it. At that stage I thought it was our land.

I do not know whether D8 or the letter at page 4 of AB4 is true. From 1955 I was disputing the right of the Government to issue T.O.Ls. I did not remove from the land within 30 days from 18th May, 1955.

I have no recollection of ever having made a written or verbal application for T.O.Ls.

Reexamination

At the time when my husband and any of my adult children were present in Penang they would be consulted. When my children were away from Penang I dealt with their affairs on their behalf.

No.7

The visit of Mr. and Mrs. Tech to my house was before any T.O.L. was issued to me.

Notes of Evidence There were no houses on the alluvion of either of the two lots.

Plaintiffs' Evidence Hill: That is the end of the evidence for the plaintiffs. I would not hand up to the court a photostat copy of the report of the Scottish case of Magistrates of Musselburgh v. Musselburgh Real Estate Company Limited.

Beng Hong Oon

I make a formal application for the pleadings as filed to be accepted as the final pleadings. (No objection from Enche Ajaib Singh and Enche Kandan).

Reexamination (continued)

Court: Application granted.

Hill: I apply for amendment of paragraph 2 of the Reply by substituting para 2(1) draft delivered, by adding a new sub-paragraph (iv) and renumbering paragraph (iv) as paragraph (v). (No objection by Enche Ajaib Singh or Enche Kandan).

Court: Amendment allowed.

Case for the plaintiff.

Court adjourned and resumed after 10 minutes.

First Defendants' Evidence Enche Ajaib Singh opens case for 1st defendant and calls evidence.

D.W.l Piara Singh a/s in English:

Piara Singh

I am the Assistant District Officer, Butterworth. I am also the Assistant Collector of Land Revenue. I assumed duties as such in July, 1967. I was in the same District in the same capacity for about 1½ years from 1960 to 1961.

Examination

(Shown D6). This is a Register of Temporary Occupation Licences issued by the Collector of Land

**3**0

10

Revenue, Butterworth for 1949 and 1950 (now formally marked D6). At page 32 there are two entries, in respect of lot 275(1) and lot 275(3), regarding T.O.Ls having been issued to Mrs. B.H. Oon. According to the Register the T.O.Ls were issued for the purpose of collecting fruits and sea frontage.

When we receive an application for a temporary occupation licence in respect of any State land, the land is examined by the Collector of Land Revenue himself or his field officers. The first step is a written application by the applicant. An informal letter suffices. Until 1966 there was no prescribed form of application for a T.O.L. An application for a T.O.L. could be sent through some one.

10

20

30

40

(Shown D9). This is the form of the T.O.L. issued (now formally marked D9). This form was introduced in 1959. Before that this was the form used (put in and marked D10). Prior to 1st January, 1966 the T.O.Ls were issued under the State Land Rules, 1923 issued vide Gazette Notification 2050 of 1923. The form of licence is set out in Schedule II of the Rules. D9 could have been issued earlier than 1959.

(Shown Register). This is a Register of T.O.Ls for the period 1959 to 1961 (now formally marked D7). At page 40 of this Register there is reference to 275(1) against the name Mrs. B.H. Oon and with a remark that the T.O.L. was cancelled.

I have not been able to trace the Registers of T.O.Ls issued during the period 1951 to 1958. I made a search. Search is still going on. The other Registers might have been destroyed by the previous collectors. There are no instructions as to how long the Registers should be kept. Under Financial General Orders counterfoils can be destroyed after 7 years.

T.O.Ls are issued on yearly basis. I cannot remember whether in the Land Office, Butterworth there are any pre-war records of T.O.Ls. Settlement Registers for the pre-war period are intact. Records of Conveyances are also intact. I am not aware of any other records having been lost or destroyed during the occupation period.

Adjourned until 2.30 p.m. Sd. S.S. Gill.

In the High Court of the Federation of Malaysia at Penang

No.7

Notes of Evidence

First Defendant's Evidence

Piara Singh

Examination (continued)

No.7

Notes of Evidence

First Defendants' Evidence

Piara Singh

Examination (continued)

Crossexamination on behalf of Second Defendants Resumed at 2.45 p.m.

D.W.1 Piara Singh (on former oath):

The word "adj." at page 32 of D6 means "adjacent". (Shown page 7 of AB3). There is reference on this plan to "D.O.P.W. 530-34". This refers to a District office file. I have not been able to trace it. That file would contain particulars of the surveys or any enquiries held pertaining to that land.

Xxd: Kandan:

I see page 40 of D7. The word "adj." thereon means "adjacent" with reference to Lot 275(1). There are photostat copies of letters written by the District Office, Butterworth to the State Secretary, Penang seeking the State Secretary's permission to write off arrears of T.O.L. fees for the year 1957 onwards (put in and marked D11). This was an audit requirement to write off arrears of T.O.L. fees. D7 shows that cancellation of the T.O.Ls was done on 7th April, 1960.

10

20

30

The essential prerequisite for the issue of a T.O.L. is a written application by the person wanting a licence. If there is no written request, no action can be taken to issue the T.O.L. applicant must himself or herself sign the I assume that Mrs. Oon must have application. made written requests for the T.O.Ls. looked for the written application from Mrs. Oon, but I have not been able to trace it. It could have been destroyed along with the counterfoils of the T.O.Ls. A written request is not necessary for a renewal of a T.O.L. All that is necessary in such a case is for the holder to pay the annual fee for the following year.

In the absence of the registers for the intermediate years I can only assume that the T.O.Ls were renewed annually by Mrs. Oon until they were cancelled.

I know a person called Phee Joo Teik. I do not know whether he ever worked for Mrs. Oon.

I see P5. I wrote that letter because Mrs. Oon asked for an early reply to her letter. On the day I sent that letter D7 was the only Register I had been able to trace. The other Register (D6) was discovered from the store about 4 or 6 days ago. I brought D6 to Penang on Monday and handed it to Mr. Ajaib Singh.

There is a store in which there are lots of Registers, bound volumes of Gazette Notifications and all sorts of other things. We have been carrying on a search. It is possible that some of the other T.O.L. Registers may be there. It is equally likely that they may not be there.

I am not quite sure whether the form in the schedule to the State Land Rules, 1923 was used when T.O.Ls were issued to Mrs. Oon. DlO is the form used in the former Federated Malay States.

I am aware that it was sometimes used. Either the form in D9 or DlO was used for the T.O.Ls issued to Mrs. Oon. A fresh licence was issued each year.

#### Xxd: Hill:

Search for the documents began on Monday morning last. A search was also made when Mrs. Oon wrote in May, 1968 to ask for copies. So far as I know no searches were made prior to that.

When I wrote D5 I had found D7.

My personal experience of the Land Office, Butterworth is confined to the two periods I have mentioned. Between these two periods I was Assistant District Officer, Bukit Mertajam. I was also Assistant Collector of Land Revenue there. In 1949 and 1950 I was in Perak. I was not in Butterworth then.

D6 covers most of the Mukims in the District

In the High Court of the Federation of Malaysia at Penang

No.7

Notes of Evidence

First Defendants' Evidence

Piara Singh

Crossexamination on behalf of Second Defendents (continued)

Crossexamination on behalf of Plaintiffs

40

10

20

No.7

Notes of Evidence

First Defendants' Evidence

Piara Singh

Crossexamination on behalf of Plaintiffs (continued)

of Butterworth, 15 out of a total of 16. Hundreds of T.O.Ls are issued annually for the whole district.

I see page 32 of D6. D6 is printed for use for three years. I have no idea why D6 was not used for 1951. The Book provides two columns for The Book provides two columns for fees, headed first half year and second half year. Beside each column there is a column for the But there is only one receipt shown on receipt. page 32 for the 1st half year and the second-half In my opinion the first amount shown is the annual amount due and the second amount preceded by the receipt number is the actual amount This Register was not meant to be a T.O.L. Register like D7 which is the proper book. was probably used because of the shortage of stationery immediately after the war.

I see entry relating to lot 275 in D6. I do not know who made the entry in pencil (36,800 feet). The entry against lot 275 speaks of "fruits and see fronts." sea frontage". This could mean that the licence holder could plant fruit trees. The entry against lot 2753 speaks of "upkeep of coconut palms and sea frontage."

If there are trees already on State land and a T.O.L. is issued the licence holder is allowed to retain them and maintain them.

Page 40 of D7 does not indicate that the licences issued to Mr. Oon were continued until In fact no licence fees for 1959 was paid. If a licence is issued for a year and it is not renewed the following year the Land Office would send a reminder after some time. Practice may differ from office to office with regard to reminders. If an entry is brought forward from the previous year or years it would be cancelled at the end of the year if the fees is not paid in spite of the reminder.

Looking at D7 alone I would say that Mrs. Oon's name was brought forward from year to year and that 40 the last valid licence she had was up to the end of Dll shows that the year of arrears for lot 275(1) was 1956 and for lot 275(3) it was 1957. This would seem to indicate that a licence was issued for lot 275(3) for 1956.

10

20

I would say that lot 275(3) should not have been included in D7 after the notice (D8) had been issued.

In the High Court of the Federation of Malaysia at Penang

No. 7

Notes of Evidence

First Defendants' Evidence

Piara Singh

Crossexamination on behalf of Plaintiffs (continued)

Reexamination

## ReXd:

10

20

Mrs. Oon wrote for true copies of Temporary Occupation Licences, if issued, for 1945. She did not ask for extracts from the T.O.L. Registers.

D6 and D7 are Public documents.

When I took over in 1960 I continued to do the work done by the previous Assistant District Officer. I carried on the same practice as in the past.

Looking at D7 alone I would say that Mrs. Oon's name was carried forward from year to year until 1959, but reading D7 together with D11 I would say that T.O.Ls fees were paid only until 1955.

Once a T.O.L. is revoked the licence must be cancelled. We normally allow grace period to vacate the land, and if they fail to do so legal proceedings are commenced to evict them.

A clerk is assigned to keep the T.O.L. Register.

# By Court:

Quite often no action is taken to evict for a long time after the licence is revoked, especially when the land is not immediately required for State purposes.

No.7

Notes of Evidence

First
Defendants'
Evidence

Mohamed bin Khamis

Examination

# D.W.2 Mohamed bin Khamis a/s in English:

I am Chief Surveyor for the State of Penang. I became Chief Surveyor on 1st January, 1966. I have been in the Survey Department since 1934. I am a qualified Land Surveyor. I spent about 3 years in Brisbane, Queensland, Australia after spending 3 years at the Technical School in Kuala Lumpur. I finished the Australian and New Zeland Land Surveyors Course some time in April, 1958, after passing all the examinations.

I see plan at page 9 of AB2. According to records available this plan was prepared some time in 1852. I cannot tell the court whether the western boundary on this plan is a fluctuating boundary or a right line boundary. I cannot say what the thick line on the plan represents. If this plan is traced through the whole period from the time of Kelly's original to the modern period I may be able to say whether it is a fluctuating

boundary or a right line boundary.

I am now looking at Kelly's original survey plan which is copied at pages 2, 3 and 4 of AB3 and which was made in 1891-1893. This plan is superior to the plan shown at page 9 of AB2. Kelly's original survey plan was made in accordance with the Boundaries Ordinance, 1884.

Kelly's plan shows that at the time of survey permanent boundary markers had been emplaced. Looking at lot 275 in this plan it is noticed that boundaries for Lot 275 appear to be right line boundaries throughout, the reason being the firm black straight lines from one boundary marker to another have been shown. From this I take it to mean that lot 275 has right line boundaries throughout. Mr. Kelly took the western boundary as a right line boundary. I therefore am inclined to the view that the western boundary on the plan at page 9 of AB2 is a right line boundary.

The plan at page 9 of AB2 was prepared by Moniot. When the Boundaries Ordinance of 1884 was implemented, Kelly was commissioned for the Survey plan. During the course of his survey he showed all the occupational boundaries of holdings including the holding comprised in lot 275. Kelly did a subdivision of Moniot's survey plan. That

10

20

30

is how lot 275 was created. I produce Kelly's survey map (put in and marked Dl2). The method of survey was more or less similar to the method employed by Moniot, namely, plane-table survey. Kelly's plan was pursuant to the provisions of the Boundaries Ordinance, 1884.

I have the original of the plan at page 1 of AB3. This is Moniot's survey plan. It is not quite the same as the plan at page 9 of AB2. The shape of the boundary at the south west end of the plan at page 9 of AB2 differs from the shape of the boundary at the south west end of the plan at page 1 of AB3. Another striking difference is that there are no dark lines passing through the plan at page 1 of AB3 as on the plan at page 9 of AB2.

10

20

30

40

The plan at page 3 of AB3 shows a part of Kelly's plan. I see lot 275 on this plan. I have the original of this plan. There are no lines on the western boundary of lot 275. The line on the left is shown in blue. From standard practice this blue line indicates traverse or control line and it is not the boundary line. One of the purposes of this line is to get round obstacles. The main purpose is control survey. Sometimes it may not be necessary to have any control lines. We have more than one type of markers to mark Starting with primary triangulacontrol points. tions, we have beacons on prominent land marks and pipes in concrete along the roads or sometimes along a river and sometimes just cutting across The boundary corners may also be the country. If we ever have such a taken as control points. survey we show the lines joining the control points in blue. That is shown in this plan in relation in blue. to 1ot 275. The line on the right is shown in black straight joining two boundary markers quite distinct from control point markers. This black line is the boundary and it is a right line boundary. The distance between the blue line and the black line is 8 to 9 feet.

It is not always that you have traverse or control line when surveying land along the sea. But the plan at page 3 of AB3 shows that traverse or control lines were used for the western boundary. Personally I would place my control markers on firm and stable ground and not in the sea. I would not

In the High Court of the Federation of Malaysia at Penang

No.7

Notes of Evidence

First Defendants' Evidence

Mohamed bin Khamis

Examination (continued)

No. 7

Notes of Evidence

First
Defendants
Evidence

Mohamed bin Khamis

Examination (continued)

place my control markers on sandy beach. Looking at the plan I cannot say how far from the sea the control line was placed. I produce the original of the plan at page 3 of AB3 (put in and marked D13).

I see the plan at page 4 of AB3. the original from which this plan was copied (put This plan shows part of in and marked D14). Kelly's survey plan. Further than that it shows subdivision of Kelly's survey lots including lot Lot 275 becomes lot 275 because the boundaries were no longer identical. It is generally known as subdivision. The plan indicates that the boundary changed because of the widening of the road on the eastern side of the lot. The western boundary remained the same. The red lines on the Western side in red ink were put in later on. do not know by whom or when. The line was put in to indicate the high water mark, the shore line, the beach or anything of that sort.

I see the plan at page 5 of AB3. This is described as plan showing survey for fixating obelisks along sea coast. It had no connection with any particular lots in that area.

I see plan at page 6 of AB3. It was prepared in 1924. This is resurvey of lot 275(1) by modern methods under the Boundaries and Survey Maps Ordinance, 1911. By modern methods I mean theodolite and chain methods. This plan was also made in connection with the road reserve on the eastern boundary. The western boundary remained the same. That is a right line boundary. The words "alteration on this point not yet legalised" had something to do with the implementation of the National Land Code and Gazette Notification No. 50 of 1966.

I see the plan at page 7 of AB3. This plan is the survey made in connection with the subdivision of lot 275<sup>I</sup>. This was made under the same Ordinance by modern methods.

Xxd: Kandan:

Crossexamination on behalf of Second Defendants

I do not know about Moniot's methods of survey for fixing boundaries. Taylor in his book mentions occupational boundaries. I have a complete set of

20

10

30

Moniot's plans in my office. I do not know whether the occupation of any land is taken as the basis for fixing the boundary.

In the High Court of the Federation of Malaysia at Penang

No.7

Notes of Evidence

First
Defendants'
Evidence

Mohamed bin Khamis

Crossexamination on behalf of Second Defendants (continued)

Crossexamination on behalf of Plaintiffs

#### Xxd: Hill:

10

20

30

What is known about the earlier surveys is in Taylor's book. I have gone through the book, but I am not familiar with the contents. The work of the earlier surveyors was not accurate by modern standards.

It is within the competence of a surveyor to plot the mean high water mark along any given sea shore. If the sea shore is (a) straight and (b) level the resulting plot on the plan will be a straight line. It will then be a natural feature boundary. If as a result of this survey you plant markers or stone at each end of sea shore at mean high water level and then do a survey of the area, the line connecting the markers is still a natural feature boundary.

A right line boundary is a boundary of a holding joining one marker to another, and it should remain permanent. The mean high water mark is a natural feature boundary and if you put markers at either end it also becomes a right line boundary. So long as the mean high water mark remains on the line drawn between the markers the two boundaries will coincide. You cannot have a right line boundary and a fluctuating boundary at the same time.

Merely looking at page 9 of AB2 I cannot say whether the western boundary there is a natural feature boundary or a right line boundary. This being a very old survey, the words "sea beach" therein indicate that west of the line is the sea. I have come across the words "sea beach" in old survey plan.

No.7

Notes of Evidence

First Defendants' Evidence

Mohamed bin Khamis

Crossexamination on behalf of Plaintiffs (continued) If the words "sea beach" means the area between low and high water marks they could be or they could not be descriptive of the line. There is no indication of permanent markers on the plan at page 9 of AB2. I would normally expect to find markers on a right line boundary, particularly if adjacent to natural feature boundary. Under modern survey we could show the natural feature alongside the right line boundary.

In D13 the blue line on the western boundary is a control line. There is no indication on this plan of a natural feature boundary to the west of The black line here is not the natural feature boundary. From the practical point of view it is not sensible to put markers on sandy beach. But it is possible. the north side of this plan. There are dots on That indicates That is not a natural feature sandy beach. I do not know why sand is not shown in boundary. other parts of the plan. I would show it if it was there.

I see plan at page 4 of AB3 which shows subdivision of lots in the areas shown as sandy areas on page 3 of AB3.

I would not put a control point on sandy foreshore because it would be washed away.

(Shown a plan). This is a copy of a part of Kelly's plan. It does not show the control line west of lot 275 but it shows the sea in blue to the west of lot 275 boundary line (put in and marked P15). If you superimpose the control line which is shown on D13 on this plan, you find that it is in the sea.

Plan at page 1 of AB3 is Moniot's plan. I cannot account for the difference between this plan and the plan at page 9 of AB2.

Kelly's survey followed occupational boundaries. He may or may not have followed Moniot's plan. If the occupational boundaries as he found them were different from Moniot's he would follow the occupational boundaries.

The subdivision survey plan on page 4 shows the same boundary on the west side. Given the

10

20

30

choice, a surveyor will put his control points on State land rather than on private land.

If you are surveying a land for the issue of title and if you are given the boundaries of the land you would first survey the boundaries. You would then calculate the area. The result will be a map showing the area and the boundaries. You could not work out the area unless you were given the boundaries. If you were given the four boundaries, mathematically it would be possible to ignore one of the boundaries for purposes of survey. The regulations require that all lines should be surveyed.

Plans at pages 5, 6 and 7 of AB3 were prepared for the purpose shown on them. Plan on page 7 is referred to in the plan at page 6.

I heard Enche Ayub give evidence yesterday. I never served in Penang prior to 1.1.66.

I am not saying that Enche Ayub was wrong when he said that the western boundary as shown on the plan at page 9 of AB2 is a natural feature boundary. It could be either.

#### ReXd:

10

20

I cannot say what the dots near the letter "S" of the words "Sea Beach" on plan at page 1 of AB3 are. A right line boundary cannot be changed. I cannot say whether the sea starts from the line shown as the west boundary or further down.

Some of the older survey plans show natural feature boundaries and some don't. Normally it is very rarely that a natural feature boundary is a straight line. A straight line as a natural feature boundary is very rare.

Dl3 and Pl5 are supplementary copies of a portion of Dl2. Dl3 was hand drawn. Pl5 is a sun print taken from another document. Dl3 is an earlier plan. If you place Dl3 on top of Pl5 the control point line to the west of lot 275 is in the sea.

In the High Court of the Federation of Malaysia at Penang

No.7

Notes of Evidence

First Defendants' Evidence

Mohamed bin Khamis

Crossexamination on behalf of Plaintiffs (continued)

Reexamination

The dots on the north western top of D13 do

not indicate any boundary at all.

D12 is the only published copy of the Survey of lot 275 made by Kelly under the Boundaries Ordinance, 1884.

Case for the First Defendant.

No.7

Notes of Evidence

Kandan: I do not propose to call any evidence on behalf of the second defendants and would rely on the evidence produced by the first defendant.

First Defendants' Evidence

Adjourned until 9.00 a.m.

Mohamed bin Khamis

Sd. S.S. Gill.

10

Reexamination (continued)

Counsel for Second Defendants' Address to the Court Hearing continued: Counsel as before. 11th July 68

# Enche Kandan addresses Court:

There are three major arguments for the defendants against the plaintiffs' case. They are (1) estoppel, (2) plaintiffs have not established accretion and (3) definition of the expression "sea beach".

On estoppel, the defence case is very strong. The plaintiffs are estopped for denying the first defendant's title to the alluvion adjacent to lots 275(1) and 275(3). The first plaintiff acted as the legal agent for all the plaintiffs in all dealings relating to the property. She has confirmed that she was speaking for all the plaintiffs All the actions she did and all the in Court. evidence she gave bind the other plaintiffs. T.O.Ls were in the name of Mrs. Oon but she was acting for all the other plaintiffs all along. She said that the property had been in her family and she had been dealing with it all the time. fact that the other plaintiffs have not come forward to give evidence shows that they have given

20

their authority to the first plaintiff.

10

20

30

40

Mrs. Oon is not an ordinary litigant who does not know the law. In any event ignorance of the law is no excuse. First plaintiff a practitioner at the Bar for 41 years and a former member of the Legislative Assembly.

Estoppel arises because of the fact that in 1949 and 1950 T.O.Ls were issued to the plaintiffs in respect of the alluvion in question. From the records we have evidence that T.O.Ls were issued in 1954 and 1955. As for the interim period there is no record. Assuming she had T.O.Ls for this period and assuming that originally she obtained T.O.Ls on the representations of Mr. Teoh she applied for and got T.O.Ls on her own in 1954 and 1955. Evidence of A.D.O. that no T.O.L. could have been issued without a request.

The first ever dispute by Mrs. Oon as to the title to the alluvion is contained in letter at page 3 of AB4. In her own admission she was the licensee until the end of 1955. Estoppel in this country is governed by section 116 of the Evidence Ordinance, 1950. There was dispute during the period of licence, so that estoppel then applied. Law of estoppel here different from the law in England. Our law the same as in India; Refer to Dukhimoni Dasi v. Tulse Charan (1911) 13 Indian Cases 512.

Alleged prior possession by the 1st plaintiff. If there was no T.O.L. for the years 1951 to 1953, why did she apply for T.O.L. in 1954 and 1955 if she was there legally? She had no adverse possession in the case of alluvion adjacent to 275(1) before 1944 and in the case of alluvion adjacent to 275(3) before 1947. If she entered the alluvion it was either as a trespasser or as a licensee at will.

Circumstances under which 1st plaintiff says she obtained the T.O.Ls. Mr. Teoh was on a social visit when the alleged suggestion was made. No official approach made to her for taking out a T.O.L. In any event they were then on lot 270(1) which is about a quarter mile from the lots in question, and access from lot 270(1) to the other lots was as difficult then as it is today. She

In the High Court of the Federation of Malaysia at Penang

No. 7

Notes of Evidence

Counsel for Second Defendants' Address to the Court (continued)

No. 7

Notes of Evidence

Counsel for Second Defendants' Address to the Court (continued) agrees that she did not dispute Mr. Teoh's statement that if she got a T.O.L. she might eventually get a grant.

The court should find that all plaintiffs are bound by the 1st plaintiff's application for T.O.Ls and that they are therefore estopped from denying the first defendant's title.

I agree with the law enunciated by Mr. Hill on the subject of accretion. I agree that accretion if gradual and imperceptible goes to the owner of adjacent land, subject to what I shall say on the question of "Sea Beach". Refer to para 10 of Statement of Claim. Second defendance Second defendants have joined issue on that in paragraph 2 of their Statement of Defence. It is therefore for the plaintiffs to show that accretion was slow, gradual and imperceptible. Refer to Rajendur v. Lallji 20 Weekly Reporter 427. No onus on the The plaintiff has not discharged defendants. The earlier evidence of accretion is the onus. in the 1924 plan. Plaintiffs have to make out a prima facie case for the defendants to rebut. Refer to Stoney v. Eastbourne Rural District Council (1927) 1 Ch. 367, 397. The only evidence as to accretion was by Mrs. Oon.

In the case of Magistrates of Musselburgh v. Musselburgh Real Estate Company Limited the court was concerned with the interpretation of a fen document. Likewise we have to construe the Indenture of 1852. Refer to Stroud's Dictionary Vol. 4 page 2678, 2677, 2681 and also to definition of foreshore in Stroud Vol. 2. Sea Beach does not mean foreshore and it does not mean sea shore or sea line. Sea Beach means that there is a strip of dry land between the fixed boundary of the adjacent land and the high water mark. Sea shore and foreshore are included in the word sea beach but that is not to say that they are the same.

Possessary title can only arise on proof of continuous possession for 60 years under the

10

20

30

English Law. Even assuming that it is 30 years there is no evidence that plaintiffs had possession for 30 years. No proof that previous owners were in possession of alluvion. Twelve years adverse possession does not give title. Limitation Ordinance, 1926 (Chapter 16 of the Straits Settlement Laws) does not help the plaintiffs either.

Plaintiffs not entitled to any damages, because no special damages have been pleaded and no general damages have been proved.

Under section 30 of the National Land Code Penang and Malacca Titles Act, 1963 and section 353 of the National Land Code plaintiffs have to apply to the Commissioner of Land and not ask the court for a declaration.

Plaintiffs having sold their rights in Lot 275(1) in 1964, although the writ was filed in 1962, cannot be entitled to any of their prayer in so far as that lot is concerned. (Enche Hill objects to this point being raised at this stage. I do not think the Court can shut its eyes to the fact that the land has in fact been sold).

As regards plaintiffs' prayer 20(2)(e), the title of the second defendants having been registered is indefeasible. No evidence by which mesne profits in prayer 20(2)(g) can be ascertained.

Plaintiffs' claim should be dismissed with costs.

# Enche Ajaib Singh addresses court:

As to the three main issues on which Enche Kandan argued, I adopt his arguments. On the estoppel issue I would urge that it is abundantly clear from the evidence that the 1st plaintiff on her behalf and on behalf of the other plaintiffs

In the High Court of the Federation of Malaysia at Penang

No. 7

Notes of Evidence

Counsel for Second Defendants' Address to the Court (continued)

Counsel for First Defendants' Address to the Court

30

10

No. 7

Notes of Evidence

Counsel for First Defendants' Address to the Court (continued) on her own volition applied for T.O.Ls to the alluvion adjacent to lots 275(1) and 275(3) as clearly as 1949, notwithstanding the amended paragraph 2(1)(i) of the Reply to the defence. No evidence that Mr. Teoh was acting as the agent of the Government, as he was on a social visit. There could have been no apprehension as to her right, because she acquired a particular piece of land of a definite area. Refer to U Po Shin & another v. Edward & others 1934 A.I.R. Rangoon 139. No such thing as pressure or ignorance of facts in this case. No evidence that prior to the T.O.L. the plaintiffs were ever in possession of the land in dispute.

Sea beach has a definite meaning apart from the meaning of the words "sea" or "sea shore" — Musselburgh's case. In Yarborough's case it was a question of the sea wall which was right on the sea, the purpose of which was to keep the sea away. In Scratton v. Brown the words used were "south at low water mark" and "north at high water mark" and the words used there are "sea shore" and "foreshore". In the case of Mellor v. Walmsley (1905) 2 Ch.164 the boundary was described as "on the west bounded by the seashore". In the case of A.G. of Nigeria v. John Holt & Co. (1915) A.C. 599, the words used were "lands bounded by the sea." In none of the cases was the word "sea beach" mentioned or considered.

D.W.2 said in evidence that he was unable to say by merely looking at plans at page 9 of AB2 showed the boundary to be a natural feature boundary or a right line boundary, but after going through the plans at pages 2 and 3 of AB3 he was inclined to the view that the western boundary of the lots in question was a right line boundary. He therefore said that the boundary in the plan at page 9 of AB2 was also a right line boundary.

Refer to page 2 of AB4 where under the heading "Mukim No. XIV, Bagan Ajam" the last boundary is described as "West as by the sea". That description can be taken to construe the Indenture No. 4276 of 1852 where the boundary was marked as sea beach as stated in the Indenture

10

20

30

itself.

10

20

30

Refer to Indenture at page 61 of AB2. This is a conveyance of a particular piece of land and that land has been described as lot 275(1). The other conveyances to the plaintiffs are similarly described. Section 6(1) of the Conveyancing and Law of Property Ordinance, 1886 (Chap.118) does not apply to any of the conveyances material for the purpose of this case.

The word "sea beach" in the original grant quite clearly negatives a fluctuating grant.

In the High Court of the Federation of Malaysia at Penang

No. 7

Notes of Evidence

Counsel for First Defendants' Address to the Court (continued)

## Enche Hill addresses Court:

Plaintiffs' title is traced through the 1852 Grant and it is not disputed. The issue is basically the construction of the 1852 Grant. The deed says that the land is bounded by the sea beach. Sea beach is defined clearly in the Musselburgh case. Sea beach means sea shore. Both surveyors agree on this. No markers on Moniot's plan. The coast line a straight line. Even if it is a right line boundary there is no evidence that there was any stretch of land between it and the sea. In such a case the accretion accrues to the owner.

Evidence that there has been accretion over the years. Scottish law the same as the English law.

Nobody has disputed that Mr. Tech visited Mrs. Oon. I do not dispute that T.O.Ls were issued. I do not accept that the T.O.Ls issued to Mrs. Oon were issued to her in her name and not to the other plaintiffs. T.O.Ls very vague, area not accurate.

Counsel for Plaintiffs' Closing Speech

No. 7

Notes of Evidence

Counsel for Plaintiffs' Closing Speech (continued) Plaintiffs in possession without T.O.Ls after 1956 and until the time of the writ.

Section 116 of Evidence Ordinance, 1950 does not apply in this case.

No difficulty as regards prayers in relation to lot 275(3). In regard to prayers in relation to lot 275(1) all that the court can do to make the order that she was entitled on the date of the writ. That would apply to paragraphs 20(2)(a), (b), (c) and (d). As regards claims under paragraphs 20(2)(e), (f) and (g) the orders can be made as of today. Mesne profits here mean the premium which the second defendants paid to the first defendant and the rent reserved and paid from the date of the lease to the date of the judgment. The order for mesne profits can only be made against the first defendant for an order in the alternative against the second defendant. Not asking for any damages.

I ask for the order prayed for in the statement of claim.

C.A.V.

Sd. S.S. Gill.

10

# No. 8 JUDGMENT OF MR. JUSTICE GILL

## JUDGMENT OF GILL, J.

The four plaintiffs until some time after the filing of this action were the registered owners in equal undivided shares of the fee simple absolute in possession of the land known as Lot 275(1) situate in Mukim 14 in the northern district of Province Wellesley (hereinafter referred to as "Lot 275(1)"), and the first plaintiff is the registered owner of the fee simple absolute in possession of the land known as Lot 275(3) situate in the same Mukim and district (hereinafter referred to as "Lot 275") They have brought this suit claiming, inter alia, a declaration of their right and title to and property in the land which has accreted to the land comprised in the two lots as a result of the receding of the sea on the western and seaward boundary of the said lands over the period of years since the original grant of the land.

The title to both lots is derived from the original grant of a parcel of land to one Forbes Scott Brown by the East India Company on behalf of Queen Victoria of the United Kingdom of Great Britain and Ireland and in pursuance of Act No. IX of 1842 by Indenture No. 4276 of 10th November, 1852. The land alienated was described in the Indenture as "all that piece of land situated in the division of Bagan Bahroo in the district of Telok Ayer Tawar in Province Wellesley bounded and measuring as follows,

East by E.I. Company, and Boontah and
Icosoo's ground Four thousand nine
hundred and thirty five feet
West by sea beach Four thousand and sixty
seven feet
North by road One thousand nine hundred and
four feet

South by Pakir and Che Mohamed's land Eight hundred ninety six feet

agreeably to the plan endorsed thereon, certified under the hand of I. Moniot Land Surveyor. Estimated to contain an area of Ninety four Square

In the High Court of the Federation of Malaysia at Penang

No. 8

Judgment of Mr. Justice Gill

19th February 1969

30

10

20

No. 8

Judgment of Mr. Justice Gill

19th February 1969

(continued)

Acres: Three Square Rood and Eleven Square Poles together with appurtenances.

It is not clear how the area comprised in the original grant became subdivided into lots. However, it seems that from 1891 to 1893 lots 271 and 275, which constitute a part of the land alienated in 1852, were surveyed by Kelly, following the enactment of the Boundaries Ordinance 1884, and they appear with their present seaward boundaries in the map published under that ordinance vide G.N.363 of 27th June, 1895. The purchaser of lot 275 under the conveyance dated 28th August, 1897 therefore acquired it as land bounded by the sea beach to the west in accordance with Kelly's survey.

10

20

30

40

The title to lot 275 descended through conveyances dated the 18th February, 1903 and the 8th July, 1913 and it remained, subject to various mortgage transactions, the property of Goh Goh or his estate until 11th March, 1935. A resurvey was made in 1924 when the original boundary marks placed at the seaward boundary by Kelly's survey were found and adopted. Finally, following Kelly's boundary marks, lot 275 was subdivided in 1935 into the present lots 275(1), 275(3) and 275(4) in accordance with a survey made on 2nd February, 1935.

After intermediate titles an undivided fourth share in lot 275(1) was conveyed to the first plaintiff by an Indenture dated 9th August, 1944. A further undivided fourth share in the same lot was conveyed to the second plaintiff by an Indenture dated 1st November, 1952 and the remaining two undivided fourth shares were conveyed to the third and fourth plaintiffs as joint partners by Indenture dated 22nd June, 1955. As regards lot 275(3) it was conveyed, after intermediate titles, to the first plaintiff by an Indenture dated 26th June, 1947.

In all the instruments of conveyance subsequent to the original grant the property was described as comprised in Indenture No. 4276 and "known as lot 275(1) or 275(3) and estimated to contain" the area specified. There was no express reference to a plan and there was no reservation by any vendor at any stage of any interest in the property conveyed. This means that by virtue of

section 6(1) of the Conveyancing and Law of Property Ordinance (S.S. Chapter 118) and on the authority of <u>Doe d. Norton v. Webster</u>(1) each successive purchaser acquired each of the two lots with all the rights appurtenant thereto.

Since the date of the original grant in 1852 the sea on the western boundary has receded leaving a fairly substantial accretion of land adjoining the land comprised in the original grant. would appear from Kelly's survey no such accretion had been perceived or mapped by 1895 but there is clear indication of this accretion in the survey carried out in December, 1924. This accretion of land on the seaward boundaries on the west of and adjoining lots 271 and 275 is now comprised in lot 808 which was apparently surveyed some time in In August, 1959 the State Government of Penang as successors to the British Crown leased this lot to the Central Electricity Board for a period of 33 years.

10

20

30

4-0

The subject matter of the dispute in this case is that part of lot 808 which lies between the western boundary of lots 275(1) and 275(3) and the sea. The plaintiffs claim that this land has come into existence by a slow and imperceptible process of accretion since the date of the original grant and therefore forms part of their adjoining lands. On the basis of that claim they are asking for -

- (a) a declaration that the line of medium high tide of the sea between the ordinary spring and neap tides from time to time constitutes the westerly boundary of their two lots;
- (b) a declaration that they are entitled to the fee simple absolute in possession of that part of the alluvion which lies along the westerly extremity of the two lots and above the line of the medium high tide of the sea between the ordinary spring and neap tides;
- (c) in the alternative a declaration that they as the owners in fee simple in possession of the two lots are entitled to free and uninterrupted access to the sea over every part of the alluvion from every part of the lots;
- (d) in the further alternative a declaration that as

In the High Court of the Federation of Malaysia at Penang

No. 8

Judgment of Mr. Justice Gill

19th February 1969

(continued)

No. 8

Judgment of Mr. Justice Gill

19th February 1969

(continued)

against the first and second defendants they are entitled to possession of that part of the alluvion which lies along the westerly extremity of the lots and above the line of the medium high tide of the sea between the ordinary spring and neap tides;

- (e) a mandatory injunction for the removal of any fence or brick building erected on and any or whatever construction or constitution on lot 808;
- (f) vacant possession of all that part of lot 808 which adjoins the two lots;
- (g) mesne profits from about the year 1958 until delivery of possession of all the alluvion which adjoins the two lots; and
- (h) damages.

It is clear that the second defendants derive their title from the first defendants and therefore stand or fall with them as do the various claims and counter-claims relating to the use to which the alluvion has been put by the parties. The defences disclosed in the pleadings are -

(i) that the original grant was for a specific area;

- (ii) that the western boundary was fixed and determined in the original grant and not removable;
- (iii) estoppel by reason of an alleged application for Temporary Occupation Licences over the alluvion.

Apart from the defence of estoppel, therefore, the issue between the parties turns entirely on the construction of the original Indenture dated 10th November, 1852.

It will be convenient at the very outset to state briefly the general rules as to the construction of deeds of conveyance. Where in a grant of land there is a discrepancy between the parcels as described and any plan referred to, then, as far as that discrepancy extends, the description 10

20

30

of the parcels will generally prevail: Horne v. Struben(2) Where a deed contains an adequate and sufficient definition of the property which it was intended to pass, any erroneous statement contained in it as to the dimensions or quantity of the property, or any inaccuracy in a plan by which it purports to be described will not vitiate this description: Mellor v. Walmesley(3). instrument in the absence of a plan annexed thereto contains an ambiguity, evidence of user under it may be given in order to show the sense in which the parties used the language employed, whether the ambiguity be patent or latent, although direct evidence of the intention of the parties is inadmissible: Watchen v. Attorney-General of the East Africa Protectorate (4).

The basis of the plaintiffs' claim, on the hypothesis that "sea coast" means the same thing as "sea" or "seashore", is that the boundaries of the two lots on the west extend up to the sea. Certain general principles apply where the boundary concerns Where a plot of land is described land and water. in a conveyance as being situate on and bounded by the "sea" or the "seashore", the boundary line between the seashore and the adjoining land, in the absence of usage, is the line of medium high tide between the ordinary spring and neap tides. seashore up to the point of high water mark of medium tides, between spring and neap tides, is called the fore shore and it is ordinarily and prima facie vested in the Crown. In other words, in the absence of all evidence of particular usage, the extent of the right of the Crown to the seashore landwards is prima facie limited by the line of the medium high tide between the springs and the neaps: Attorney-General v. Chambers (5). The boundary of land abutting upon the seashore may vary from time to time, because as the medium high and low water marks shift, so does the boundary of the land: Scratton v. Brown (6).

Lord Hale, who has always been quoted as the highest English authority upon the question of maritime increment, in his work "De Jure Maris et Brachiorum Ejusdem", part 1, ch.4, says:

10

20

30

40

In the High Court of the Federation of Malaysia at Penang

No. 8

Judgment of Mr. Justice Gill

19th February 1969

(continued)

<sup>(2) (1902)</sup> A.C.454

<sup>(3) (1905) 2</sup> Ch.164

<sup>(4) (1919)</sup> A.C.533

<sup>(5) 4</sup> De G.M.& G.206

<sup>(6) 4</sup> B & C. 485: (1825) 107 E.R. 1140

No. 8

Judgment of Mr. Justice Gill

19th February 1969

(continued)

"The increase per alluvionem is when the sea, by casting up sand and earth, doth by degrees increase the land, and shut itself out further than the ancient bounds went; and this is usual. The reason why this belongs to the Crown is because in truth the soil, where there is now dry land, was formerly part of the very fundus maris, and consequently belonged to the King. And indeed, if such alluvion be so insensible that it cannot be by any means found that the sea was there, idem est non esse at non apparere; the land thus increased belongs as a perquisite to the owner of the land adjacent."

10

20

30

40

Blackstone (Vol.2 page 262) stated the general law as to accretion of land adjoining the fore shore and the sea very succinctly in the following words:-

"As to lands gained from the sea, either by alluvion, by the washing up of sand and earth, so as in time to make terra firma, or by dereliction, as when the sea shrinks back below the usual water mark; in these cases the law is held to be, that if this gain be by little and little, by small and imperceptible degrees, it shall go to the owner of the land adjoining. For de minimis non curat lex; and besides these owners being often losers by the breaking in of the sea, or at charges to keep it out, this possible gain is, therefore, a reciprocal consideration for such possible charge or loss; but if the alluvion or dereliction be so sudden and considerable, in this case it belongs to the King, for as the King is lord of the sea, and as owner of the soil while it is covered with water, it is but reasonable he should have the soil when the water has left it dry."

The reason given by Blackstone for this rule of law is not generally accepted as being the true one, but the rule itself is settled beyond all question by numerous authorities starting with Scratton v.

Brown(6). In Rex v. Yarborough(7) the only question before the Court was whether upon the evidence the accretion in question might properly be considered by

<sup>(6) 4</sup> B & C.485: (1825) 107 E.R.1140 (7) 3 B & C.91, 106: (1824) 107 E.R. 668, 674

the judge as "imperceptible". When dealing with this question, Abbot C.J. (Lord Tenterden) in delivering the considered judgment of the Court said that Lord Hale in his treatise "De Jure Maris" was speaking of the legal consequences of such an accretion, and did not explain what ought to be considered as accretion insensible or imperceptible in itself, but considered that as being imperceptible of which it could not be said with certainty that the sea ever was there. His Lordship then went on to say:

10

20

30

40

"An accretion extremely minute, so minute as to be imperceptible even by known antecedent marks or limits at the end of four or five years, may become, by gradual increase, perceptible by such marks or limits at the end of a century, or even of forty or fifty For it is to be remembered that if the limit on one side be land, or something growing or placed thereon, as a tree, a house, or a bank, the limit on the other side will be the sea, which rises to a height varying almost at every tide, and of which the variations do not depend merely upon the ordinary course of nature at fixed and ascertained periods, but in part also, upon the strength and direction of the wind, which are different almost from day to day. therefore, these passages from the work of Sir Matthew Hale are not properly applicable to this question. And considering the word 'imperceptible' in this issue, as connected with the words 'slow and gradual', we think it must be understood as expressive only of the manner of the accretion, as the other words undoubtedly are, and as meaning imperceptible in its progress, not imperceptible after a long lapse of time."

This decision was affirmed when the case went up to the House of Lords under the name of Gifford v. Lord Yarborough(8) in which it was held that land, not suddenly derelict, but formed by the alluvion of the sea, imperceptible in progress, belongs to the owner of the Edjoining demesne lands, and not to the Crown. Best C.J. in delivering the main

In the High Court of the Federation of Malaysia at Penang

No. 8
Judgment of
Mr. Justice
Gill
19th February
1969

(continued)

<sup>(8) 5</sup> Bing. 163, 169; (1828) 130 E.R. 1023, 1025

No. 8

Judgment of Mr. Justice Gill

19th February 1969

(continued)

judgment of the House said:

"Here it will be observed that there is distinction made between lands derelict and lands formed by alluvion: which distinction, I think, is founded on the principle that I have ventured to lay down, namely, that alluvion must be gradual and imperceptible, but the dereliction of land by the sea is frequently sudden, leaving at once large tracts of its bottom uncovered, dry, and fit for the ordinary purposes for which land is used."

In Re Hull and Selby Railway (9) it was held that if the sea, or an arm of the sea by gradual and imperceptible progress, encroach upon the land of the subject, the land thereby covered belongs to the Crown. Alderson B. in speaking of the rule in question in the following passage of his judgment gives the same explanation as is given by Lord Hale:-

"I think the question is precisely the same, whether the claim is made as against the Crown or the Crown's grantee. Suppose the Crown, being the owner of the fore shore - that is, the space between high and low water mark grants the adjoining soil to an individual; and the water gradually recedes from the fore shore, no intermediate period of the change being perceptible; in that case the right of the grantee of the Crown would go forward with the change. On the other hand, if the sea gradually covered the land so granted, the Crown would be the gainer of the land. principle laid down by Lord Hale, that the party who suffers the loss shall be entitled also to the benefit, governs and decides the That which cannot be perceived in question. its progress is taken to be as if it never had existed at all."

Baron Alderson's language was approved in Attorney-General v. Chambers (10) in which Lord Chelmsford, after referring to the fact that the witnesses in the case for the Crown had alleged that the alluvial land had not been added to the main land gradually and imperceptible, but rapidly, said:

20

10

<u></u>50

<sup>(9) 5</sup> M & W 327, 332; (1839) 151 E.R. 139, 141 (10) 4 De G. & J.55; (1959) 45 E.R. 22, 27

"Now, if by the word 'rapidly' witnesses mean 'perceptibly', then the Crown, and not the Defendant, would be entitled to these accretions. But if the witnesses merely mean, that at the expiration of some period of time they could perceive the changes which had taken place, although they could not discern them in their progress, then, I think, another important question may arise, and may call for determination, as to whether circumstances may not exist in which, though the changes were gradual, yet the original limits of the Crown's right, and of that of the owner of the adjoining land, are now capable of being distinctly ascertained.

"If there is no clear line of demarcation between the mainland and the seashore by the gradual encroachment or recession of the tide, all trace of the distinction between them will be completely obliterated, and there will be full scope for the rule of alluvion to operate. But suppose that the separation between the mainland and the seashore is distinct; suppose the landowner puts up a wall to prevent the encroachment of the sea upon him, and the effect of the wall is to produce a gradual and insensible accretion, which cannot be perceived from day to day, but at the end of some long period is distinctly to be seen, ought this to become the property of the landowner?"

His Lordship then said that Lord Tenterden in Rex v. Lord Yarborough (7) seemed to think that it ought, and, having quoted the reasons for which Lord Tenterden said so as set out in the passage which I have cited above, went on to say as follows:-

"This, however, is not in accordance with the great authority upon this subject, Lord Hale (Hargrave's Law Tracts, p.28). He says, 'This jus alluvionis is de jure communi, by the law of England, the King's, viz., if by any marks or measures it can be known what is so gained, for if the gain be so insensible and indiscernible by any limits or marks that it cannot be known, idem est non esse et non apparere.' Lord Hale here clearly limits the law of gradual accretions to the cases where the boundaries of the seashore and adjoining land are

In the High Court of the Federation of Malaysia at Penang

No. 8
Judgment of
Mr. Justice

Gill 19th February 1969

(continued)

30

20

10

No. 8

Judgment of Mr. Justice Gill

19th February 1969

(continued)

so undistinguishable that it is impossible to discover the slow and gradual changes which are from time to time accruing, and when at the end of a long period it is evident that there has been a considerable gain from the shore, yet the exact amount of it, from the want of some mark of the original boundary line, cannot be determined. But where the limits are clear and defined, and the exact space between these limits and the new high water line can be clearly shewn, although from day to day or even from week to week the progress of the accretion is not discernible, why should a rule be applied which is grounded upon a reason which has no existence in the particular case?"

In Attorney-General v. Reeve (10a) the Attorney-General on behalf of the Queen brought an information against a gentleman in Norfolk to establish a title of the Crown to some land lately added by accretion to the shore at Lowestoft in the County of Suffolk. Witnesses in the case gave evidence to the effect that since 1845 the line of ordinary high-water mark began to recede and the beach to advance, and that this advance of the beach could be plainly perceived from time to time as it went on. It was held that where accretions of land on the seashore are shown to have been perceptible by marks and measures as they took place, such accretions belong to the Crown, and not to the adjacent private owner. The court gave judgment accordingly for the Crown.

In Attorney-General of Southern Nigeria v. John Holt & Co. (Liverpool), Ltd.(11) the respondents were in occupation of lands on the shore of the island of Lagos and there carried on businesses as African The lands had originally been granted by merchants. native grants to the respondents' predecessors in title, who in 1861 had obtained Crown grants. the grants described the lands as bounded by the sea. About 1860 a wharf and two piers had been built upon At various dates subsequent to the the foreshore. Crown grants the respondents had carried out works on the foreshore to prevent incursion by the sea and Owing to these works a strip of land had erosion. been reclaimed below that which in 1861 had been high water mark. The respondents had built stores and sheds upon the reclaimed land and had for a period of

(10a) (1884-85) 1 T.L.R.675 (11) (1915) A.C.599

10

20

30

from thirty to fifty years used it, together with the land granted and the piers and wharf, for the purposes of their businesses and had had exclusive possession. The Government of the island had knowledge of the reclamation and of the building upon and use of the reclaimed land. It was held by the Privy Council that the reclaimed land, not being the result of natural accretion, vested in the Crown as owner of the foreshore, but that the respondents continued to have the rights of riparian owners over the foreshore, and that there was to be presumed in the respondents' favour an irrevocable licence from the Crown to erect buildings and to store goods upon the reclaimed land and to use it generally for the purposes of their Lord Shaw of Dunfermline delivering businesses. the judgment of the Privy Council said (at pages 611 and 612);

In the High Court of the Federation of Malaysia at Penang

No. 8

Judgment of Mr. Justice Gill

19th February 1969

(continued)

"In the first place, their Lordships are of opinion that when de facto the boundary was the sea under the different names already alluded to, there is nothing in the law or the nature of the case to prevent the application of the ordinary doctrine of accretion or dereliction to such a condition of things. the one hand, if erosion had continued, their Lordships do not doubt that it would have been no defence against the claim of the Crown that the foreshore upon the line of inroad had de facto been transferred to the Crown as owners of the sea and its bed within territorial limits, and of foreshore, even although the line of the eroded foreshore had made considerable invasion into the measured plots of lands, as these were described in the titles. Upon the other hand, if accretions had been formed in the course of nature by the silting up of sand, gravel, and the like, and these accretions had been of the gradual character to be afterwards referred to, they would have been added to the land, notwithstanding the measurement in square yards or feet which the title contained........

Similarly, in their Lordships' opinion, properties scheduled or specifically measured but in fact abutting on the seashore are not excluded from the operation of the rule which adds to riparian lands the increment which is

20

10

30

No. 8

Judgment of Mr. Justice Gill

19th February 1969

(continued)

caused by natural and gradual accretion from the sea...."

In Brighton and Hove General Gas Co. v. Hove Bungalows, Ltd. (12), it was held that the general law of accretion applies to a gradual and imperceptible accretion to land abutting upon the foreshore, brought about by the operations of nature, even though it has been unintentionally assisted by, or would not have taken place without, the erection of groynes for the purpose of protecting the shore from erosion. It was further held that the general law of accretion also applies where the natural accretion, gradual and imperceptible, abuts upon land of which the former boundary was well-known and readily ascertainable. In coming to this decision, Romer, J. followed the case of Attorney-General of Southern Nigeria v. John Holt & Co. (Liverpool), Ltd. (11) and disapproved of the dictum of Lord Chelmsford L.C. in Attorney-General v. Chambers (10) as being inconsistent with the decision of the House of Lords in Gifford v. Lord Yarborough (8). His Lordship says at page 392:

10

20

30

40

"But the attention of Lord Chelmsford had not been called to the fact that the case of Rex v. Lord Yarborough (7) had been taken to the House of Lords under the name of Gifford v. Lord Yarborough (8) and had there been affirmed. In that case the land gradually left dry by the action of the sea abutted upon land of which the former boundary was well-known and readily ascertainable, for that boundary was It was nevertheless held that the a sea wall. general law of accretion applied. observations of Lord Tenterden therefore were not merely dicta, but went to the root of his decision, and that decision having been affirmed in the House of Lords, I am, I apprehend, bound by the statement of law enunciated by him, and am not at liberty to give effect to the views expressed by Lord Chelmsford in the passage that I have read, even if those views commended themselves to my mind."

In Secretary of State for India in Council v. Foucar & Co., Ltd. (13) the facts were as follows.

<sup>(12) (1924) 1</sup> Ch. 372 (13) (1934) 50 T.LR. 241

Somewhere about 1892 an island began to form in the bed of the River Pegu, Burma, and parts of it having become from time to time fit for the cultivation of dhani palms, which, it was said, grew best below the high water mark, were granted out by the Government to different persons for In the year 1922 the whole of the that purpose. island as it then existed was acquired by the respondents. In the subsequent years further accretion occurred at the south east end of the island, and a portion which had been lost some years before by erosion reappeared. It was held by the Privy Council that the doctrine that gradual accretion enures to the land which attracts it is applicable to Burma, and that that general principle of accretion applied even where the former boundaries of the land on the waterfront were physically defined or capable of ascertainment.

10

20

30

40

In the High Court of the Federation of Malaysia at Penang

No. 8

Judgment of Mr. Justice Gill

19th February 1969

(continued)

It is to be observed that in Gifford v. Lord Yarborough (8) there was the clearest possible boundary to the land for which the accretion was claimed in the existence of a sea wall, and yet the doctrine was held to be applicable. That case therefore conclusively determined that where land is added to the sea shore by the gradual and imperceptible action of natural causes, the owner of the lands adjoining the accretions acquires in them a good title against the Crown, notwithstanding the existence of marks or bounds or other evidence by which the former, or a former, line of ordinary high water can be ascertained.

The two Privy Council cases to which I have referred are sufficient authorities for the proposition that in the absence of local legislation to the contrary, and there is none in force in Penang, the English doctrine of accretion is applicable to this case. In my opinion it is also applicable under the provisions of section 3(1) of the Civil Law Ordinance 1956, notwithstanding the provisions of section 6 of the same ordinance.

It is contended for the plaintiffs that there is no evidence in this case as there was in the case of Attorney-General v. Reeve(10a) that the land in dispute is land formed as a result of perceptible accretion. That of course is perfectly true. And what evidence is there to the contrary? That case was brought by the Attorney-General on behalf of the

No. 8
Judgment of
Mr. Justice

19th February 1969

(continued)

Gill

Queen to establish the title of the Crown to some land added by accretion to the shore, and it was for him to prove his case. Witnesses in that case had given evidence to the effect that since 1845 the line of ordinary high-water mark began to recede and the beach to advance, and that this advance of the beach could be plainly perceived from time to time as it went on. In the present case however, the Crown is not the Plaintiff.

The Plaintiffs' next say on the authority of Attorney-General v. Chambers(10) that in any event the onus is on the first Defendants to establish perceptible accretion and not on the Plaintiffs to establish imperceptible accretion. I can find nothing in that case as an authority for any such That was another case brought for proposition. the purpose of having the title of the Crown to alluvium gained from the sea declared and The onus of establishing that was established. therefore naturally on the Attorney-General. not think that it is necessary for me to mention any authority for the general rule that it is for the Plaintiff to prove his case.

10

20

30

The only evidence in this case as to accretion is that of the first Plaintiff. Her evidence is that she first went to live in her present house on Lot 271(1) which is near the lots which are the subject matter of dispute in this case. The land comprised in Lot 271(1) on which she lived went down It was fenced by the previous owners. to the sea. The fence surrounded the coconuts and was several yards from the trees and nearer the sea. occupied the whole of the area that was fenced. She was not allowed to live there during the occupation period. When she returned to the house in November, 1945 she found that all the fences had been burned up by the Japanese leaving only a few cement posts and gate posts. Cows and pigs used to come to the house because there was no fence, so she obtained permission from the Commanding Officer of the Royal Sussex Regiment to use Japanese prisoners to have the fence put up along the lines of the old By that time the alluvium had increased. During the emergency she pushed the fence right up to the edge of the sea. The alluvion on Lot 271(1) had increased between 1939 and 1962 by at least 50 There was in relation to Lot 271(1) land corresponding to the alluvion of Lots 275(1) and

275(3).

10

20

30

440

As regards to the lands which are the subject matter of dispute, her evidence is that there was no fencing on their seaward side when she purchased them, but there were houses built on the alluvion. Two of the houses were occupied by the former owners. One house was on the land itself and two on the alluvium. There were also other houses on the alluvion and the previous owners received ground rents on those houses on the alluvion which were occupied by other people, mainly fishermen. on the land itself were pig rearers or poultry There was no physical mark on the land farmers. to indicate where the land ended and the alluvion She put up the fencing on Lots 275(1), 275(3), and enclosed the area right down to the sea, during the emergency in or about the year 1952.

It is to be observed that admittedly there was no fencing on the seaward side of Lots 275(1) and 275(3) when the Plaintiffs purchased them. fence was put up in 1952. As I shall state later in my judgment, the Plaintiffs were then in possession of temporary occupation licence in respect of the alluvion. Apart from the first Plaintiff's evidence no other evidence has been produced to corroborate her story that the previous owners received ground rents from people in occupation of A number of fishermen are houses on the alluvion. said to have lived on the alluvion but none of them has been called to give evidence in support of the first Plaintiff's evidence. It is common knowledge that people are in the habit of squatting on land without the owner's permission, although I would hasten to add that I am not allowing myself to be influenced by this fact in any way. I would state, however, that I am not satisfied on the evidence that people living on the alluvion, if in fact there were any such people, paid any ground rent either to the previous owners or to the Plaintiffs. Nor am I satisfied that the Plaintiffs have produced sufficient evidence to establish gradual and imperceptible accretion. Quite clearly such accretion began a long time ago and it was clearly indicated in the maps or plans published after the survey carried out in December 1924, but there is no evidence as to whether the original accretion was sudden or gradual. not think therefore that the Plaintiffs have proved their case as to accretion.

In the High Court of the Federation of Malaysia at Penang

No. 8

Judgment of Mr. Justice Gill

19th February 1969

(continued)

No. 8

Judgment of Mr. Justice Gill

19th February 1969

(continued)

It is further to be observed that this doctrine applied only in relation to land which is described in the original grant or in any subsequent conveyance as being bounded by the sea or sea shore. In the present case the land was described as being bounded on the west by Sea Beach in the original grant by Indenture No. 4276 which was referred to in all subsequent conveyances right down to the conveyances whereby the plaintiffs became the owners of lot 275(1) and 275(3). The westerly boundary of these two lots was in no way affected by the subdivision of the very large area comprised in the The ultimate issue therefore is original grant. whether the piece of land between the westerly boundary as shown in Moniot's plan attached to the original grant and the present medium high water mark which has come into existence as a result of the sea receding during the course of nearly a century forms part of the sea beach within the meaning of Indenture No. 4276 so as to defeat the plaintiff's claim, or does the expression "sea beach" include "fore shore" according to its normal signification in law so as to include only the land now washed by the sea up to the high water mark level during ebb time.

As I have stated above, in relation to the two lots in question there have been four surveys as follows:-

- (a) a survey made by Moniot in 1852 for the purpose of the original alienation;
- (b) Kelly's survey in 1891-1893, as a result of which the boundaries of lots 271 and 275 presumably became final under the Boundaries Ordinance, 1884 (Cap.130) in 1895;
- (c) a re-survey of 1924 confirming Kelly's boundaries; and
- (d) the survey made on the subdivision of 1935.

The general rule is that if there is any discrepancy between the words of the deed and the plan annexed the plan will be rejected as "false demonstration" (see Mellor v. Walmsley(14)). There is, however,

(14) (1904) 2 Ch. 525

10

20

30

to my mind, no discrepancy between the words of Indenture No. 4276 and Moniot's survey plan attached thereto. The four boundaries of the land comprised in the Indenture are clearly shown in the plan and the western boundary is shown as a straight line with a portion beyond it being delineated as sea beach. Kelly's plan was based on Moniot's plan and his plan also shows the western boundary as a straight line. The boundary is similarly shown in the survey plan issued after the resurvey of 1924 confirming Kelly's boundaries. As I have stated above, the first indication of accretion is shown in this survey plan.

10

20

30

40

Each party has produced a surveyor with considerable experience to give his opinion as to the nature of the boundary line on the west. of them agree that a natural feature boundary as a term known to surveyors means a long river, stream or the sea, and that right line boundary is a boundary marked on the ground as close as possible to the natural feature boundary. The evidence of the plaintiffs' surveyor (P.W.2) is that the plan The evidence of at page 8 of AB2 (Moniot's plan) shows a natural feature boundary because of the words "sea beach" written on the plan and that he would describe the western boundary of lot 275 on the plan at page 3 of AB3 also as a natural feature boundary, although he says that on the plan at page 6 of AB3, which is dated 30th December, 1924, the western boundary of lot 275(1) is a right line boundary. He further agrees that the western boundary of the former lot 275 on the plan at page 7 of AB3 is a most accurate boundary because it was fixed under a modern survey and that the seaward boundary of the strip of land beyond the western boundary of lot 275 is not a straight line, it being an indication of the sea line.

The evidence of the defendants' surveyor (D.W.2) is that he cannot tell whether the western boundary on the plan at page 9 of AB2 (Moniot's plan) is a fluctuating boundary or a right line boundary, but that looking at Felly's original survey plan which is copied at pages 2, 3 and 4 of AB3 and which shows that at the time of survey permanent boundary markers had been emplaced, he would say that the boundaries for lot 275 appear to be right line boundaries throughout, the reason being that firm black straight lines from one boundary marker to another have been shown. He goes on to say that Kelly took the

In the High Court of the Federation of Malaysia at Penang

No. 8
Judgment of
Mr. Justice
Gill
19th February
1969

(continued)

No. 8

Judgment of Mr. Justice Gill

19th February 1969

(continued)

western boundary as a right line boundary and that he therefore is inclined to the view that the western boundary on the plan at page 9 of AB2 is a straight line boundary. With regard to the plan at page 6 of AB2 prepared in 1924, his evidence is that this is a resurvey of lot 275 by modern methods under the Boundaries and Survey Maps Ordinance, 1911. plan according to him was also made in connection with the road reserve on the eastern boundary, leaving the western boundary as the same, as a right line boundary. The rest of his evidence is "If the sea shore is (a) straight, and as follows: (b) level, the resulting plot on the plan will be a straight line .... A right line boundary is a boundary of a holding adjoining one marker to another, and it should remain permanent. The mean high water mark is a natural feature boundary and if you put markers at either end it also becomes a right line boundary ...... You cannot have a right line boundary and a fluctuating boundary at the same time..... Kelly's survey followed occupational boundaries. He may or may not have followed Moniot's plan. ...... I am not saying that Enche Ayub (P.W.2) was wrong when he said that the western boundary as shown on the plan at page 9 of AB2 is a natural feature boundary. It could be either ..... A right line boundary cannot be changed. ..... A straight line as a natural feature boundary is very rare."

10

20

30

Having studied the plans very carefully and having considered the evidence of the two experts I must say that I prefer the evidence of D.W.2, particularly in view of the evidence of P.W.2 that Kelly's survey plan shows the western boundary of lot 275 to be a right line boundary.

Whatever view I take of the evidence given by the surveyors, it is the construction of the words used in the original Indenture which is more important, and in this connection it is the meaning of the term "sea beach" which must decide the issue. "Sea beach" is probably, in its general acceptance, synonymous with "sea shore" or "foreshore"; but as a word of boundary it differs from "sea shore" as it does from "sea". In Musselburgh Magistrates v.

Musselburgh Real Estate Co.(15), Macdonald, L.J.C., said:

"The north boundary, being the boundary

<sup>(15) (1904)</sup> Sc.L.R. 247, 252

towards the sea, is described as the 'sea This, the defenders maintain, is beach'. equivalent to a boundary by the 'sea', which would carry the right of the defenders over the SHORE to low-water mark. It is true that in some early cases there are dicta which may be read as tending in that direction, but it has never been authoritatively decided that the two expressions must be read as meaning the same thing; and, giving the best consideration I can to the matter, I am unable to come to the conclusion that there is any ground for holding that 'sea' and 'sea beach', when used as descriptions of boundary, do mean the On the contrary, I think that same thing. The word 'sea they are essentially different. beach' seems to me to describe a boundary by which the subject given off is bounded to the exclusion of the thing described as the boundary. In other words, that when the subject is said to be bounded on the north by the 'sea beach', the line of boundary is reached when the beach is reached, and that to pass on to the beach is to pass the boundary, just as in the case of a boundary described as a certain wall or a certain building or a certain strip of plantation, when the wall or building is reached the extreme limit of the feu is reached, or when the plantation is entered the person entering it is past the boundary. The case is not the same as where a river or a road is named as a boundary. water of a river and the surface of a road are peculiar, inasmuch as there are rights of coterminous and higher and lower heritors over the whole water of the river, and the rights of coterminous proprietors on either side of the road are restricted by the existence of the highway set apart for public traffic. But the solum in such cases, unless there is anything to the contrary in the titles, belongs to the proprietors each up to the medium filum, subject to the flow of the river and the maintenance and use of the road respectively. But there is, and could be, no such presumption in the case of lands next the sea, and it appears to me that 'sea beach', as a boundary, must be held to exclude the beach itself, for that which is bounded by another thing cannot include the

whole of that thing itself."

10

20

30

40

50

In the High Court of the Federation of Malaysia at Penang

No. 8

Judgment of Mr. Justice Gill

19th February 1969

(continued)

No. 8

Judgment of Mr. Justice Gill

19th February 1969

(continued)

Lord Trayner said in the same case (at page 254):

"I think it has never yet been decided in express terms that a boundary 'by the sea' and one by the 'sea beach' are synonymous or were equivalents. There have been no doubt opinions to that effect expressed by eminent judges, from whom I venture to differ with great diffidence. But, as I think the question is still an open one, I feel bound to state my own view. It appears to me that the descriptions 'sea' and 'sea beach' are not only different in expression but apply to subjects which are distinct and different in themselves. 'Sea' and 'sea flood' may be the same, but 'sea' and 'sea beach' in my opinion are not. These two things are so distinguished and distinguishable that in ordinary parlance they could never be confounded; and they have not (as yet at least) acquired any technical meaning differing from their ordinary meaning. Their character is different, for the one is water and the other is land. As a boundary one of them is fluctuating, varying with the rise and fall of the tide; the other is practically fixed. Accordingly I am unable to treat 'sea' and 'sea beach' as synonymous or convertible terms. If they are not, then what does the boundary by the sea beach confer on If they are not, then what The ordinary rule is that the the defenders. thing by which a subject is bounded is excluded from the subject conveyed. It is not part of the subject conveyed, but is outside that subject. 30 Applying this rule, the defenders' property extends to the sea beach, not beyond it."

10

20

40

This decision was affirmed by the House of Lords in Musselburgh Real Estate Co. v. Musselburgh Magistrates(16).

In view of the authorities which I have cited the conclusions at which I have arrived are as follows. If in a conveyance the land is described as being bounded on the west by the "sea shore" or the "sea", it would mean that the grantor never contemplated that he had remaining after executing such a deed any land or rights in lands to the west of the lands conveyed, so that any land added to the sea shore by the gradual and imperceptible receding of the sea would be held to be an accretion

(1905) A.C.491 (16)

subsequent to the deed and accordingly to be land which becomes the property of those claiming under the grantee. If the term "sea beach" is used as the boundary on the west of the land such boundary would be a permanent boundary so that any accretion to the land would be Crown property. As I have already stated, the boundary in the present case was a right line boundary and it did not extend right up to the sea or the seashore.

10

20

30

40

I now come to the plaintiffs' alleged possessory title. In this connection they contend that they are entitled to rely on the prior possession of themselves and their predecessors in But what evidence is there of the prior possession of their predecessors in title? have stated earlier, the only evidence in this connection is that of the first plaintiff, which is not supported by any of the previous owners of the Her evidence is that the lots in question. alluvium was occupied mainly by fishermen. not see how she can claim personal knowledge of the fact that such fishermen paid any ground rent to the owners of the adjoining lands. The owners may well have passed over the land or used it for some other purposes, but I do not see how that could give them any possessory title. In Attorney-General v. Chambers (10) the turning of cattle upon alluvium by the proprietor of land not separated from it by any boundary, although without interruption, was held not to be an assertion of right so acquiesced in as to raise a presumption of title. The first plaintiff's evidence in this connection, as I have already stated, is that there was no fencing on the west side of Lot 275(1) and 275(3) when she bought them and that she enclosed the area right down to the sea only when she put up the fencing during the Emergency in or about the year 1952.

It is common ground that at least from the year 1949 the plaintiffs were in possession of the accretion to the two lots under a Temporary Occupation Licence from the Collector of Land Revenue, Butterworth. I do not believe the story of the first plaintiff as to the circumstances under which she came to apply for such Temporary Occupation Licences. In any event, in the final analysis I must hold that these Temporary Occupation Licences were issued to her at her request. She has stated in evidence that she looked after the

In the High Court of the Federation of Malaysia at Penang

Judgment of Mr. Justice Gill 19th February 1969

No. 8

(continued)

No. 8

Judgment of Mr. Justice Gill

19th February 1969

(continued)

two lots and did every thing in connection with them on her own behalf and on behalf of the other plaintiffs. If therefore she was in possession of the alluvium by virtue of the Temporary Occupation Licences from 1949 to 1954, it was on her own behalf and on behalf of the other plaintiffs. the circumstances I must hold that the Temporary Occupation Licences which she obtained were obtained on behalf of herself and the other plaintiffs. She had obviously no adverse possession in the case of the alluvium adjacent to Lot 275(1) before 1944 and in the case of alluvion adjacent to Lot 275(1) and Lot 275(3) prior to 1947. of the Temporary Occupation Licences which she obtained subsequently, she entered the allvion either as a trespasser or a licensee at will, and it is common ground that she was deprived of possession, rightly or wrongly, as from 1959.

10

20

30

40

The plaintiffs contend, on the authority of Esher v. Whitlock(17), that possession by itself gives a good title against all the world except some one having a better title to legal possession. do not see how the doctrine enunciated in that case helps the plaintiffs because in the present case the first defendants, apart from having put the plaintiffs out of possession in 1958, are claiming a better right to legal possession. The plaintiffs also rely upon the decision of the Privy Council in Perry v. Clissold (18), but that was a case in which the rightful owner, apart from being out of possession, was unknown. They further rely on Nicholls v. Ely Beet Sugar Factory (19) in which it was held that in an action of trespass a defendant cannot set up a jus tertii against a possessory Again, I do not see how that case helps the title. plaintiffs because the first defendants are not setting up any jus tertii.

The plaintiffs further contend that, assuming that evidence of possession is established, the onus of proving title shifts to the defendants. They contend that in any event a plaintiff in an action of ejectment is not deprived of the right to rely on his prior possession as against a mere wrongdoer because he put forward an imperfect title on account of some defect in proof. For this proposition

<sup>(17) (1865)</sup> L.R. 1 Q.B.1 (18) (1907) A.C. 73 (19) (1931) 2 Ch. 84

they rely on <u>Davison v. Gent</u> (20). I do not see how the first defendant in this case can be called a mere wrongdoer.

In the circumstances I must hold that the plaintiffs cannot succeed in their claim on the basis of their alleged, rather meagre, possessory title.

10

20

30

40

Finally, I come to the defence of estoppel, which in my opinion is fatal to the plaintiffs' case. It is one of the first principles of the law of estoppel, as applied to the relations between landlord and tenant, that a tenant is estopped from disputing the title of his landlord without first giving up possession to the landlord from whom he obtained possession in the first place. In other words, the tenancy estops the tenant while he is in possession as such. This is laid down in the first limb of section 116 of the Evidence Ordinance, 1950. It is common ground that a licensee is in the same position as a tenant.

The second limb of section 116 of the Evidence Ordinance says that "no person who came upon any immovable property by the licence of the person in possession thereof shall be permitted to deny that such person had a title to such possession at the time when such licence was given". The plaintif: The plaintiffs in the present case contend that they did not enter into possession by virtue of the Temporary Occupation Licence. They say that they were already in possession and they disputed the right of the first defendant to issue Temporary Occupation As I have already stated, I do not Licences at all. accept the first plaintiff's story as to the circumstances under which she says the licences were I have also previously referred to the plaintiff's evidence that she enclosed the area right down to the sea only when she put up fencing during the Emergency in or about the year 1952 and it is common ground that at least from the year 1949 and up to 1954 the plaintiffs were in possession of the accretion to the two lots under a Temporary Occupation Licence from the Collector of Land Revenue, Butterworth. If they entered upon the alluvium prior to that, it was either as trespassers or licensees at will. Having obtained a Temporary

In the High Court of the Federation of Malaysia at Penang

No. 8

Judgment of Mr. Justice Gill

19th February 1969

(continued)

(20) 1 H & N 744; (1857) 156 E.R. 1400

No. 8

Judgment of Mr. Justice Gill

19th February 1969

(continued)

Occupation Licence in respect of the alluvium, they are estopped from denying the title of the first defendant to such alluvium by reason of the second limb of section 116 of the Evidence Ordinance. A licensee cannot be permitted under that section to deny that the licensor had a title to the possession of the property at the time when the licence was given to him to enter, though there was no relationship of licensor and licensee subsisting between the parties during the period sued for: Dukhimoni Dasi v. Tulsi Charan(21).

Before concluding, I must go back to what I said at the commencement of my judgment, namely, that the four plaintiffs are no longer the owners of Lot 275(1). In this connection, the evidence of the first plaintiff is as follows: "I sold lot 275(1) to developers, I think, some time in January 1964. sold it to three persons who were in partnership. do not remember their names. The sale was with the authority of the other plaintiffs. There was agreement with the purchasers that the alluvion was excepted from the conveyance and I told them about this civil suit. I am not calling those purchasers as witnesses." None of the purchasers was in fact called to give evidence in support of what the first plaintiff said, nor did the plaintiffs produce a copy of the conveyance by which the lot was sold. In the absence of such evidence, I am not prepared to hold that the alluvion was excepted from the As the right to alluvion must depend conveyance. upon ownership of the adjoining land and as the plaintiffs are no longer the owners of Lot 275(1), it is not possible for the court to make the declaration which they have sought in relation to that lot.

For the reasons I have stated, the plaintiffs' claim must fail. It is, therefore, dismissed with costs on higher scale.

Kuala Lumpur, S.S. GILL
19th February, 1969

S.S. GILL
JUDGE HIGH COURT, MALAYA

Inche Graham Hill with Inche Ho for the plaintiffs Inche Ajaib Singh for the first defendant Inche L. Kandan for the second defendant Salinan yang di-akui benar

Sd. Illegible 1.3.69 Setia-usaha Kapada Hakim Mahkamah Persekutuan, Malaysia Kuala Lumpur

(21) (1912) Indian Cases 513

10

20

30

# No. 9 FORMAL JUDGMENT

## Before the Honourable Mr. Justice S.S. Gill

The 19th day of February 1969

In Open Court

This suit coming on for trial on the 8th, 9th, 10th and 11th July 1968 before this Court in the presence of Counsel for the Plaintiffs for the 1st Defendant and for the 2nd Defendant and Upon Reading the pleadings and Upon Hearing evidence adduced for the Plaintiffs for the 1st Defendant and for the 2nd Defendant and Upon Hearing Counsel as aforesaid

IT WAS ORDERED that this action should stand for judgment and this action standing for judgment this day in the presence of Counsel for the Plaintiffs for the 1st Defendant and for the 2nd Defendant

THIS COURT DOTH ORDER that the said action be and is hereby dismissed with costs to be taxed on the Higher Scale of the Second Schedule to the Rules of the Supreme Court 1957 and when taxed to be paid by the Plaintiffs to the 1st Defendant and the 2nd Defendant.

Given under my hand and the Seal of the Court this 19th day of February 1969.

By the Court

(L.S.) Sd. Abdul Kadir Senior Assistant Registrar. 21 APR 1969

Entered this 19th day of February 1969 No. 65/69.

In the High Court of the Federation of Malaysia at Penang

No. 9

Formal Judgment 19th February

1969

10

In the Federal Court of Malaysia

No.10 Notice of Appeal 14th March 1969

# No. 10 NOTICE OF APPEAL

IN THE FEDERAL COURT OF MALAYSIA (APPELLATE JURISDICTION) Civil Appeal No. of 1969

#### Between

- Beng Hong Oon alias Lim Beng Hong l. (Married woman)
- 2. Oon Guan Yong
- Oon Peh Tchin and 3.

4. Oon Peh Seng

Appellants

#### And

- The Government of the State of l. Penang and
- 2. The Central Electricity Board of the Federation of Malaya

Respondents

(In the matter of Penang High Court Civil Suit No. 118 of 1962

#### Between.

- Beng Hong Oon alias Lim Beng Hong l. (married woman)
- 2. Oon Guan Yong
- 3. Oon Peh Tchin and
- 4. Oon Peh Seng

Plaintiffs

#### And

The Government of the State of 1. Penang and

2. The Central Electricity Board of the Federation of Malaya

Defendants)

## NOTICE OF APPEAL

TAKE NOTICE that Beng Hong Ooon alias Lim Beng Hong, Oon Guan Yong, Oon Peh Tchin and Oon Peh Seng, 20

10

the Appellants above named being dissatisfied with the decision of the Honourable Mr. Justice Gill given at Kuala Lumpur on the 19th day of February 1969 appeal to the Federal Court against the whole of the said decision.

Dated this 14th day of March 1969.

Sd: Lim, Lim & Oon

Solicitors for the Appellants.

To:- The Chief Registrar,
The Federal Court,
The Law Courts,
Kuala Lumpur.

and to:- The Registrar,
The High Court in Malaya at Penang.

and to:- The Attorney-General,
for and on behalf of the Government of
the State of Penang,
Attorney-General's Chambers,
Kuala Lumpur.

20 and to:- The 2nd Defendants or their Solicitors, Messrs. Shearn, Delamore & Co., No. 2 Benteng, Kuala Lumpur.

The address for service for the Appellants is at No. 29 Church Street Penang, the office of Messrs. Lim, Lim & Oon, their solicitors.

Received this 14th day of March, 1969, Deposit of \$500/- lodged in Court this 14th day of March, 1969. Entered in the List of Civil Appeals this 14th day of March, 1969.

Sd. Abdul Kadir

(L.S.)
Senior Assistant Registrar.

Malaysia No.10

Court of

In the Federal

Notice of Appeal 14th March 1969

(continued)

30

In the Federal Court of Malaysia

# No. 11 AMENDED MEMORANDUM OF APPEAL

No.11

Amended Memorandum of Appeal

29th July 1969

Beng Hong Oon alias Lim Beng Hong (married woman), Oon Guan Yong, Oon Peh Tchin and Oon Peh Seng, the first, second, third and fourth Appellants respectively appeal to the Federal Court against the whole of the decision of the Honourable Mr. Justice Gill given at Kuala Lumpur on the 19th day of February 1969 on the following grounds:

- 1. That the learned Judge misdirected himself in 10 holding that the burden of proof was on the Plaintiffs to prove that the accretion in land had been gradual and imperceptible.
- 2. That in the absence of direct evidence of whether the accretion to the Plaintiffs' land had been 'gradual and imperceptible' or 'rapid and sudden' the learned Judge should have held that the accretion had been gradual and imperceptible and that the alluvion belonged to the Plaintiffs and not to the Defendants.

3. That the learned Judge was wrong in law in holding that the Temporary Occupation Licences from 1949 to 1954 signed by the first Plaintiff created an estoppel against the Plaintiffs by virtue of S.116(2) of the Evidence Ordinance 1950 because it was not possible to establish to which parts (if any) of the Plaintiffs' lands the said Licences related.

- 4. That the learned Judge was wrong in law and/or in fact in holding that :-
  - (i) there is for the reasons given in his judgment no discrepancy between the words of Indenture No. 4276 and Moniot's Survey Plan attached thereto;
  - (ii) the western boundary of the said Survey Plan was a right line boundary;
  - (iii) the term "sea beach" connotes a permanent boundary so that any accretion would be Crown property;
    - (iv) there was no evidence of the prior possession40 of the plaintiffs and their predecessors in title to support the plaintiffs possessory title
      - (v) the first defendant was not a wrong doer so as to bring into application the principal of Davison v Gent (I H N 744)

20

<u>(vi)</u>	the plaintiffs are est title of the first def alluvion;	opped from denying the endant to the	In the Federal Court of Malaysia	
	the alluvion was not e conveyance in January, was correct, in failin sale of Lot 275(1) too	1964, or, if this g to hold that no k place at that time;	No.11 Amended Memorandum of	
(viii)	the Court could not ma asked for because the longer the owners of L	plaintiffs are no	Appeal 29th July 1969	
<u>(ix)</u>	in disbelieving the evidence of the first (continued) plaintiff as to the circumstances under which she came to apply for Temporary Occupation Licences, there being no evidence to contradict her version of what happened.			
Dated this 29th day of July, 1969				
Lim, Lim & Oon				
Solicitors for the Appellants.				
To:-	The Chief Registrar, The Federal Court, The Law Courts, Kuala Lumpur.	Amended 11th day of August 1969 pursuant to Order of Federal Court dated 29th day		
and to:-	The Registrar, The High Court in Malaya at Penang.	of July 1969. A.W. Chief Registrar		
and to:-	The Attorney-General, for and on behalf of the Government of the State of Penang, Attorney General's Chakuala Lumpur.	Federal Court, Malaysia Kuala Lumpur mbers,		
and to:-	The 2nd Defendants or their Solicitors, Messrs. Shearn, Delamore & Co., No. 2 Benteng, Kuala Lumpur.			

The address for service for the Appellants is at No. 29 Church Street, Penang, the office of Messrs. Lim, Lim & Oon, their solicitors.

In the Federal Court of Malaysia

## No. 12

# NOTES OF ARGUMENT RECORDED BY AZMI, LORD PRESIDENT

No.12

Notes of Argument recorded by Azmi, Lord President Coram: Azmi, Lord President, Malaysia, Suffian, Federal Judge, Malaysia, Ali, Federal Judge, Malaysia.

Penang, 29th July, 1969.

29th July 1969

Graham Hill with Ahmad Ibrahim for Appellants Ajaib Singh for 1st Respondent, Kanda for 2nd Respondent.

Graham Hill: Motion for amendments.

All counsel have no objection

Azmi.

No objection from Respondents.

Azmi.

Amendments allowed.

Azmi.

Pages 30 - 36 replaced - become amendments to "Reply" allowed by Judge not included in the Record.

Azmi.

Issue - page 273 of 2nd Bundle -

Booklet "Your Land" para. 28

To decide whether land increased by sea belongs to Plaintiffs as owners of adjacent land or whether it belongs to State.

20

10

I submit my written submission.

(Counsel reads his written submission and explains as he goes on as follows:)

Page 2 : Claim.

Not disputed land descends to present owner properly.

Evidence of accretion:

(1) documentary - maps.

(2) Mrs. Oon's evidence page 3 of record. Assuming Mrs. Oon correct, occupation of lot and accretion to be treated as one.

Defence page 6 of Record.

Page 7 of Record.

Page 12 - para. 11.

Musselburgh's case.

p.431 - 1st column - last para.

Issue.

10

20

30

Judge confused in holding that burden on Plaintiffs to prove.

Therefore in <u>Musselburgh's</u> case what Court meant as to burden was to prove the facts in the first issue and not burden to prove that it had been formed by gradual accretion.

Evidence of accretion - page 45 of 1st Record of Appeal.

Page 46 - F.

No evidence from Defendants at all Mrs. Oon talking of 30 years of increase.

I submit irreconciliable to hold otherwise.

Presumption under S.114 Evidence Enactment.

If burden is on us we have discharged it.

Page 13 para. 3.

Page 146 of Part II - F & G.

Authority 14A - page 703 "523 - definition of sea-beach" = seashore.

Refer <u>Musselburgh Magistrates</u> case - Photostat page 243

page 250 - issue sets - left column up to high water mark.

In the Federal Court of Malaysia

No.12

Notes of Argument recorded by Azmi, Lord President 29th July 1969

(continued)

In the Federal 251 - left column Court of right column. Malaysia 252 Judge misconstrued Musselburgh. No.12 Sea shore = foreshore page 179 of submission. Notes of Argument Plaintiff's surveyor's evidence - page 48 recorded by of Record. Azmi, Lord Said this is natural feature boundary. President Defendants' surveyor said it might be either. 29th July 1969 Judge should not have dismissed Plaintiff's 10 (continued) witness. Boundary in grant must prevail i.e. means high water mark. Page 21 of written submission - I say plan and grant are at one. Page 22 of written submission - para. 4. Page 24 of written submission - Plaintiffs' possessory title. Primarily on question of burden of proof. Page 27 of written submission - defence of 20 estoppel. Reads page 27. Estoppel. Refers U.Po Shin - 1934 A.I.R.Rangoon 139 Photostat 23. I do not refer this case in my written submission. Headnote (a) page 143. Plaintiffs have been in possession long before T.O.L. - misinterpretation by some one in 30 the office. Page 28 of submission. Area.

Page 120 of Record. Page 121 of Record.

in our favour.

If Court is with me the judgment should be given

I say also that point was not in issue.

If not with me, Court has to accept what she said "I am owner of the alluvion".

Nothing I have said that appears to be contrary to the booklet given by Government.

I asked for declaration prayed for in the Statement of Claim.

Short Adjournment.

Azmi.

Counsel as before.

10 Ajaib 1st point page 273.

Singh. Government booklet - that is not clear. It was issued by Deputy Prime Minister on land. Here circumstances different.

We say Plaintiffs never had any title to the alluvion.

Plaintiff must prove her claim.

Sec. 101 onwards of Evidence Enactment.

Attorney-General v. Chambers 43 E.R.486 therefore the Attorney-General was the Plaintiff.

Sec.101 - 104 - up to Plaintiff to prove her case. It was for them to prove the accretion was slow and imperceptible. Plaintiff gave evidence - she said she saw land after Japanese occupation.

Judge - page 107 had considered all the evidence on behalf of the plaintiff. He came to conclusion: "Nor am I satisfied that the plaintiffs have produced sufficient evidence to establish gradual and imperceptible accretion."

Judge held not enough evidence.

2nd point - the question of original grant 1852 - western boundary - sea beach.

Page 80 of Record - A.-C.

I submit Judge rightly applied ruling in Musselburgh's case.

Refer page 112 of Record.

Page 114 of Record.

The question of estoppel.

Halsbury Vol.15 (3rd Edition) para. 402.

Para. 426 - "clear and no ambiguity".

In the Federal Court of Malaysia

No.12

Notes of Argument recorded by Azmi, Lord President

29th July 1969

(continued)

20

30

In the Federal Court of Malaysia

No.12

Notes of Argument recorded by Azmi, Lord President

29th July 1969

(continued)

Evidence of plaintiff page 56 G onwards.

Clear Mrs. Oon' applied for T.O.L.

To suggest Government invited Mrs. Oon to get the licences -

It was Mr. Teoh, her friend, who suggested.

If the land was hers it would not be necessary for her to apply for T.O.L.

1934 A.I.R. Rangoon - photostat 23 - "under a mistake and in ignorance of facts relating

10

(Ajaib distinguishes facts in the two cases).

Mrs. Oon eminent lawyer.

No pressure in suggestion by a friend.

It was voluntary act of her to apply for the T.O.L. - she had it up to 1949.

Refers evidence of 2 surveyors.

Judge accepted Kelly's survey in 1924 - boundary was fixed and subsequently subdivision made.

Sec.104 - Evidence - not for him to prove in negative.

20

Plaintiff has to prove it was a slow and imperceptible process. I submit Judge correctly with the view on "estoppel" and as to indenture of 1852.

Refer Part III of Record - plan 1.

Page 232 - "sea beach".

Government surveyor's evidence that it was a straight line boundary, which expressly excludes the fore shore.

Therefore Plaintiff had failed to prove its case Azmi.

Kandan: Page 62 of Vol.1 of Record.

Sec. 101, 102 of Evidence Enactment.

Sarkar page 877 - 11th Edition "Commentary"

Page 881 - "alluvion and diluvion"

Bottom "In a suit ....."

Photostat No. 22 - Maharajah Rejandra.

Page 431 - Plaintiff has to prove accretion.

1915 Vol. 26 I.C. 899

"Whether ....."

Trial Judge had advantage of watching the witness.

Estoppel: Dukhimoni Dasu v. Tulsi Charan 1912 I.C. 512 Vol. XIII.

"Certainty of Area" referred by Hill.

Halsbury Vol.15 para. 402

426 page 225.

Both paragraphs refer to representing in writing - nothing as to extent of the land.

Those paragraphs do not help Plaintiff.

No evidence as to area given in T.O.L. therefore presume whole alluvion.

Whole land "adjacent" to the lots therefore whole alluvion.

1924 I.C.(XIII) 544 - p.550

Sea Beach

Possessory Title - Mrs. Oon in 1938

Plaintiff 2 1952

(Hill: We are not claiming on basis of possessory title).

possessory title extinguished by T.O.L. in 1949.

U Po Shin 1934 A.I.R. Rangoon 139 page 143

Distinguished on facts from present case.

In the Federal Court of Malaysia

No.12

Notes of Argument recorded by Azmi, Lord President

29th July 1969

(continued)

20

30

Mrs. Oon - 271 275 In the Federal Court of Malaysia Page 58 of Record of Appeal - B 1 -"Having seen ...... No.12 Notes of No direct evidence of acreage of land in T.O.L. Argument but I submit it was in reference to whole recorded by accretion. Azmi, Lord President I submit Plaintiffs had failed to discharge their onus. See page 77 of 1st Record my 29th July 1969 argument in Court. 10 (continued) I ask appeal be dismissed. Azmi. Hill: I am not asking for foreshore - high water mark. Estoppel - real test - which is attitude of Plaintiffs - page 57 E. "I did not dispute Mr. Teoh's statement....." 1955 onwards she was disputing right of Government to issue T.O.Ls. - page 61 - D. She did not take notice when in 1955 told T.O.L. expired. 20 Page 244 - Mrs. Oon's letter to Government. I submit of 2 surveyors, one is definite and other doubtful. I suggest Court accept the 1st. Sec. 114(d) Evidence - Sarkar's notes. Defendants to prove estoppel - they failed to do so. Onus on defendant to show this ...... I say this is a case of normal accretion. I ask for order prayed in Statement of Claim.

C.A.V.

Azmi.

#### No. 13

## NOTES OF ARGUMENT RECORDED BY ALI, J.

## 29th July, 1969

Graham Hill (Dr. Ahmad Ibrahim with him) for appellents.

Ajaib Singh for respondent 1.

Kandan for respondent 2.

Hill puts in written submission.

Applies for leave to amend memorandum of 10 appeal.

Error in (1) for reasons given.

No objection by respondent for application.

Application granted in terms.

Refers to amended Reply - p.30 & 34 of Pt.1; amendment to reply put in - allowed to treat - effect vague in area - p.30 & 34 in Pt.1; 8A & 8 bundles and p.36 - now substituted by 'X'.

Only issue - p.273 of Pt.II para 28.

Hill - background picture given by trial judge correct. August 1959 State Government granted lease to 2nd defendant.

Refers to facts by the 1st respondent.

Evidence - (1) Documentary evidence - maps.

(2) Evidence of 1st respondent.

Refers to p.3 of submission. No reservation by any vendor.

Mrs. Oon in evidence.

Sec. 6 of the Conveyancing and Law of Property Ordinance.

In the Federal Court of Malaysia

No.13

Notes of Argument recorded by Ali, J.

29th July 1969

In the Federal Court of Malaysia Occupation of lot with accretion was one.

Refers to defence.

No.13

Turns to law on alluvion.

Notes of Argument recorded by Ali, J.

Hill supplies photostat copies of reports.

Even if there is a sea wall, there is still claim for accretion.

29th July 1969 (continued)

We say that sea beach means high water mark.

Musselburgh case does not apply.

Sec. 114 of Evidence Ordinance.

Refers to photostat No.22 - 1st paragrah

Evidence of accretion.

Refers to pages 45 to 46 - Evidence.

Refers to photostat 14A - 'sea beach' synonymous 'sea shore'.

### Chambers Case

p.427 and also 431.

House of Lords case has nothing to do with this case.

We never claimed the foreshore.

We say sea beach synonymous sea shore which was foreshore in high water mark.

Then refers to evidence on boundary line.

Evidence of plaintiffs' surveyor and defendants' surveyor.

No need to consider this if Court holds deed points the sea shore as the boundary.

Plans on specific area do not matter - can still have accretion.

Possessory title is relevant

30

. .

10

We are not pleading jus tertii.

Trial Judge wrong on evidence - onus on defendant.

## On Estoppel -

Area under T.O.L. Even if trial Judge right one cannot find estoppel as something not certain. Licensee cannot dispute title of the Licensor.

Appellant did not go on the land by T.O.L. 10 She is already there.

Estoppel applies during tenancy.

Mrs. Oon's explanation should be accepted.

Case on estoppel - Sec. 114.
Photstat No.23 Rangoon case (U Po Shin) Case.
Misinterpretation led Mrs. Oon to take T.O.L.

No evidence of T.O.L. - Estoppel to be effective must be certain.

# See Halsbury's

30

Finding by Trial Judge on sale of land - 20 not in issue - p.121 of Record Pt.I. Lot 275 (1) sold - alluvion exempted.

Ajaib Singh - Point not in issue. I think it should not be taken against my client.

Conclusion: I ask for declaration - ask for it to be made effective from the date of writ.

Adjourns for 10 minutes

Resumes hearing.

Ajaib Singh - for 1st respondent - addresses.

Replies - p.273 - Document not law.

Plaintiffs do not have and never had title to the alluvion.

In the Federal Court of Malaysia

No.13

Notes of Argument recorded by Ali, J.

29th July 1969 (continued)

In the Federal Court of Malaysia

No.13

Notes of Argument recorded by Ali, J.

29th July 1969 (continued)

It is for plaintiffs to prove claim.

Sec. 101 of Evidence Ordinance et seq.

We are not claiming the land.

Attorney-General v. Reeve.

Refers to p.80 - Yarborough's case.

Mellor v. Walmsley - (1905) 2 Ch. 164 - words "on the west bounded by the sea shore". Never used words "sea beach".

Reads judgment - p.111.

On question of estoppel.

Refers to <u>Helsbury</u>, 3rd Edn. Vol.15, p.402 & 426.

See p.57 of Pt.1.

Submits Trial Judge correct on estoppel and considering words of the deed.

Kandan in reply -

Refers to P.62 - I also take objection.

Refers to sec. 101, 102 & 103 of Evidence Ordinance.

Refers to Sarkar on Evidence - p.881 on alluvion.

Refers to (1915) I.C. Vol. 26, p. 899.

On Estoppel - refers to (1912) I.C. Vol.XIII, p.512 - Dukkhimoni Dasi v. Tulsi Charan - Photostat 'Y'.

Appellant deemed to have exercised right over area.

Lastly submits <u>Musselburgh</u> case strictly on point.

No proof 30 years possession.

30

50

Even if there is possessory title that was extinguished as from 1939.

Concludes - Issues : Burden of proof

Estoppel

Possessory title.

Hill - in reply -

10

I repeat I am not asking for foreshore - land up to beginning of foreshore.

Letter - p.244 of Pt. II.

Refers to Sarkar - sec. 114.

Judgment reserved.

(Intld.) ALI.

# No. 14

#### NOTES OF ARGUMENT RECORDED BY SUFFIAN F.J.

#### 29th July, 1969

In open court.

G.S. Hill (Dr. Ahmad Ibrahim with him) for appellants.

Ajaib Singh for respondent 1.

Kandan for respondent 2.

### 20 Hill addresses:

Leave to amend memorandum of appeal granted - by consent.

New pages 30 to 36A of Part 1 of record of appeal - instead of old pages 30 to 36. New pages were as amended with leave in lower court.

Issue is summed up at page 273 - Part II - question 28 - a booklet issued by Government.

In the Federal Court of Malaysia

No.13

Notes of Argument recorded by Ali, J.

29th July 1969 (continued)

In the Federal Court of Malaysia

No.14

Notes of Argument recorded by Suffian, F.J.

29th July 1969

Answer there is in plaintiffs' favour - but respondent 1 does not say that now.

(Hands in written submission)

No.14

Elaborates.

Notes of Argument recorded by Suffian FJ.

Claim summarised, written submission, p.2

Plaintiffs' title - respondents do not dispute how it descended.

29th July 1969 (continued)

What is disputed in construction of deed 4276.

The alluvium lies between western boundaries vested in plaintiffs and the sea - alluvium came into being by slow process.

Ajaib Singh for respondent 1 addresses:

I shall deal only with disputed matters.

Page 273 - that is not the law, but only a document issued by Deputy Prime Minister re land. Government is in no way trying to get out of it. It presupposes proper title along the shore and any accretion belongs to owner. But here we say plaintiff never had title to alluvium.

20

Plaintiff claims - under Evidence Ordinance, section 101 onwards, she has to prove her claim. Government is not making a claim that it belongs to Government because of sudden accretion as in A.G. v. Reed (1884) 1 T.L.R. 675. There A.G. was making a claim, not here.

Plaintiff gave evidence.

Page 107, judge considered plaintiff's evidence and concluded she had not proved her case.

Slow and imperceptible - does not mean sudden. Anyway judge found accretion not imperceptible.

Question of original grant of 1852. further conveyances since specify western boundary as sea beach (not seawall, sea, seashore, etc.)

10

I refer to my submission at page 80 to trial judge. In all of 4 cases cited by Hill "seabeach" not used - only in <u>Musselburgh</u> (1905) A.C.491 was it used. Refers to extracts from Musselburgh's judgment in Gill's judgment, page 111, line E2, 112, 114.

In the Federal Court of Malaysia

No.14

Notes of Argument recorded by Suffian F.J.

29th July, 1969 (continued)

# Estoppel

10

20

30

15 Halsbury, para.402, 426.

Teoh's visit was social, Teoh suggested plaintiff should apply for T.O.L. to get the title to the alluvium, page 36 (last para.). Not true it was Government who suggested plaintiff to apply for T.O.L. Plaintiff not an ordinary person but a lawyer of some experience.

1934 A.I.R. Rangoon 139 <u>U.Po Shin</u>. There plaintiff had possession before entering agreement - here no possession, so plaintiff estopped - she knew her rights - and yet she voluntarily applied for T.O.L., applications for T.O.L. are always in writing.

# Evidence of two surveyors

Government surveyor more qualified than Ayob. Judge accepted former's evidence.

Section 114, Evidence - plaintiff not expected to prove a negative but to prove her case that accretion was slow and imperceptible.

Plan at page 232 - western boundary given as sea-beach and a straight line. Government surveyor after seeing this was inclined to say it was a right line boundary and a natural feature boundary was rarely a straight line.

# Kandan for respondent 2 addresses:

Page 62, line B - I did object to amendment but did not ask for adjournment.

Four N.E.B. staff quarters on the alluvium. Not a power station.

Evidence Orainance - section 101. Plaintiff asserts a legal right and she must prove the imperceptibility of accretion.

Sections 102, 103, 104.

No.14

Sarkar, page 277, 11th edition; 881 (on alluvium).

Notes of Argument recorded by Suffian F.J. Illustration (b) to section 101 - alluvium was in our possession at time of the writ.

29th July 1969 (continued)

20 W.L.R. cited by Hill - (20) in his folder.

(1915) 26 Indian cases 899 (Xeroxed copy handed in) - headmote, 2nd para. - weight of evidence is not a question of law - trial judge rejected plaintiff's evidence. We had difficulty controverting plaintiff's evidence - no record - so plaintiff could say anything she liked.

Section 114, Evidence - presumption, If in 1938 (when plaintiff first came on the scene) there had been accretion, we can assume accretion in 1968. But it does not follow that if there was accretion in 1938 there had been accretion before that.

Sarkar, page 989.

20

10

A.G. v. Reed. There Crown claimed land and so Crown must prove. I have not found single case where onus is on defendant.

#### Estoppel

Dukhimoni Dasi 13 Indian Cases 512.

Indeterminate area of T.O.L. area - see 15 Halsbury, paras. 402, 426.

The area became 4 acres only after survey in 1958, not before.

The T.O.L. covered the whole land - see evidence, p.62, 63, 64Bl - I agree this is only an inference and that there was no direct evidence.

30

Even if area is unknown, if plaintiff had occupied the area, she is estopped. (1924) Vol. 13, Indian Cases 544, 550.

Sea beach. Musselburgh is the only authority we can find. Seabeach is not the same as sea, seashore, sealine, etc.

In the Federal Court of Malaysia

Possessory title. Plaintiffs have at most proved possession only since 1944 - ceme to the vicinity in 1938. (Hill says I do not claim possessory title as such, but it is relevant as to onus of proof).

No.14

Even if plaintiffs had possessory title, their title was extinguished when they applied for T.O.L. in 1939.

Notes of Argument recorded by Suffian F.J.

U. Po Shin (1934) A.I.R. Rangoon 139. There parties went in under mistake of fact. Here plaintiff knew what she was doing, she applied for T.O.L., she is a lawyer. There there was fraudulent misrepresentation, etc. - here no such thing.

29th July 1969 (continued)

Plaintiff's evidence on accretion. She lived on lot 271 - her evidence related to lot 271. As regards the other lots - she said accretion was similar to that for lot 271.

Page 58, line B2 - evidence on extent of law under T.O.L. No direct evidence of area but enough for inference that whole land was under T.O.L.

Page 77 F1 - pl. refer to my submission to trial judge.

## Hill replies:

I do not ask for foreshore.

I base my claim to area between top of the foreshore and my land - based on the original grant. I don't claim to low water mark. I claim to high water mark.

Estoppel. Plaintiff's evidence, page 57E - she asked for T.O.L. knowing that it was common for T.O.L. holder to be given grant of land concerned. Page 61 letter D - she disputed Government's right to issue T.O.L. since 1955. Letter p.244 June 1955 to C.L.R. Butterworth - she disputed this - 4 years before the last T.O.L. Kandan spoke about.

Not true Government surveyor more qualified than ours. Also our surveyor's evidence is more positive.

20

10

40

I don't dispute plaintiff had to prove her case - but I say that plaintiff having proved accretion slow and imperceptible, then it is presumed that earlier accretion was also slow and imperceptible.

No.14

Notes of Argument recorded by Suffian,FJ. Respondents must prove estoppel but have not. Plaintiff accepted T.O.L. only to ensure she would get tidy title to land.

29th July 1969 (continued)

Possessory title - if we can show we are in possession, then respondents must prove their title.

C.A.V.

#### No. 15

### JUDGMENT OF AZMI, LORD PRESIDENT

In the Federal Court of Malaysia

Coram: Azmi, Lord President, Malaysia, Suffian, Federal Judge Malaysia Ali, Federal Judge, Malaysia.

No.15

Judgment of Azmi, Lord President.

This is an appeal against the judgment of the High Court at George Town, Penang, dismissing the plaintiffs' claim for the following declaration:

9th February, 1970

- (1) (a) a declaration that the line of the medium high tide of the sea between the ordinary spring and neap tides from time to time constituting the westerly boundary of lot 275(3) and 275(1).
  - (b) a declaration that the first Plaintiff is entitled to the fee simple absolute in possession of that part of the Alluvium which lies along the westerly extremity of the said two lots and above the line of the medium high tide of the sea between ordinary spring and neap tides.
  - (c) In the alternative, a declaration that the first Plaintiff as the owner in fee simple in possession of the said

30

20

two lots is entitled to free and uninterrupted access to the sea over every part of such part of the Alluvion from every part of the said two lots.

In the Federal Court of Malaysia

(d) In the further alternative a declaration that as against the first and second Defendants the first Plaintiff is entitled to possession of that part of the Alluvion which lies along the westerly extremity of the said two lots and above the line of the medium high tide of the sea between ordinary

No.15

Judgment of Azmi, Lord President.

9th February 1970 (continued)

- (e) a mandatory injunction for the removal of the said fence and the said brick building erected on and any or whatever construction or constitution on lot 808.
- (f) vacant possession of all that part of lot 808 which adjoins the said two lots.

spring and neap tides.

- (g) Mesne profits from about the year 1958 until delivery of possession of all the Alluvion which adjoins the said two lots.
- (h) damages.

First plaintiff was the owner of lot 275(3) but first plaintiff and the other three plaintiffs are owners of lot 275(1).

The first defendant was the Government of the State of Penang and the second defendant was a body corporate incorporated by statute under the Electricity Ordinance 1949.

The said two lots are parts of a land originally alienated to a person named Forbes Scott Brown by Queen Victoria described in the grant.

"as being situated in the division of Bagan Bahroo in the District of Telok Ayer Tawar in Province Wellesley bounded and measuring as follows:

20

10

30

No.15

Judgment of Azmi, Lord President.

9th February 1970 (continued) East by East India Co. and Boontah Loosoo's grounds 4,935 feet.

### West by sea beach 4,067 feet.

North by road 1,904 feet.

South by Fakir and Che Mohamed's land 896 feet, agreeably to the plan indorsed thereon certified under the hand of Ian Moniet, Land Surveyor, estimated to contain an area of 94 square acres 3 sq. roods, 11 square poles together with appurtenances."

It is not necessary to refer to the various conveyances through which the plaintiffs finally became the owners of the said lots. It was the plaintiffs' case that since the date of the grant in 1852 a strip of dry land hereinafter referred to as the alluvion comprising an area of about 4 acres, has been formed by the action of the sea and now lies above the high water mark of ordinary tides along the westerly extremity of the said lots 275(1) and 275(3). They also alleged that the alluvion had increased gradually, slowly and imperceptibly and naturally, through the years and is still increasing in like manner.

The plaintiffs also alleged that they and their predecessors in title have for onwards 60 years planted and cultivated coconut trees on the alluvion and are and were at all naterial times together in possession thereof until they were wrongfully ousted from a part thereof by the defendants.

The plaintiffs contended that the line of medium high tide of the sea between the ordinary spring and neap tides from time to time constituted the westerly boundary of their said lands and that accordingly the plaintiffs were entitled to the fee simple absolute in possession of that part of the alluvion lying along the westerly extremity of lot 275(1) and that the first plaintiff was similarly entitled to that part of the alluvion lying along the westerly extremity of lot 275(3).

10

20

30

The first defendant in their defence admitted that a strip of dry land above the high water mark had been formed as alleged but made no admission as to the manner in which such alluvion was formed. It denied that the plaintiffs were ever in possession of or entitled to in fee simple in respect of the alluvion.

#### Further it maintained

- (a) that the land originally granted by the indenture of 1852 was of a specific area and about 94 a. 3 r. 11 p.,
- (b) that the westerly boundary of the said land as set out in the said indenture was fixed and determined and not removable.
- (c) that the ownership of the said two lots did not give the plaintiffs any right over the alluvion,
- (d) that the alluvion was the property of the first defendant,
- (e) that the plaintiffs having on their own accord and volition applied for temporary occupation licences (or T.O.L.) over the alluvion were estopped from denying the first defendant's title,
- (f) that the lease granted to the second defendant by the Governor of Penang was valid.

In its counter-claim it asked for an order removing certain fences constructed by the first plaintiff and damages for trespass.

The second defendant's case was substantially similar to that of the first defendant.

The learned Judge dismissed the claims.

Firstly he came to the view that the English doctrine of accretion is applicable to this case. The law as to accretion is set out by Halsbury Laws of England 3rd Edn. Vol.39 page 560 as follows:

In the Federal Court of Malaysia

No.15

Judgment of Azmi, Lord President.

9th February 1970 (continued)

20

10

No.15

Judgment of Azmi, Lord President.

9th February 1970 (continued) "Where tidal water recedes gradually and imperceptibly from the land, or land by alluvion or dereliction is added to the dry land or foreshore, so that it becomes situate above the high water mark of ordinary tides or above the low water mark, it belongs, if above the high water mark, to the owner of the dry land to which it is added, and, if above the low water mark to the owner of the foreshore."

(Rex v. Yarborough 1824 3 B. & C.91 affirmed sub nom Gifford v. Lord Yarborough 1828, 5 Bing.163 H.L.).

The learned Judge then went on to discuss the question of burden of proof and came to the conclusion that it is for the plaintiffs to prove their case.

From the evidence, it would appear that first plaintiff has been living since 1940 on her own land desscribed as lot 271(1) which is near to lots 275(3) and 275(1). The learned Judge referred to the evidence of the first plaintiff that in the two lots under dispute there was no fencing on the seaward side when she purchased them but there were houses built on the alluvion, two of which were occupied by the former owners. There were also other houses on the alluvion but she put fencing on the said two lots subsequently and enclosed the area right to the sea during the emergency period sometime in 1952. The learned Judge also referred to the fact that the plaintiffs were then in possession of a temporary occupation licence in respect of the alluvion. He was not satisfied that the plaintiffs had proved that the previous owners had been in possession of the alluvion adjoining the two lots in question. He was also not satisfied that the plaintiffs had produced sufficient evidence to establish that the alluvion had been caused gradually and imperceptibly, though he agreed that such accretion began a long time ago and that it was clearly indicated in the maps or plans published after the survey carried out in December 1924. He also came to the view that the word "sea-beach" is not the same as the word "sea" or "sea-shore" under the authority

10

20

30

of the judgment of McDonald L.J.C. in <u>Musselburgh</u> Magistrates v. <u>Musselburgh Real Estate Co.</u> (1) and therefore the term "sea-beach" connotes the permanent boundary with the result the doctrine of accretion would not apply. Then he referred to the question of possession and he came to the conclusion that he must also dismiss the plaintiffs' claim on this ground because the evidence was rather meagre.

10. On the question of estoppel he upheld the defence's contention under the second limb of sec. 116 of the Evidence Enactment that the plaintiffs were estopped from denying the first defendant's title by the fact that they had applied and obtained temporary occupation licences for the two said lots, on the authority of the Judgment in the case of <u>Dukhi Mohi Dasi v. Tulsi Charan</u> (2)

Before us it was argued firstly, that the learned judge was wrong in holding that the burden of proof was on the plaintiffs to prove that the accretion in land had been gradual and imperceptible authority of the judgment of the Lord Chancellor in the Attorney-General v. Chambers, Attorney-General v. Rees, (3) I have gone through that case very carefully and I am afraid I am unable to find anything in it which states that the burden is always on the Crown in a dispute of that kind that alluvion was caused suddenly. I am inclined to agree with the trial Judge's view that in this instant case the burden is on the plaintiffs to show that the alluvion had been caused gradually and imperceptibly.

But, however, I have come to a different conclusion as to the question whether the plaintiffs have discharged their burden that the alluvion had been formed gradually and imperceptibly. It would appear to me that the learned Judge dismissed the plaintiffs' contention on this question on the ground that there is no evidence as to whether the original accretion was sudden or gradual though he had accepted the first plaintiff's evidence that the

- (1) 1904 S.C.L.R. 247,252.
- (2) 1912 I.C. 513 (3) 1859 45 E.R. 22

20

30

In the Federal Court of Malaysia

No.15

Judgment of Azmi, Lord President.

9th February 1970 (continued)

No.15

Judgment of Azmi, Lord President.

9th February 1970 (Continued)

alluvion had increased since 1938 and that it had increased gradually and imperceptibly. question it is to be remembered that the defendants had merely in their pleadings denied the plaintiffs' allegation that the alluvion had been caused gradually and imperceptibly, and called upon the plaintiffs to prove it. However, since it cannot be disputed by the defendants that the alluvion since 1938 had been caused gradually and imperceptibly, it would be in my view, a fair inference of fact that it had been probably formed before 1938 in like manner. It is also a fair inference that had it been caused by some violent act of nature or man the first defendant, being the Government of the State, would have known and suggested so. the circumstances, I would therefore say the plaintiffs have discharged their burden and the trial judge should have come to the conclusion that the alluvion had been caused slowly, gradually and imperceptibly since the grant was made to Mr. Brown.

10

20

30

40

On the evidence before him the learned Judge rejected the plaintiffs' contention that they did not enter into possession of the alluvion by virtue of the temporary occupation licences as they were already in possession. The first plaintiff gave evidence as to the circumstances under which she said the licences were issued. According to her a clerk from the Land Office at Butterworth suggested to her that she applied for a temporary occupation licence and that unless she did that someone else might apply for it and then she would have someone squat in front of her and her coconut trees might be cut down. He also suggested to her that if she continued taking out the temporary occupation licence (which are issued annually) and continued to look after the land she could later on apply for a grant. In other words according to her, she applied for a temporary occupation licence, not because the land belonged to the Government but merely to prevent Government from giving permission to other people to squat on it. In my view the finding made by the learned Judge on this evidence should not be disturbed.

The learned Judge further found that the

plaintiffs went into occupation of the alluvion by fencing it in 1952 after they had obtained the Therefore, as licensees they could not licence. under the second limb of sec. 116 of the Evidence Ordinance deny that the first defendant had title to the possession of the land in question when the licences were given to them to enter and on the authority of the Indian case of Dukhimoni Dasi v. Tulsi Charan (supra) they cannot deny first defendant's title though there was no relationship of licensor or licensee subsisting between them during the period sued for. Jenkins C.J. in Dukhimoni Dasi's case did not appear to give reasons for the decision of the Court, because in reference to sec. 116 of the Evidence Act, he merely said this :-

In the Federal Court of Malaysia

No.15

Judgment of Azmi, Lord President.

9th February 1970 (continued)

"Having regard to section 116 of the Evidence Act the defendant cannot be permitted to deny that the plaintiff had a title to the possession of the land at a time when the licence was given to enter into possession."

But N.R. Chatterjea, J. however, in the course of the argument of the appeal said :-

> But in section 116 of the Evidence Act, there is no such expression as "during the continuance of the licence" as there is in the same section in the case of a tenant."

30 The headnote of the Indian Law Report reads as follows :-

> "A licensee cannot be permitted under section 116 of the Evidence Act to deny that the licensor had a title to the possession of the property at the time when the licence was given to him to enter, though there was no relationship of licensor and licensee subsisting between the parties during the period sued for."

The above summary was cited in Sarkar on Evidence (11th Ed. Vol.2 page 1123).

The learned Judge in the instant case has

20

10

apparently accepted the headnote of the report as laying down correctly the judgment of the Indian case.

No.15

Let us now turn to the corresponding law in England.

Judgment of Azmi, Lord President.

9th February 1970 (continued) The authorities which settled the English law are conveniently collected in Spencer Bower and Turner on "Estoppel by Representation" 2nd Ed. (1966) paragraph 173 at page 170. I need only cite the following sentences taken from that paragraph:-

10

"Generally speaking, not only any person who accepts a lease from another, but anyone who is let into possession or occupation by, or 'comes under' another, including a licensee, lodger, caretaker, servant and the like, by so doing acknowledges the title of that other to grant the right or licence by virtue of which he occupies the premises, and is accordingly estopped, so long as he remains in occupation, from controverting such title. But it must appear that the transaction is one of demise and nothing else and the party sought to be estopped must have his grant or receive his possession from the party raising the estoppel."

20

Charles J. in Tadman v. Henman (5) fully recognised the absence of any distinction between the case of a licensee and a tenant. In his judgment in that case at page 171 he said this:

30

"But upon a comparison of that case (Doe d Johnson v. Baytup 3 A. & E.188) with that of Doe d. Knight v. Smythe (4 A M & E.347), I have come to the conclusion that its principle has no application to the case before me. All that it decides is that a defendant in ejectment who has got into possession by the plaintiff's licence cannot turn round upon the plaintiff and say, 'I am in possession; if you want to turn me out, show your title'; but if he wishes to dispute the plaintiff's title to the land, must first give up possession to the plaintiff, from whom he obtained it.

40

(5) 1893 2 Q.B. 168

That case concedes that a tenant or licensee may always dispute his lessor's or licensor's title, provided he first gives up possession of the premises. But here, Mrs. Tadman had no possession of the premises to give up."

In the Federal Court of Malaysia

No.15

Judgment of Azmi, Lord President.

9th February 1970 (continued)

In other words in England estoppel inures only during the continuance of the licence. In the instant case the plaintiffs at the time when they brought this action were no longer in possession by virtue of the temporary occupation licence. In this connection my attention was drawn since the hearing of this appeal to the case and the judgment of the Privy Council in the Ceylonese case of Terrunanse v. Terrunanse. (6)

Their Lordships of the Privy Council had in that case occasion to consider the provision of sec. 116 of the Ceylonese Evidence Ordinance which in all respects corresponds to our own sec. 116. The question dealt by their Lordships in that case is different from that in the instant case but in my opinion, the following passage at page 1129 in their Lordships' judgment could be accepted as a general guidance to us when dealing with our Evidence Ordinance particularly with those provisions dealing with estoppel -

"The respondent concedes that he was a licensee of the land in dispute. His argument against the estoppel rests, as will appear, upon a narrow interpretation of the Ordinance. Section 116 is one of three sections that compose chapter X of the Ordinance, which is headed Estoppel. This chapter is a very condensed version of the English common law on estoppel in pais. Their Lordships consider that it must be interpreted, and if necessary expanded, in the light of the The Ordinance is one of a common law. number which follow the Indian Evidence Act, 1872. This Act, as is well known, was drawn up by Sir James Stephen. 1876 he reproduced it in substance for English lawyers in his Digest of the law of Evidence. The object of the Digest was to supply a concise code and not an elaborate treatise and so principles are briefly stated; but in his introduction to the first edition

(6) 1968 2 W.L.R.1125

10

20

30

No.15

Judgment of Azmi, Lord President.

9th February 1970 (continued)

Stephen said that it was 'intended to represent the existing law exactly as Section 116 of the it stands. Ordinance corresponds with article 112 of the Digest. It is therefore in their Lordships' opinion legitimate, when applying section 116, to consult and give effect to the English cases, even if they appear to go further than the language of the section; and specific authority for so doing is given by section 100 of the Ordinance which provides that whenever in a judicial proceeding a question of evidence arises not provided for by the Ordinance or by any other law in force in Ceylon, such question shall be determined in accordance with the English law of evidence for the time being."

I would, with respect, firstly adopt the words of their Lordships in reference to the present case and say that the learned High Court in India in the Dukhimoni Dasi's case had interpreted sec. 116 narrowly. We should, therefore, as exhorted by their Lordships, consult and give effect to English cases, and in the circumstances I would come to the view that a licensee is estopped from controverting the title of his licensor only so long as he remains in occupation but not after he has given up possession.

In view of my finding that the alluvion had been formed gradually and imperceptibly since Mr. Brown was given the grant of the land, there should be declarations prayed for in paragraphs (a) and (b) of Plaintiffs' claim. I would therefore allow the appeal with costs here and in the court below. The plaintiffs' deposit of \$500/- will be returned to them.

Kuala Lumpur, 9th February, 1970. Sgd. Azmi bin Haji Mohd.
LORD PRESIDENT,
MALAYSIA.

10

20

30

G. S. Hill, Dr. Ahmad Ibrahim, Oh Teik Aun for Appellants.

Solicitors: Lim, Lim & Oon, for Appellants.

Ajaib Singh Senior Federal Counsel for Respondent No.1.

V.L. Kandan for Respondent No.2.

Solicitors: Shearn Delamore & Co., for No.2

In the Federal Court of Malaysia

No.15

Judgment of Azmi, Lord President.

9th February 1970 (continued)

### No. 16

#### JUDGMENT OF ALI,F.J.

No.16

Judgment of Ali, EJ.

9th February 1970

In an action commenced in the High Court, Penang the appellants sued the Government of the State of Penang for declarations, the purpose of which was to establish rights of ownership over a piece of land about 4 acres in area. The Central Electricity Board was a necessary party by reason of the fact that a portion of the said land was leased to them by the State The appellants' claim is founded Government. on what is known as therule of accretions, a rule recognised as being part of the English This rule governs the question common law. of ownership of land formed by alluvial deposits from the sea. It is comprehensively discussed by Lord Hale, a great authority on the law of maritime increment, in his work "De Jure Maris et Brachiorum Éjusdem" (Hargrave Law Tract). It received judicial consideration in the leading case of Rex v. Yarborough (1) which went to the House of Lords under the name of Gifford v. Lord Yarborough.(2) Therule is peculiar not only to the conditions in England for it seems to have been applied to territories like Burma and some parts of Africa. In Gifford v. Lord Yarborough (supra) Lord Chief Justice Best said:

30

20

No.16

Judgment of Ali, F.J.

9th February 1970 (continued) "All the writers on the law of England agree in this: that as the King is lord of the sea that flows around our coasts, and also owner of all the land to which no individual has acquired a right by occupation and improvement, the soil that was once covered by the sea belongs to him.

But this right of the sovereign might, in particular places, or under circumstances, in all places near the sea, be transferred to certain of his subjects by law. A law giving such rights may be presumed from either a local or general custom, such custom being reasonable, and proved to have existed from time immemorial.

.....We think there is a custom by which lands from which the sea is gradually and imperceptibly removed by the alluvion of soil, becomes the property of the person to whose land it is attached, although it has been the fundus maris, and as such the property of the King".....

The universal applicability of the doctrine was recognised in <u>Hull and Selby Railway</u> (3) by Lord Abinger, O.B. who said:

".....The principle there established is not peculiar to this country, but obtains also in others, and is founded on the necessity which exists for some such rule of law, for the permanent protection and adjustment of property".....

In the Privy Council case of Lopez v. Muddun Mohun Thekoor (4) Lord Justice James said of the principle:

"This principle is one not merely of English law, not a principle peculiar to any system of Municipal law, but it is a principle founded in universal law and justice; that is to say, that whoever has land, whatever it is, whatever may be the accident to which it has been exposed, whether it be a Vineyard which is covered by lava or ashes from a Volcano, or a field covered by the Sea or by a River, the ground, the site, the property, remains in the original Owner."

10

20

30

In the instant case the learned trial Judge has said:

"The two Privy Council cases to which I have referred are sufficient authorities for the proposition that in the absence of local legislation to the contrary, and there is none in force in Penang, the English doctrine of accretion is applicable to this case. Im my opinion it is also applicable under the provisions of section 3(1) of the Civil Law Ordinance 1956, notwithstanding the provisions of section 6 of the same ordinance."

It is not in doubt, therefore, that the rule applies to Penang. I wish only to add that there is nothing in the provisions of the Crown Land Ordinance, S.S. Cap.113 and the Crown Lands Encroachment Ordinance, S.S. Cap.114, to suggest any intention to exclude this rule.

This rule of accretion, though explained or described in various ways in the relevant authorities cited, does not appear to have been formulated in any accepted form by the Courts in England. In Rex v. Yarborough (5) the Head Note describes it in these terms:

"Lands formed slowly, gradually and imperceptibly, by alluvion on the sea shore, belong, by general immemorial customs to the owner of the adjoining lands, and not to the Crown."

In a passage from his work "De Jure Maris", Lord Hale explains the rule in the following words:

"The increase per alluvionem is when the sea, by casting up sand and earth, doth by degrees increase the land, and shut itself out further than the ancient bounds went; and this is usual. The reason why this belongs to the Crown is because in truth the soil, where there is now dry land, was formerly part of the very fundus maris, and consequently belonged to the King. And indeed, if such alluvion be so insensible that it cannot be by any means found that the

In the Federal Court of Malaysia

No.16

Judgment of Ali, F.J.

9th February 1970 (continued)

20

10

sea was there, idem est non esse at non apparere; the land thus increased belongs as a perquisite to the owner of the land adjacent."

No.16

Judgment of Ali, F.J.

9th February, 1970 (continued) In his judgment the learned trial Judge also quoted a passage from Blackstone (Vol.2 page 262) which explains the rule thus:

"As to lands gained from the sea, either by alluvion, by the washing up of sand and earth, so as in time to make terra firma, or by dereliction, as when the sea shrinks back below the usual water mark; in these cases the law is held to be, that if this gain be by little and little, by small and imperceptible degrees, it shall go to the owner of the land adjoining. For de minimis non curat lex; and besides these owners being often losers by the breaking in of the sea, or at charges to keep it out, this possible gain is, therefor, a reciprocal consideration for such possible charge or loss; but if the alluvion or dereliction be so sudden and considerable, in this case it belongs to the King, for as the King is lord of the sea, and as owner of the soil while it is covered with water, it is but reasonable he should have the soil when the water has left it dry."

In Re Hull and Selby Railway (supra) Alderson B. stated the rule in these words:

".....Suppose the Crown, being the owner of the fore shore - that is, the space between high and low water mark - grants the adjoining soil to an individual and the water gradually recedes from the fore shore, no intermediate period of the change being perceptible; that case the right of the grantee of the Crown would go forward with the change. On the other hand, if the sea gradually covered the land so granted, the Crown would be the gainer of the land. The principle laid down by Lord Hale, that the party who suffers the loss shall be entitled also to the benefit, governs and decides the question. That which cannot be perceived in its progress is taken to be as if it never had existed at all."

10

20

30

It seems clear from the words of Lord Hale and Blackstone that, theoretically speaking, the minute particles of earth and sands or accretions, as they are sometimes described, originally belong to the Crown because they come from the soil under the sea. Under the rule thus explained, land formed by the accumulations of these accretions, slow, and gradual and unnoticed by the human eyes, belongs to the owner of the adjoining land. The reason for it is amplified by the words of Alderson B. in the case just referred to as underlined. These words have been cited with approval by Lord Chelmsford in Attorney-General v. Chambers (6) and also in Attorney-General v. Reeve. (7) There is, the There is, therefore a preponderance of authorities for the view that the manner of formation of alluvial land in order to attract the rule is a relevant The first matter for consideration. respondent, apparently aware of this, has taken up the point that in order to succeed in this claim the appellants must prove that the land they are claiming was formed in the manner stated in the rule. The point was taken up in paragraph 2 of the Amended Statement of Defence which is averred in these words:

"With regards to paragraph 10 of the Amended Statement of Claim, the First Defendant admits that a strip of dry land above high water mark (hereinafter referred to as "Alluvion") has been formed along the western extremity of Lots 275(1), and 275(3), but makes no admission as to the manner in

There is in this paragraph a clear admission that the land claimed is alluvial land and that it is now lying along side the western boundary of the appellants' lands. Quite clearly the State Government, the first respondent, knew that this land was alluvial land but was not in a position to say whether or not it was formed in the manner required by the rule. In the situation it was thought that in terms of the rule there was an onus on the appellants to prove that the land was formed slowly, gradually and imperceptibly. The learned trial Judge holding that there was such an onus concluded in these words:

which such alluvion was formed."

In the Federal Court of Malaysia

No.16

Judgment of Ali, F.J.

9th February 1970 (continued)

30

40

10

No.16

Judgment of Ali, F.J.

9th February 1970 (continued) ".....Quite clearly such accretion began a long time ago and it was clearly indicated in the maps or plans published after the survey carried out in December, 1924, but there is no evidence as to whether the original accretion was sudden or gradual. I do not think therefore that the Plaintiffs have proved their case as to accretion."

10

20

30

40

In my view as far as the owner of the adjoining land is concerned, it would be quite impossible for him to prove positively how the alluvial This is especially so in the land was formed. present case where ownerships of the adjoining lands have changed hands from time to time since 1880. To require the appellants to prove the manner of formation in order to bring the rule of accretion into operation is to impose on them The manner of such an intolerable burden. formation must always be a matter of assumption. The word "imperceptible" in the rule as explained by Lord Hale and Blackstone and also in the cases already referred to would be meaningless if there is such a thing as an onus of proving imperceptible increases of accretions. other hand, if the State Government in this case have claimed ownership of the alluvial land on the ground that it was formed suddenly or perceptibly, there must, of course, be the evidence to prove this in order to exclude the The Crown succeeded in rule of accretion. Attorney-General v. Reeve (supra) because there was such evidence. Lord Coleridge in that case said:

> ".....On the contrary, the witnesses, who had the best means of observing, are able by marks and measures to indicate what was This is clear from the evidence gained. given by John Henderson, late chief officer of the Coastguard at Lowestoft, and James Swan who lived there all his life, and has for the last 53 years been a harbour and gat pilot there. Henderson said that, shortly before the construction of the north pier there had been commenced, the beach above ordinary high-water mark immediately to the north of the pier began to advance, and the line or ordinary high-water mark to

recede, and that this advance of the beach and receding of the line of ordinary highwater mark could be plainly perceived from time to time as it went on; that when the wind was blowing strong from north-west to north, with a high tide, it was often visible from day to day; and that he had frequently noticed during the prevalence of such winds that the line or ordinary high-water mark receded some 10 or 12 feet in a single tide, leaving an accretion of sand and shingle many feet in depth over the highwater mark of the previous tide. evidence, too, was to the effect that the progress of the beach and receding of the line of ordinary high-water mark were visible from month to month, and at times even from day to day. This having been proved by the evidence, we accordingly give judgment for the Crown."

In the Federal Court of Malaysia

No.16

Judgment of Ali, F.J.

9th February 1970 (continued)

The distinction drawn by Best C.J. in Rex v. Yarborough (8) would assist in resolving the present difficulty. Best C.J. said:

"There is a great difference between land formed by alluvion and derelict land. Land formed by alluvion must become useful soil be degrees, too slow to be perceived. What is deposited by one tide will not be so transient as to be removed by the An embankment of a sufficient consistency and height to keep out the sea must be formed imperceptibly. sea frequently retires suddenly, and leaves a large space of land uncovered. When the authorities relative to these subjects are considered, this difference will be found to make a material difference in the law which applies to derelict lands, and to such as are formed by alluvion.

30

10

20

However, even if there was any requirement that the appellants had to discharge an onus of proof the evidence in the case seems to have clearly established that as early as 1924 accretions have been noticed and that these have accumulated to such an extent that when the action was instituted by the appellants, the alluvion formed has grown to a size of about 4 acres in area. The reasonable inference could only be

No.16

Judgment of Ali, F.J.

9th February 1970 (continued) that over a period of about 38 years the alluvion has slowly, gradually and imperceptibly increased. With respect, therefore, I am unable to agree with the conclusion of the learned trial Judge that the appellants' claim would fail on this ground.

The Penang State Government have also pleaded two matters in their pleadings to resist the appellants' claim. They are:

(a) that the original land comprising the two lots 275(1) and 275(3) was of a specific area;

and

(b) that its western boundary was fixed and determined and not removable.

But the authorities seem to be against the contention that the rule does not apply. As to (a), it is true that the original land as granted by Indenture 4276 was for an estimated area of 93 square acres 4 square roods and 11 square poles. That this does not exclude the rule seems clear from the decision in the Privy Council case of Attorney-General of Southern Nigeria v. John Holt & Co.(Liverpool) Ltd. (9) in which Lord Shaw of Dunfermline said:

"Upon the other hand, if accretions had been formed in the course of nature by the silting up of sand, gravel, and the like, and these accretions had been of the gradual character to be afterwards referred to, they would have been added to the land, notwithstanding the measurement in square yards or feet which the title contained."

The reason of this is not far to seek, and it is substantially to be found in that general convenience and security which lie at the root of the entire doctrine of accretion. To suppose that lands which, although of specific measurement in the title deeds, were de facto fronted and bounded by the sea were to be in the situation that their frontage to the sea was to disappear

10

20

30

by the action of nature to the effect of setting up a strip of land (it might be yards, feet, or inches) between the receded foreshore and the actual measured boundary of the adjoining lands, which strip was to be the property of the Crown, and was to have the effect of converting land so held into inland property, would be followed by grotesque and well-nigh impossible results, and violate the doctrine which is founded upon the general security of landholders and upon the general advantage."

In the Federal Court of Malaysia

No.16

Judgment of Ali, F.J.

9th February 1970 (continued)

As regards (b), except Attorney-General v.

Chambers (supra) and possibly Attorney-General
v. Reeve (supra), the weight of authorities
would seem to favour the view that regardless of
any clear line of demarkation the rule would apply.
The following words in the passage from Lord
Hale's treatise "De Jure Maris", already quoted
have given rise to a conflict of views:

".....And indeed, if such alluvion be so insensible that it cannot be by any means found that the sea was there, idem est non esse at non apparere; the land thus increased belongs as a perquisite to the owner of the land adjacent."

Dealing with this particular passage Lord Tenterden (Abbott, C.J.) in Rex v Yarborough (10) said:

".....And considering the word "imperceptible" in this issue, as connected with the words "slow and gradual", we think it must be understood as expressive only of the manner of the accretion, as the other words undoubtedly are, and as meaning imperceptible in its progress, not imperceptible after a long lapse of time."

But in Attorney-General v. Chambers (supra) Lord Chelmsford taking a different view said at page 28:

".....Lord Hale here clearly limits the law of gradual accretions to the cases where the boundaries of the seashore and adjoining land are so undistinguishable that it is

20

10

30

No.16

Judgment of Ali, F.J.

9th February 1970 (continued) impossible to discover the slow and gradual changes which are from time to time accruing, and when at the end of a long period it is evident that there has been a considerable gain from the shore, yet the exact amount of it, from the want of some mark of the original boundary line, cannot be determined. But where the limites are clear and defined, and the exact space between these limits and the new high water line can be clearly shown, although from day to day or even from week to week the progress of the accretion is not discernible, why should a rule be applied which is grounded upon a reason which has no existence in the particular case?"

In 1929 Romer, J. referring to this conflict of views, in Brighton and Hove General Gas Co. v. Hove Bungalows Ltd. (11) said:

".....But the attention of Lord Chelmsford had not been called to the fact that the case of Rex v. Lord Yarborough (1) had been to the House of Lords under the name of Gifford v. Lord Yarborough (2) and had there been affirmed. In that case the land gradually left dry by the action of the sea abutted upon land of which the former boundary was well-known and readily ascertainable, for that boundary was a It was nevertheless held that sea wall. the general law of accretion applied. The observations of Lord Tenterden therefore were not merely dicta, but went to the root of his decision, and that decision having been affirmed in the House of Lords, I am, I apprehend, bound by the statement of law enunciated by him, and am not at liberty to give effect to the views expressed by Lord Chelmsford in the passage that I have read, even if those views commended themselves to my mind."

Following Romer, J., Sir George Lowndes, delivering the judgment in the Privy Council case of Secretary of State for India in Council v. Foucar & Co.Ltd.(12) said:

"In their Lordships' opinion, these cases

10

20

30

were rightly decided, and they think that the general principle of accretion applies even where the former boundaries of the land on the water front were known or capable of ascertainment. On the assumption, therefore, that this was the position by reference to the plans in evidence in the present case, they are unable to hold that this excludes the application of the doctrine."

In the Federal Court of Malaysia

No.16

Judgement of Ali, F.J.

9th February 1970 (continued)

The learned trial Judge in this case has not considered this contention by the Respondent but it seems clear from his judgment that upon the authorities cited the contention would in any case fail.

One of the main questions considered by the trial Court relates to estoppel. This was raised by Penang State Government on the ground that the appellants have on their own accord and volition applied for temporary occupation licences over the alluvion. The contention was that the appellants are estopped in terms of section 116 of the Evidence Ordinance from denying the Penang State Government's title thereto. The learned trial Judge has concluded that this defence was fatal to the appellants' case. Section 116 reads as follows:

"116. No tenant of immovable property, or person claiming through such tenant, shall during the continuance of the tenancy be permitted to deny that the Landlord of such tenant had at the beginning of the tenancy a title to such immovable property; and no person who came upon any immovable property by the licence of the person in possession thereof shall be permitted to deny that such person had a title to such possession at the time when such licence was given."

In this case we are only concerned with the second limb of the section. So far as estoppel was based on the issues of temporary occupation licences by the State Government to the appellants the fact that the appellants had been so issued with these licences since 1949 was indisputable. They obtained these licences to enable them to collect fruits from the alluvion. They never physically lived on the alluvion. After 1957 or 1958 they were, according

20

10

30

No.16

Judgment of Ali, F.J.

9th February 1970 (continued) to the evidence, no longer issued with the The Land Officer giving evidence for the defence has testified to the effect that as far as he was able to make out from the official records no temporary occupation licences were issued to the appellants after 1958. lease granted by the Penang State Government to the Central Electricity Board, the second respondent, clearly suggests that the Board had gone into occupation of part of the alluvion, described as lot 808, sometime in December, 1957. At all events it was abundantly clear that when this action was instituted in 1962, the appellants were no longer in occupation or possession of the This, in my judgment, is sufficient alluvion. ground for saying that section 116 cannot apply. In some textbooks on Evidence, the estoppel in section 116 is treated as an estoppel by It operates to prevent a tenant or a contract. licensee from denying title because under a contract with a landlord or with a licensor there is implied an acknowledgment by such tenant or licensee of the landlord's or licensor's title. This acknowledgment of title is presumed to have led the landlord or the licensor to act to his detriment by giving up possession to the tenant or the licensee who, therefore, as long as he is still in possession, is estopped from denying the landlord's or licensor's title. This rule of estoppel also applies in England. passage from Foa's General Law of Landlord and Tenant, 8th Edition, would seem to support the view that section 116 of the Evidence Ordinance cannot apply to this case. At page 471 Foa's Book, the passage reads:

> "So long as he retains possession, a tenant cannot dispute the title of the person who gave him that possession."

On the facts of the present case alone, I would respectfully disagree with the conclusion of the learned trial Judge that the appellants' claim can be defeated by estoppel. I would also go further to say this. So far as the rule of estoppel in section 116 is a rule of evidence, it is clearly designed to protect the lnadlord or the licensor from being defeated in his claim for possession of immovable property merely on the ground that he has no title or if he has

10

20

30

title it is defective. In the ordinary way, section 116 is sometimes invoked by the plaintiff in an action for possession for non-payment of rents or for such similar breaches of contract. In the present case, we have the position in reverse where a defendant in an action is pleading estoppel. While this may not in itself be objectionable in law, it does appear somewhat odd. It is odd because we are not here concerned with We are concerned with a a claim of possession. claim for a declaration as to the right of ownership over an alluvion. The appellants are not denying anybody's title because title has yet to be determined. It is true that they have on their own accord and volition applied for temporary occupation licences. But these licences, as we all know, are licences issued under statutory powers and are issued in respect of Crown lands to enable the licences to make a limited use of such lands. The licence has to be applied for and, if granted, a certain prescribed fee is charged. A person applies for a temporary occupation licence simply because he recognises the authority of the Government over the Such recognition of Government Crown lands. authority cannot be placed on the same footing as an acknowledgment of title. In most cases the subjects are not in a position to know whether a particular piece of land is or is not Crown land. In this country including the State of Penang titles to land can only be ascertained from the Register of Such lands are described as alienated lands, i.e. land alienated by the Crown. lands are usually those which have not been alienated and are nowhere to be found on the In that sense it would be a Register of Titles. misuse of the English Language to say that the appellants are denying the Government title to The truth, as it seems to me, is that the appellants have applied for temporary occupation licence because that was the only way in which they could prevent the land from being given on a The first appellant licence to some other persons. may be a lawyer by profession but she could not be certain of her rights to the alluvion unless that is acknowledged by the State Government. exchanges of correspondence it would seem that since 1955, she had challenged the State Government's right to the alluvion. Her claim was disputed. It was only then that the appellants decided to come

10

20

30

40

In the Federal Court of Malaysia

No.16

Judgment of Ali, F.J.

9th February 1970 (continued)

No.16

Judgment of Ali, F.J.

9th February 1970 (continued)

to the Court for a declaration. Strictly speaking, therefore, the appellants are not in any way disputing title and there is, therefore, no ground for invoking section 116 against them. In many of the cases of alluvion cited to the Court, only one seems to have been concerned with the question of estoppel. Although the facts giving rise to the plea of estoppel are not fully set out it would appear the Court was not impressed by the defence contention. course referring to the Privy Council case of Secretary of State for India in Council v. Foucar & Co.Ltd. (13) Sir George Lowndes delivering the judgment of the Privy Council said:

> "It only remains to deal with the suggestion of estoppel based on the fact that some of the earlier grantees acquiesced in fresh grants being made by the Government of lands which they might, on the basis of this judgment, have claimed for themselves Their Lordships fail to as accretions. understand how any case of estoppel can be sustained against the respondents. Nothing is known as to the circumstances under which these fresh grants were made. The grantees may not have desired the additional lands: they may even have regarded a new holder, settled between them and the chances of the river, as an additional security to their own holdings; they may have been, and probably were, altogether ignorant of their rights, or unwilling to spend money in litigating with Government if they did know of them. But in any case the accretions were totally different from those now claimed by the respondents, and the non-claimer by them, cannot, in their Lordships' opinion, have any adverse effect upon the rights now claimed by the respondents."

Therefore, for a number of reasons already stated I cannot agree with the trial Court's finding that estoppel is fatal to the appellants' claim.

One minor question raised by the appellants in this appeal was the observation made by the learned trial Judge in respect of the sale of

10

20

30

Lot 275(1). He s Lordship was of the view that this sale would, in any case, prevent the Court from making a declaration of ownership in respect of the alluvion adjoining that land. I cannot foresee any difficulty in this for any such declaration, if made, would benefit the owner of the adjoining land, whoever he might be. I would, therefore, be beneficial to the purchaser of the lot unless reservation excluding the alluvion is made in the conveyance. Whether or not there is evidence of such a reservation would be a matter between the vendor and the purchaser. Until a dispute arises between them, I do not think it necessary for this Court to consider it.

In the Federal Court of Malaysia

No.16

Judgment of Ali, F.J.

9th February 1970 (continued)

Up to now, so far as is necessary for the determination of this appeal, I have dealt with questions raised in the defence pleadings and have arrived at conclusions different from those of the trial Court. In that context, I would, therefore, allow this appeal to the extent that the appellants are entitled to declarations in terms of paragraph 20(I)(b) and paragraph 20(1)(d) of the Further Amended Statement of Claim.

The appellants have also asked for other declarations, one of which is in these terms:

"that the line of the medium high tide of the sea between the ordinary spring and neap tides from time to time constitutes the westerly boundary of the two lots under consideration."

(Paragraph 20(1)(a) and Paragraph 20(2)(a)).

In so asking they are apparently of the view that for the rule of accretions to operate there must be established that the western boundary of their lands, at the time of the original grant in 1852, and in fact the sea or the sea-shore; or to put in the words of Alderson B. in Re Hull and Selby Railway (supra) "the space between the high and low water mark". A considerable amount of documentary evidence and lengthy arguments were addressed to the trial Court on this question. Volumes of documentary evidence in this case relate to conveyances and maps, some of which, if not all, were for the purpose of showing that lots 275(1) and

20

10

30

No.16

Judgment of Ali, F.J.

9th February 1970 (continued)

275(3) owned by the appellants form part of a larger area of land originally granted in 1852 and that the western boundary of the two lots mentioned are the same as that described for the larger area in the original Indenture 4276. Whether or not the western boundary was or was not the sea or the sea-shore is undoubtedly a question of fact which could only be established by evidence. The appellants have relied on the evidence of an experienced surveyor who, upon examining the plans and survey maps, have expressed the view that the western boundary was in fact a natural feature boundary, which means Another qualified Government surveyor was called by the Penang State Government and he was inclined to the view that the western boundary was a straight-line boundary, i.e.: a boundary having permanent markers on the ground, thereby suggesting a clear line of demarkation separating the appellants' lands from the sea. Either way, the evidence was far from being conclusive and the learned trial Judge probably had this in mind when he said this :-

> "Whatever view I take of the evidence given by the surveyors, it is the construction of the words used in the original Indenture which is more important, and in this connection it is the meaning of the term "sea-beach" which must decide the issue."

Apart from the surveyors' opinion and the evidence of the surveyor maps or plans and Government Gazette notifications in which the word "sea" is used to describe the boundary, no other witness was called or was available to testify to the fact that the western boundary was the In terms stated, the fact to be proved has not, therefore, been proved conclusively by evidence. But then it was so assumed at the trial that this fact could be established by construing the words of description "sea beach" in the original Indenture 4276. The learned trial Judge, construing these words to mean something quite different from the sea, concluded as follows:

"In view of the authorities which I have cited the conclusions at which I have

10

20

30

arrived are as follows. If in a conveyance the land is described as being bounded on the west by the "sea shore" or the "sea", it would mean that the granter never contemplated that he had remaining after executing such a deed any land or rights in lands to the west of the lands conveyed, so that any land added to the sea shore by the gradual and imperceptible receding of the sea would be held to be an accretion subsequent to the deed and accordingly to be land which becomes the property of those claiming If the term "sea under the grantee, If the term "sea beach" is used, as the boundary on the west of the land such boundary would be a permonent boundary so that any accretion to the land would be Crown property."

In the Federal Court of Malaysia

No.16

Ludgment of Ali, F.J.

9th February 1970 (continued)

20

10

30

40

As can be expected the construction of the words could only lead the Court to the conclusion as to the grantor's intention in using those words. It did not, however, prove that the western boundary was in fact the sea. The words of the judgment would appear to suggest that the learned trial Judge was inclined to the view taken by the Lord Chelmsford in Attorney-General v. Chambers (supra) which, as I have earlier stated was not followed in Brighton Hove General Gas Co. v.

Hove Bungalows (supra); and Secretary of State
for India in Council v. Foucar & Co.Ltd. (supra).

In construing the words "sea beach" as he did, the
learned trial Judge found support mainly from the words of Macdonald L.J.C. and Lord Trayner in Musselburgh Magistrates v. Musselburgh Real Estates Co.(14) In that case the words "sea beach" fell to be construed clearly because the Court was considering the effect of a statutory provision in relation to an area over which the Habour Commissioners claimed to have the statutory right of control. The bone of contention was that the Commissioners have no such right as the area belongs to the owner of adjacent land who relied on the words "sea beach" used in his Title Deed to support his contention. When this decision of the Court of Appeal was before the House of Lords the line of approach adopted was completely different as the House was of the view that the issue turned solely on the construction of the statutory The meaning of the provision under consideration.

No.16

Judgment of Ali, F.J.

9th February 1970 (continued)

words "sea beach" was not at all discussed by the House. In the instant case, the trial Court was not concerned with the construction of a statutory Nor was it concerned with provision. the intention of the grantor of the original The appellants wanted to show that the western boundary was in fact the sea or sea-The simple truth is that they could shore. not prove that fact by evidence. Construing the words of the Indenture was not going to help in any way for the grantor's intention what the western boundary should be might very well be different from what it in fact was. case, I fail to understand why it should be necessary to prove this fact or to put it differently why the appellants should want a declaration that the western boundary was the The rule of accretion, as I understand it, following decisions in <u>Rex v. Yarborough</u> (supra), <u>Brighton Hove General Gas Co. v. Hove</u> Bungalows (supra) and Secretary of State for India in Council v. Foucar & Co.Ltd. (supra) does not seem to require such fact to be proved. Accretions must come from the sea and alluvion formed, therefore, can only attach itself to land having seaward boundary, that is land abutting or fronting the sea. If it does not so attach the owner of the adjoining land would have no ground to say that the alluvion If it does, then has been added to his land. quite clearly the seaward boundary must have been so close to the sea that it was possible for it to be reached by accretions washed up by In such a case the rule would the sea. operate regardless of any clear line of demarkation such as permanent boundary marks to separate the subject's land from the sea. On this view of the question I do not propose to discuss the authorities relating to the meaning of the words "sea beach".

10

20

30

40

Another point raised by the appellants relates to possessory title or adverse possession. I would regard this as an alternative basis on which ownership to the alluvion is claimed. As between subject and subject it is not unusual for a claim on this basis to arise. It would arise when a person in long possession claims better title to land as against the legal

(see Megarry and Wade on the Law of Real Property, 3rd Edition, pages 997-1000). and adverse possession pre-supposes lawful So far as this is an action between the Crown and the subject the land in dispute must necessarily be assumed to be Crown land. appellants' possession of the Crown land would be unlawful unless otherwise licensed. Their prior possession of the alluvion, was, therefore, unlawful. So was the prior possession of their predecessors in title. I have mentioned this to illustrate the fallacy of the contention that an alluvion can be claimed on the ground of adverse possession or posses ory title. I realise, of course, that the claim was rejected by the trial Court on different ground. Even if the learned trial Judge was wrong in rejecting the evidence of the first appellant relating to prior possession he was right in rejecting the claim. So far as the claim involves accretions or alluvion the appellants' case must stand or fall by this rule of accretions. Fortunately for them the rule must, in the circumstances of this case, operate in their favour.

In the Federal Court of Malaysia

No.16

Judgment of Ali, F.J.

9th February 1970 (continued)

Before concluding, I must say a few words on the respondents' counter-claim which does not appear to have been considered by the trial Court. respondents having succeeded on the main claim have not thought it necessary to ask for an order. either from the trial Court or from this Court. I should be content to assume that it was abandoned. At any rate, I would have dismissed it.

I. would allow this appeal with costs here and below.

> Sd. (ALI BIN HASSAN) Judge, Federal Court, Malaysia.

Delivered at Kuala Lumpur on 9th February, 1970.

### Authorities cited:

(1)

10

20

30

40

3 B & C.91 5 Bing 163; 130 E.R.1023 5 M & W. 328, 332; 151 E.R.139, 140.

In the Federal Court of Malaysia  No.16  Judgment of Ali, F.J.  9th February 1970 (continued)	(4) XIII Moore Ind. App. 466, 473; 20 E.R. 625, 627. (5) 1 Dow & Clark 178; 6 E.R. 491. (6) 4 DEG & J.55; 45 E.R. 22. (7) (1884-85) 1 T.L.R. 675, 678. (8) 11 Bligh N S.147, 4 E.R. 1087, 1091. (9) (1915) A.C. 599, 612. (10) 107 E.R. 674 (3 B & C.91) (11) (1924) 1 Ch. 372, 392. (12) (1934) 50 T.L.R. 241; 243. (13) L.R. Ind. App. Vol. LXI. 1938-34 p. 28; (1934) 50 T.L.R. 241, 243. (14) (1904) Sc. L.R. 247.  Counsel:	10
	G.S.Hill, Dr. Ahmad Ibrahim, Oh Teik Aun for appellants.	
	Solicitors: Lim, Lim & Oon for Appellants.	
	Ajaib Singh, Senior Federal Counsel for Respondent No.1.	
	V.L. Kandan for Respondent No.2	
	Solicitors: Shearn & Delamore & Co. for Respondent No.2.	20
No.17	No. 17	
Judgment of Suffian, F.J.	JUDGMENT OF SUFFLAN, F.J.	
9th February 1970	I have had the advantage of reading my Lord President's judgment, and with respect I concur with his conclusion and reasons.	
	Delivered at Kuala Lumpur, (M.SUFFIAN) on 9th February, 1970. FEDERAL JUDGE, MALAYSIA.	40
	Salinan yang di-akui benar. Certified true copy	
	Secretary to Judge, Federal Court, Malaysia, Kuala Lumpur. 19.8.1970.	

#### No. 18

#### ORDER OF FEDERAL COURT

Malaysia

Court of

No.18

In the Federal

Order of Federal Court

9th February 1970

Coram: AZMI, LORD PRESIDENT, FEDERAL COURT, MALAYSIA.

SUFFIAN, JUDGE, FEDERAL COURT, MALAYSIA.

ALI, JUDGE, FEDERAL COURT, MALAYSIA.

#### IN OPEN COURT

#### THIS 9TH DAY OF FEBRUARY, 1970

# ORDER

10 THIS APPEAL coming on for hearing on the 29th day of July 1969 in the presence of Mr. G. Starforth Hill (Dr. Ahmad Thrahaim and Mr. Oh Teik Aun with him) of Counsel for the Appellants abovenamed and Mr. Ajaib Singh, Senior Federal Counsel for the First Respondent abovenamed and Mr. V.L. Kandan of Counsel for the Second Respondent above-AND UPON READING the Record of Appeal herein AND UPON HEARING what was alleged by Counsel for the Appellants for the First Respondent and for 20 the Second Respondent as aforesaid IT WAS ORDERED that this Appeal do stand adjourned for Judgment AND the same coming on for judgment this day in the presence of Mr. K.A. Menon Counsel for the Appellants and Mr. K. Somasundram, Senior Federal Counsel for the First Respondent and Mr. V.L. Kandan of Counsel for the Second Respondent ORDERED that this Appeal be and is hereby allowed AND THIS COURT DOTH DECLARE

(i) that as at the date of the Writ herein, namely, the 17th day of April, 1962, the line of the medium high tide of the sea between the ordinary spring and neap tides from time to time constituted the westerly boundary of lot 275(3) Mukin 14 Province Wellesley North and of what was then known as lot 275(1) Mukim 14 Province Wellesley North which said lots accordingly include that

In the Federal Court of Malaysia

No.18

Order of Federal Court

9th February 1970 (continued) portion thereof now known as lot 808 Mukim XIV of the Northern District of Province Wellesley (hereinafter called lot 808) and the Alluvion thereto;

(ii) that the First Appellant is entitled to the fee simple absolute in possession of that part of the Alluvion (including the portion thereof comprised in part of lot 808) which lies along the westerly extremity of the said lot 275(3) and above the line of the medium high tide of the sea between ordinary spring and neap tides:

(iii) that the First, Second, Third and Fourth Appellants are together entitled in equal undivided shares to the fee simple absolute in possession of that part of the Alluvion (including the portion thereof comprised in part of lot 808) which lies along the westerly extremity of what was then known as lot 275(1) and above the line of medium high tide of the sea between the ordinary spring and neap tides;

(iv) that the Indenture of Lease dated 12th August, 1959, under the hand of His Excellency the Governor of Penang (registered at the Land Office, Butterworth as No.831 of 1959) purporting to demise the portion of the said Alluvion known as lot 808 and estimated to contain an area of 119,287 sq. ft. for a term of 33 years to the Second Respondent is to the extent that the said lot 808 is comprised in the Alluvion aforesaid void and of no effect.

#### AND IT IS FURTHER ORDERED

(i) that all entries relating to the said Indenture of Lease dated 12th August, 1959 (registered No.831 of 1959) in favour of the Second Respondent in the register or any book or index kept at the Land Office, Butterworth, or at the office of the Commissioner of Land Titles Penang or such other appropriate registering authority be and are hereby cancelled;

(ii) that the said Indenture of Lease dated 12th August, 1959 (registered No.831 of 1959)

10

20

30

in favour of the second Respondent be produced by the Second Respondent to the Commissioner of Land Titles Penang or such other appropriate registering authority for the purpose of cancellation;

(iii) that the said Commissioner of Land Titles Penans or such other appropriate registering authority be and is hereby directed to do all such things as may be necessary to give effect to these orders;

10

30

40

- (iv) that the First and Second Respondents do forthwith remove the fences and brick buildings erected on and any or whatever construction or constitution on that part of the Alluvion aforesaid comprised in lot 808;
- (v) that the first and Second Respondents do give up vacant possession of that part of the Alluvion aforesaid comprised in lot 808;
- (vi) that the First and Second Respondents do pay mesne profits from the year 1958 until delivery of possession of all the Alluvion aforesaid;

(vii) that an enquiry be held by the Senior Assistant Registrar of the High Court at Penang as to the amount of the damages suffered by the Appellants and as to the amount of mesne profits payable hereunder by the Respondents or either of them such amounts when found to be paid by the First and Second Respondents to the Appellants;

AND IT IS ORDERED that the costs of this appeal and of the proceedings in Court below be taxed on the higher scale and be paid by the First and Second Respondents to the Appellants.

AND IT IS LASTLY ORDERED that the sum of \$500/-deposited in Court by the Appellants as security for the costs of this appeal be refunded to the Appellants.

GIVEN under my hand and the Seal of the Court this 9th day of February 1970.

Sgd. CHIEF REGISTRAR FEDERAL COURT, MALAYSIA In the Federal Court of Malaysia

No.18

Order of Federal Court

9th February 1970 (continued) In the Federal Court of Malaysia

### No. 19

No.19

# ORDER GRANTING FINAL LEAVE TO APPEAL TO HIS MAJESTY THE YANG DI-PERTUAN AGONG.

Order granting final leave to appeal to His Majesty, The Yang Di-Pertuan Agong.

Coram: AZMI, LORD PRESIDENT, FEDERAL COURT, MALAYSIA

GILL, JUDGE, FEDERAL COURT, MALAYSIA

ALI, JUDGE, FEDERAL COURT, MALAYSIA.

17th August 1970

# IN OPEN COURT

# THIS 17TH DAY OF AUGUST 1970

10

#### ORDER

UPON MOTION made unto this Court this day my Mr. Ajaib Singh, Senior Federal Counsel for the above-named Respondents, in the presence of Mrs. Beng Hong Con of Counsel for the Appellants AND UPON READING the Notice of Motion dated the 6th day of August, 1970, and the Affidavit of Ajaib Singh affirmed on the 6th day of August, 1970 and filed herein AND UPON HEARING Counsel as aforesaid for the parties IT IS ORDERED that final leave be and is hereby granted to the Respondents to appeal to His Majesty the Yang di-Pertuan Agong AND IT IS ORDERED that the costs of this application be costs in the cause.

20

GIVEN under my hand and the seal of the Court this 17th day of August, 1970.

> CHIEF REGISTRAR, FEDERAL COURT, MALAYSIA.



	LIST FOR I	EXHIBIT AB 2.1. REQUISITION FOR OFFICIAL SEARCH	Plaintiffs' Exhibits
	Lot 275	Mukim 14 P.W.N. for 34 years from 14/7/1897 to 20/4/1963	AB 2.1 List for
	Lot 270(1)	Mukim 14 P.W.N. for 33 years from 8/12/30 to 20/4/63	Requisition for Official
	Lot 271(1)	Mukim 14 P.W.N. for 35 years from 2/12/28 to 20/4/63	Search
10	Lot 275(1)	Mukim 14 P.W.N. for 35 years from 31/5/28 to 20/4/63	
	Lot 275(3)	Mukim 14 P.W.N. for 28 years from 11/3/35 to 20/4/63	
		Sd. Lim Lim & Oon Solicitors for the Applicant	
		EXHIBIT AB 2.2.	AB 2.2
	FORM OF	REQUISITION FOR OFFICIAL SEARCH	Form of Requisition
		DUPLICATE	for

Official

Search

FORM NO. 8

Form of Requisition for Official Search
Volume 11 Page - No. 19

20

COLONY OF SINGAPORE
REGISTRY OF DEEDS

Requisition on behalf of BENG HONG OON for

AB 2.2

Form of Requisition for Official Search (continued) official search for the period of See List years, i.e., from the day of 19, to the day of 19, for all instruments registered as affecting the following land:-

	Resu	rvey lot	Particul	Particulars of Crown Title					
Mukim	No.	*·************************************	Grant S.L.G. or Lease & No.	Term of years & rent (Lease only)		Sur- vey No.	Pri- vate Lot Nos. (if any)		
14	270(1)	2 2 37	Ind.4276	_	P.W. North	-	-		
	271(1)	1 0 31.7	n	-	Ħ	-	-		
11	275(1)	7 3 36	10	-	**	-	-		
11	275(3)	2 0 10	18	-	)I	-	-		

(Signature) Lim Lim & Oon

Solicitors for the Applicant Beng Hong Oon

Note:- This form must be made out in duplicate and both copies signed by the applicant or his solicitor and filed in the Registry.

10

# EXHIBIT AB 2.3

### FORM OF OFFICIAL CERTIFICATE OF SEARCH OF LOT 275 MK.14 P.W.N.

(Land 13) ORIGINAL

Form of Official Certificate of Search

Volume 11

Page

FORM NO. 9

No. 19

STATE OF PENANG REGISTRY OF DEEDS

I, KHOO HOCK SEANG, the Deputy Registrar of Deeds of the State of PENANG, having received a Requisition (a signed duplicate of which is attached hereto) for an official search against the land described in such requisition do hereby certify that I have caused an official search to be made against the said land, for all instruments registered within the period in the said requisition specified, as affecting such lands, and that the following is a complete list of such

instruments:

	Place	e of	Enrolment				
Date of Deed	Vol.	Vol. No. Dat		Nature of Deed	Names of Parties	Remarks as to encroach- ment Back Lanes, etc.	
27.8.1897	12	138	28.9.1897	Lot 275 Mukim 14 P.W.North Conveyance	Elveira Hogan Executrix of the will of the late J. Hogan to Khoo Chew Eng		

Plaintiffs' Exhibits

AB 2.3

Form of Official Certificate of Search of Lot 275 Mk.14 P.W.N.

Plaintiffs'		Place	e of	Enrolment			İ	
AB 2.3 Form of Official Certificate	Date of Deed	Vol.	No.	Date	Nature of Deed	Names of Parties	Remarks as to encroach- ment Back Lanes, etc.	
of Search of Lot 275 Mk.14 P.W.N. (continued)	27.8.1897	12	139	23.9.1897	Conveyance	Frank Arthur Palmer to Khoo Chew Eng		10
	24.3.1887	17	155	23.3.1898	Deed Poll	Abdul Cander to Frank Arthur Palmer		
	21.9.1898	37	146	30.5.1899	Memo: of Probate	Khoo Chew Eng Testator to Sim Peik Keow Executrix and Lee Toon Took Executor.		
	18.2.1903	133	46	6. 3.1903	Deed Poll	Lim Peik Keow & Lee Toon Took Executor of Khoo Chew Eng decd. to Lim Huch Cheow		20
	18.2.1903	133	47	6. 3.1903	Mortgage	Lim Huch Cheow to Lee Toon Tock		
	22.3.1904	138	78	8. 4.1904	Mortgage	Lee Toon Tock to Mrs. H. Jones		30
	2.7.1904	145	<b>7</b> 9	16.7.1904	Transfer of Mortgage	Lee Toon Tock to Oh Ooi Sin		
	7.12.1904	154	129	8.12.1904	Recon- veyance	Oh Ooi Sin to Lee Toon Tock		
	14.3.1910	262	28	14.3.1910	St. Recon- veyance	Harriet Jones to Lee Toon Tock		40
1								j

	Date of Deed	Vol.		Enrolment  Date	Nature of Deed	Names of Parties	Remarks as to encroach- ment Back Lanes, etc.
10	12.4.1911	<b>28</b> 8	195	27.4.1911	Lot 275 Mukim 14 P.W.North Mortgage	Lim Huck Cheow	
						to Khoo Teng Pong & Khoo Soo Hie	
20	4.5.1912	310	130	20.5.1912	T/Mort- gage	Lee Toon Took lst pt. Lim Huck Cheow 2nd pt. to Khoo Teng Pong & Khoo Soo Nai 3rd pt.	
	8.7.1913	335	78	31.7.1913	Recon- veyance	Khoo Teng Pong & Khoo Soo Nai to Lim Hock Cheow	
30	-do-	335	79	-do-	-do-	Khoo Teng Pong & Khoo Soo Hie to Lim Hook Cheow	
	-do-	335	80	-do-	Deed Poll	Lim Hock Cheow to Goh Goh	
<b>4</b> 0	<b>-</b> ₫o~	335	81	-do-	Mortgage	Goh Goh alias Gawe Goh to S.N.A.A.L. S. Allagapah Chetty s/o Aroonasalam Chetty	

AB 2.3
Form of
Official
Certificate
of Search of
Lot 275 Mk.14
P.W.N.
(continued)

AB 2.3 Form of Official Certificate of Search of

Lot 275 Mk.14 P.W.N. (continued)

	Place o	f Enrolment				
Date of Deed	Vol. No	. Date	Nature of Deed	Name of Parties	Remarks as to encroach- ment Back Lanes, etc.	
			Lot 275 Mukim 14 P.W.North			10
13.11.13	341 169	8.12.1913	Nortgage	Goh Ah Poo or Goh Poo 1st Pt Goh Goh alias Gawe Goh 2nd Pt. S.N.A.A.L. S. Saminathan Chetty s/o Raman Chetty		
13. 5.18	442 40	27.6.18	Mortgage	Lim Hong Tean 1st Pt. Goh Goh 2nd Pt. S.N.A.A.L. Alagapah Chetty s/o Aronashellum Chetty 3rd Pt.		20
23. 7.19	469 149	22.8.19	T/Nort- gage	S.N.A.A.L.S. Alagapa Chetty s/o Arunasalam Chetty to S.N.A.A.L. Arunasalam Chetty s/o Alagapa Chetty		30
6. 5.20	498 20	4.6.20	Reconvey- ance	Arunasalam Chetty s/o Alagapah Chett of S.N.A.A.L. to Goh Ah Poo Goh Poo and Go Goh alias Gawe Goh	or h	40

		Place	of	Enrolment			
	Date of Deed	Vol.	No.	Date	Nature of Deed	Parties	Remarks as to encroach- ment Back Lanes, etc.
10					Lot 275 Mukim 14 P.W.North		
	14. 7.21	526	128	29. 8.21	St. Recon- veyance	S.N.A.A.L. Arunasalam Chetty s/o Alagapa Chetty to Goh Goh alias Gawe Goh	
20	22. 1.23	555	187	3. 4.23	Ind. of Sale	Alagapah Chetty s/o Aroonasalam Chetty of S.N.A.A.L. to Goh Goh alias Gawe Goh	
	-do-	555	188	-do-	St. Mortgage	Goh Goh or Gawe Goh or Goh Eng Goh to S.N.A.A.L. Aroonashellum Chetty s/o Alagapah Chetty	
30	20. 6.23	570	40	29.10.23	Probate	Goh Eng Goh or Gawe Goh or Goh Goh to Goh Cheng Ee and Goh Cheng Chuan Executors	

Plaintiffs'

AB 2.3
Form of
Official
Certificate
of Search of
Lot 275 Mk.14
P.W.N.
(continued)

THE SEAL OF THE REGISTRY OF DEEDS PENANG.

Sd: Khoo Hook Seang Registrar (L.S.)

Dated this 4th day of May 1963.

#### EXHIBIT AB 2.4

AB 2.4

# FORM OF OFFICIAL CERTIFICATE OF SEARCH OF LOT 275(1) MK.14 P.W.N.

Form of Official Certificate of Search of Lot 275(1) Mk.14 P.W.N.

(Land 13) ORIGINAL

FORM NO. 9

Form of Official Certificate of Search Volume 11 Page No.19

SETTLEMENT OF PENANG

#### REGISTRY OF DEEDS

I, KHOO HOCK SEANG, the Deputy Registrar of Deeds of the Settlement of PENANG, having received a Requisition (a signed duplicate of which is attached hereto) for an official search against the land described in such requisition do hereby certify that I have caused an official search to be made against the said land, for all instruments registered within the period in the said requisition specified, as affecting such lands, and that the following is a complete list of such instruments:

20

30

	Place	of Er	rolment				
Date of Deed	Vol.	No.	Date	Nature of Deed	Name of Parties	Remarks as to encroach- ment Back Lanes, etc.	
31. 5.28	675	117	<b>3.7.</b> 28	Lot 275(1) Mukim 14 P.W.North St. T/ Mortgage	S.N.A.A.L. Aroonashellum Chetty s/o Alagapah Chetty to S.N.A.A.L. C.T. Sithamba- ram Chetty s/o Allagapah Chetty		

Ì	Plac	e of	Enrolment			
Date of Deed	Vol.	No.	Dete	Nature of Deed	Name of Parties	Remarks as to encroach- ment Back Lanes, etc.
				Lot 275(1) Mukim 14 P.W.North		
11. 1.35	783	100	19•3•35	St. Reconvey- ance	S.N.A.A.L. C.T. Sitham- baram Chetty s/o Allagapah Chetty to Goh Cheng Ee & Goh Cheng Chuan Extrs. of Goh Goh alias Gawe Goh alias Goh Eng Goh deod.	
31. 8.34	783	107	20. 3.35	0/Court	Originating Summons 1934 No.104 In the matter of the will of Goh Eng Goh alias Gawe Goh alias Goh Goh decd. And in the matter of Ordce. No. 36 (Conveyancing & Law of Pro- perty) And in the matter of Goh Cheng Ee & Goh Cheng Chuan Appli- cants	Allowed to sell & convey
5.11.38	837	62	20.11.38	Conveyance	Goh Cheng Ee & Goh Cheng Chuan to Goh Cheng Ee, Goh Cheng Chuan, Goh Seng Seng & Goh Seng Soo	-in- common

AB 2.4

Form of Official Certificate of Search of Lot 275(1) Mk.14 P.W.N. (continued)

AB 2.4
Form of
Official
Certificate
of Search
of Lot 275(1)
Mk.14 P.W.N.
(continued)

	Place	of 1	Enrolment				
Date of Deed	Vol.	No.	Date	Nature of Deed	Name of Parties	Remarks as to encroach- ment Back Lanes, etc.	
5.11.38	837	63	30.11.38	St. Mort- gage	Goh Cheng Ee & Goh Cheng Chuan to Guan Yong Oon		10
29.11.38	838	101	29.12.38	St. Mortgage	Goh Cheng Seng alias Goh Seng Seng to Oon Guan Yong	1/4 und. share	
14. 6.40	858	31	6. 7.40	St. Recon- veyance	Guan Yong Con to Goh Cheng Ee & Goh Cheng Chuan	2/4 und. share	
-do-	858	32	-do-	Conveyance	Goh Cheng Chuan to Tan Geok Kim	1/4 und. share	20
-do-	858	33	-do-	St. Mortgage	Goh Cheng Ee to Goh Cheng Chuan	1/4 und. share	
26. 8.40	861	37	6. 9.40	St.Recon- veyance	Oon Guan Yong to Goh Cheng Seng alias Goh Seng Seng	1/4 und. share	
-do-	861	38	do	Conveyance	Goh Cheng Seng alias Goh Seng Seng to Ng Khoen Kioen	1/4 und. share	30
27.11.40	865	75	10.12.40	St. Recon- veyance	Goh Cheng Chuan to Goh Cheng Ee	1/4 und. share	

		Place	of E	hrol	ment			
	Date of Deed	Vol.	No.	Dat	ie .	Nature of Deed	Name of Parties	Remarks as to encroach- ment Back Lanes, etc.
10	27.11.40	865	76	10.1	L2.40	Conveyance	Goh Cheng Ee to Ng Khoen Kioen	1/4 und. share
	9. 8.04	893	59	26.	8.04	-do-	Goh Seng Soo to Lim Beng Hong	1/4 und. share
	1.11.52	964	31	3.	3.53	Conveyance	Tan Geok Kim to Oon Guan Yong	1/4 und. share
20	22. 6.55	985	70	20.	8.55	-do-	Ng Khoen Kicen to Oon Peh Tchin & Oon Peh Seng as joint tenants	2/4 und. share
					P	ot 275(3) hkim 14 .W.North		
30	11. 3.35	785	60	24.	4•35	Conveyance	Goh Cheng Ee & Goh Cheng Chuan the Executors of Goh Eng Goh alias Goh Goh alias Gawe Goh deed. to M. Goh	
	23. 6.38	832	143	22.	7.38	do	M.Goh to Chew Kok Kin & Kiar Eng Goay	Joint Tenants

AB 2.4
Form of
Official
Certificate
of Search
of Lot 275(1)
Mk.14 P.W.N.
(continued)

AB 2.4

Form of OOfficial Certificate of Search of Lot 275(1) Mk.14 P.W.N (continued)

	Place	e of	Enrolment	Nature of Deed	Name of Parties	
Date of Deed	Vol.	No.	Date			Remarks as to encroach- ment Back Lanes, etc.
26. 6.47	903	147	31.7.47	Conveyance	Chew Kok Kin & Kier Eng Goey to Beng Hong Oon	

10

THE SEAL OF THE REGISTRY OF DEEDS PENANC

Sd. Khoo Hock Seang

Registrar (L.S.)

Dated this 4th day of May 1963.

#### EXHIBIT AB 2.5

#### TRUE COPY OF INDENTURE NO. 4276

True Copy.

Sd. Khoo Hock Seang

Collector of Inland Revenue Penang

DIVISION OF BAGAN BAHROO DISTRICT OF TELUK AYER TAWAR PROVINCE WELLESLEY

THIS INDENTURE made the Tenth day of November in the Year of Christ One thousand Eight hundred and Fifty two RETWEEN the East India Company on behalf of Her Majesty VICTORIA, Queen of the United Kingdom of Great Britain and Ireland, Her Heirs and Successors of the first part, and Forbes Scott Brown Esquire of Province Wellesley of the second part.

20

30

40

WITNESSETH, that the said East India Company for and in consideration of Companys Rupees Four hundred and Seventy four, Annas One and Pie Six which have been paid to them by the said Forbes Scott Brown Esquire do in pursuance of Act. No. IX of 1842, and in virtue of all and every right, title, interest, power and authority whatsoever now vested in the said East India Company, grant, bargain, sell and release unto the said Forbes Scott Brown Esquire his Executors, Administrators and Assigns, all that piece of Land situated in the Division of Bagan Bahroo in the District of Teluk Ayer Tawar in Province Wellesley, bounded and measuring as follows, East by E.I. Company, and Boontah and Ioosoo's grounds Four thousand nine hundred and thirty five feet West by Sea Beach Four thousand and sixty seven feet North by Road one thousand nine hundred and four feet South by Pakir and Che Mohamed's lands Eight hundred and ninety six feet agreeably to the Plan endorsed hereon, certified under the hand of I. Moniot Land Surveyor, Estimated to contain an area of Ninety four square Acres Three Square Rood and Eleven Square Poles together with the appurtenances TO HAVE and TO HOLD the same unto the said Forbes Scott Brown Esquire his Executors, Administrators and Assigns, for ever.

Plaintiffs' Exhibits

AB 2.5

True copy of Indenture No. 4276 10th November 1852

AB 2.5

True copy of Indenture No. 4276 10th November 1852 (continued)

Subject nevertheless to the proviso hereinafter contained, that is to say: Provided always and these are upon the condition that the said Forbes Scott Brown Esquire his Executors, Administrators and Assigns, do and shall within the period of five Years from the date hereof, clear and cultivate one fourth part at least of the said land, and that if he or they shall fail so to do these Presents on the expiration of the period aforesaid shall then and thence forth be lawful to, and for the East India Company on behalf of the Crown, to enter into the said piece of ground, and the same to have hold and enjoy again as in their former Estate, and in the same manner to all intents and purposes as if these presents had not been executed.

10

20

30

IN WITNESS whereof, the Superintendent of Province Wellesley, with the sanction of the Governor of Prince of Wales' Island, Singapore and Malacca, as conveyed to him in a letter No. 69, dated the 15th February, 1845, by the Resident Councillor of Prince of Wales' Island, acting under the authority of the Governor General of India in Council, has affixed the Common Seal of the East India Company, and subscribed his Signature, and the said Forbes Scott Brown Esquire has Signed his name, and affixed his Seal hereto the day and Year aforesaid.

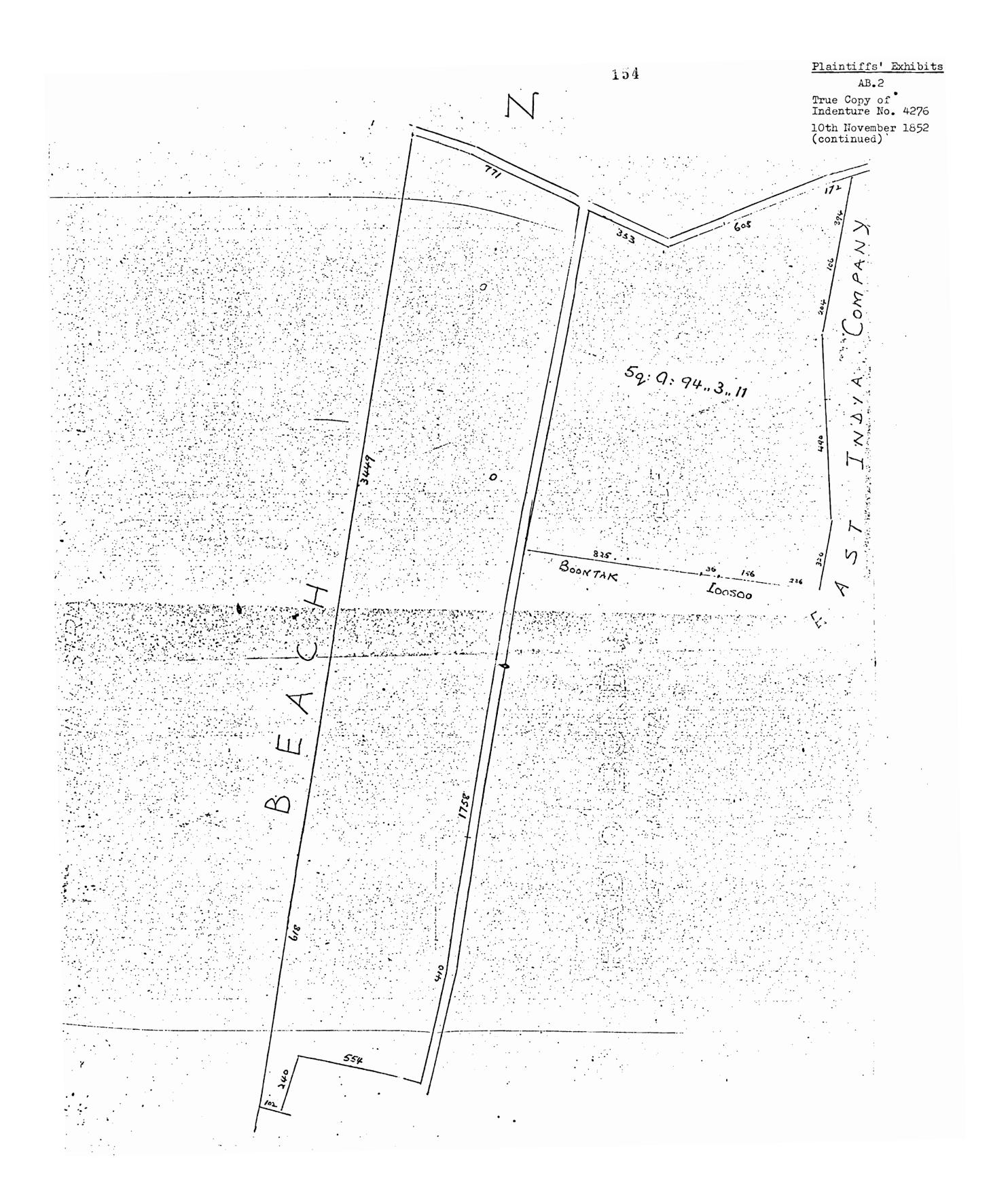
Signed, Sealed, and Delivered, ) Signed
In the Presence of Superintendent, Seal
Province
Sd. John Hogan Wellesley.

Sd. Signed F.S. Brown Seal

REGISTERED IN THE COLLECTOR'S OFFICE )
PROVINCE WELLESLEY, NO. 4276
THE 10 day of November, 1852. Seal

Sd.

Collector Province Wellesley



#### EXHIBIT AB 2.6

#### TRUE COPY OF DEED REGD. NO. 492 OF 1881 IN FAVOUR OF WALTER SCOTT PETHERBRIDGE

True Copy

STAMP OFFICE Sd. Khoo Hock Seang 23 XII 63

> Dy.Collector of Land Revenue, Penang.

Plaintiffs' Exhibits

AB 2.6

True Copy of Deed Regd. No. 492 of 1881 llth June 1880

#### 10 The 30th May 1881

PENANG

Stamp 50¢

This Indenture made the eleventh day of June 1880 Between the Honourable David Brown of Penang merchant the sole Acting Executor and Trustee of the last Will and Testament of the late Forbes Scott Brown deceased of the one part and Walter Scott Petherbridge Esquire also of Penang aforesaid merchant of the other part. Whereas the said Forbes Scott Brown in and by his said Will directed that the Majority of the Trustees on of the spot for the time being where any trust under the said Will was to be carried into effect should determine or if there be but one Trustee then he should determine as to all questions, acts and deeds to be done in the execution of such trusts and that it should not be necessary to consult absent Trustees And whereas the said David Brown is the only Executor and Trustee present in Penang. As Whereas in pursuance of a trust for this purpose contained in the said Will of the said Forbes Scott Brown deceased, the said David Brown as such sole acting Executor and Trustee as aforesaid has agreed with the said Walter Scott Petherbridge for the absolute sale to him of the hereditaments hereinbefore described and intended to be hereby granted and the inheritance thereof in fee simple in possession free from incumbrances at the price of Thirty-five thousand Dollars (\$35,000/-) as on and from the 6th day of May 1880. Now This Indenture Witnesseth that for effectuating the said sale and in consideration of the sum of Thirtyfive thousand Dollars (\$35,000/-) to the said David Brown as such sole Acting Executor and Trustee as aforesaid paid by the said Walter Scott Petherbridge the receipt whereof the said David Brown as such sole Acting Executor and Trustee as

20

492

30

AB 2.6

True Copy of Deed Regd. No. 492 of 1881 11th June 1880 (continued)

aforesaid doth hereby acknowledge and from the same doth hereby release the said Walter Scott Petherbridge his heirs executors administrators and assigns he the said David Brown as such sole Acting Executor and Trustee as aforesaid doth hereby grant and release unto the said Walter Scott Petherbridge his heirs executors administrators and assigns. All those lands, tenements and hereditaments situate in the District of Tulch Remis in Province Wellesley and commonly known as "Teluk Remis Estate" All of which premises are more particularly described in the Schedule hereunder written Together with all rights, privileges, easements, advantages and appurtenances whatsoever to the said hereditaments or any part thereof Appertaining or with the same or any part thereof now or heretofore enjoyed or reputed as part or parcel thereof or as appurtenant thereto. all the estate right title interest claim and demand whatsoever of him the said David Brown as such sole Acting Executor and Trustee as aforesaid in, to out, of or upon the same premises. To have and To Hold the said premises unto and to the use of the said Walter Scott Petherbridge his heirs, executors administrators and assigns for ever. And the said David Brown as such sole Acting Executor and Trustee as aforesaid doth hereby for himself his heirs, executors and administrators covenant with the said Walter Scott Petherbridge his heirs, executors administrators and assigns that he the said David Brown has not done or knowingly suffered or been part or privy to any act, deed or thing whereby the said premises hereby granted or any of them or any part thereof are is can or may be impeached incumbered or in anywise prejudicially affected.

10

20

The Schedule referred to in the above written Indenture

No. of Indenture		Quantity of Land			Name of Original	Name of Last	No.of Regis-
or Grant	and Survey	A	R	P	Owner	Seller	try of Bill of Sale
1678	624	1	1	20	Kamis	Kamis	
1677	626	1	1	35	Md. Alif	Md. Alif	
Pt. 1676	627	2	0	23	Md. Assan	Md. Assan	

Ind	. of enture Grant	No. of Plan and			tity and	Name of Original Owner		No. of Regis- try of	
		Survey	A	R	P	O WILL CO		Bill of Sale	
Pt.	1675	628	2	0	09	Brahim	Brahim		
Pt.	1674	629	1	1	14	Moomin	Leahmin		
tt	1671	632	1	2	29	Md. Assan	Md. Assan		
đo	1670	633	0	2	25	Pa Ali	Pa Ali	4244	
	1735	637	2	0	25	Sambun	Sambun		
	1906	638	2	0	28	Pandak	Ali Exor. to Pandak		
	1907	639	2	0	<b>3</b> 8	Ali	Ali		
	1908	640	(1 (1	00	15) 15)	Long Kitchil	Soorin, Long Kitchil		
	1909	641	2	0	30	Dooee	Dooee		
{	1916 1916	642 642	1	00	16 16	Long Long	Putch Long		
	1910	643	2	0	33	Md. Syed	Md. Syed	3742	
	1911	644	2	0	34	Panjang	Mahomed	3525	
Pt.	1912	645	1	00	17 19	Pa Ali Pa Ali	Pa Ali	3743 3525	
	1913	646	2	0	<b>3</b> 8	Long Kitchil	Long Kitchil	3749	
	1914 1905 1915	647 648 649	2 2 2	00	38 38	Mut ) Manis ) Marican)	Mahomed	3568	
	4839	650	2	0	01	Boontah	Mahomed	3568	
	2352	651	0	1	<b>3</b> 8	Pah Mat	Mat Joosoh	3860	

AB 2.6

True Copy of Deed Regd. No. 492 of 1881 11th June 1880 (continued)

AB 2.6

True Copy of Deed Regd. No. 492 of 1881 11th June 1880 (continued)

Ind	• of enture Grant	No. of Plan and	of	L	and	Name of Original Owner	Name of Last Seller	No.of Regis- try of	
		Survey	A	R	P			Bill of Sale	
	2407	652 653	0	0	00	Hajee Sahat	Aweng		
	2351	654	0	1	12	Nga	Soorie		
	2350	655	0	1	16	Long Mun	Long Mun		
	2349	656	0	3	3	Mat Joosoh	Mat Joosol	3860	10
	2348	657	0	3	17	Dooee	Dooee		
	2347	658	0	3	37	Allang Amat	Allang Amat	3876	
	2346	659	0	3	37	Sahat	Sahat	3862	
	2345	660	1	0	09	Driss	Driss	3863	
	2034	661	1	1	37	Kamis	Kamis	4245	
	2343	662	1	0	36	Engha	Engha		
	2361	663	1	1	10	Inten	Intan		
	2033 2342	664	3	1	36	Md. Joonoos and Md. Saman	Arnallam Chitty		20
	2344	666	1	0	27	Man	Man	3861	
	1976	667	1	1	35	Md. Amin	Mahomed	<u> </u> 	
	2073	668	1	1	35	Lebby Hoossain	Md. Hasan		
Pt.	1893	669	0	2	37	Mustapha	Mustapha	3112	
	1680	670	1	1	33	Abdullah	Abdullah	3096	-
	1820	671	1	1	32	Merican	Leahmun		
	1821	672							30

	No. of Indenture				tity and	Name of Original	Name of Last	No.of Regis-	Exhibits	
	or Grant	and Survey	A	R	P	Owner	Seller	try of Bill of Sale	AB 2.6 True Copy of Deed Regd.	
	1681	673	1	1	<b>3</b> 8	Siamut	Kamis	3914	No. 492 of 1881	
	1682	674	1	1	29	Mahomed	Mahomed		11th June 1880	
	1683	675	1	1	<b>2</b> 8	Muntuah	Muntuah	2233	(continued)	
	1684	676	1	1	27	Gowar	Md. Saman			
	1685	677	1	1	25	Md. Saman	Md. Saman			
	1686	678	1	1	24	Sman	Sman			
	1660	679	1	2	5	Abdullah	Sara and Abdullah			
	4276	680	94	3	11					
	335 <del>4</del>	684	0	1	12	Moomin	G.M. Sandi- lends	1936		
	3879	686	0	2	25	Mahomed	do.	1936		
Ī	<b>427</b> 8	<b>68</b> 8	6	1	24					
	5654	(4001) to (4008) (4010)	30	50	17					
		to (4041) (4066) to (4077)								
	4545	(620): (2560)	L64	3	34	F.S.Brown	F.S.Brown			
	5382	2550	0	1	7	F.S.B. & J.J.E. Brown				

AB 2.6

True Copy of Deed Regd. No. 492 of 1881 11th June 1880 (continued)

No. of Indenture or Grant	No. of Plan	Quantity of Land			Original	Name of Last	No.of Regis-	
or Grant	or Survey	A	R	P	Owner	Seller try of Bill of Sale		
1689	615	1	3	2	Puteh	Puteh		
1667	616	1	2	3	Slaman	Slaman		
1690	617	1	1	37	Awang	Awang		
1666	618	1	1	13	Mat Sah	Janin		
1655	619	1	1	30	Pachee	Pachee		10

In Witness Whereof the said parties have hereunto set their hands and seals the day and year first above written.

Signed Sealed and Delivered )
in the presence of :- Sd:- David Brown (L.S.)
Sd:- John A. Brown Executor
Sd:- M.P. Drab Sd:- W.S. Petherbridge (L.S.)

# EXHIBIT AB 2.7

# TRUE COPY OF DEED REGD. NO. 493 OF 1881 IN FAVOUR OF DAVID BROWN AND LAWPENCE COMBE BROWN

493

20

30

40

Stamp 50% STAMP OFFICE 23 XII 63 PENANG.

This Indenture made the eleventh day of June 1880 Between Walter Scott Petherbridge of Penang merchant of the one part and the Honourable David Brown of Penang aforesaid merchant and Lawrence Combe Brown also of Penang aforesaid merchant of the other part.

Whereas by an Indenture dated the eleventh day of 188 of June 1880 (Registered No. made between the said David Brown as the sole Acting Executor and Trustee of the last Will and Testament of the late Forbes Scott Brown deceased of the one part and the said Walter Scott Petherbridge of the other part the said David Brown as such sole Acting Executor and Trustee as aforesaid granted and released to the said Walter Scott Petherbridge as executors administrators and assigns. All those lands tenements and hereditaments situate in the District of Teluk Remis in Province Wellesley and commonly known as "the Teluk Remis Estate" all of which said lands tenements and hereditaments are more particularly described in the Schedule to the Indenture now in recital annexed To Hold the same unto and to the use of the said Walter Scott Petherbridge his heirs, executors, administrators and assigns for ever. And Whereas the said Walter Scott Petherbridge, David Brown and Lawrence Combe Brown have agreed that the said lands tenements and hereditaments shall belong to them the said Walter Scott Petherbridge, David Brown and Lawrence Combe Brown in the proportions and shares following that is to say two. twentieth's thereof shall belong to the said Walter Scott Petherbridge and the remaining eighteen twentieths thereof shall belong to the said David Brown and Lawrence Combe Brown as tenants

Plaintiffs' Exhibits

AB 2.7

True Copy of Deed Regd. No. 493 of 1881 11th June 1880

AB 2.7

True Copy of Deed Regd. No. 493 of 1881 llth June 1880 (continued) in common in equal shares. And Whereas the said David Brown and Lawrence Combe Brown have requested the said Walter Scott Petherbridge to convey to them the proportions and shares in the lands tenements and hereditaments to which they the said David Brown and Lawrence Combe Brown are entitled under the agreement lastly hereinbefore mentioned and the said Walter Scott Petherbridge for the purpose of effectuating the said agreement and for the consideration hereinafter mentioned has consented so to do - Now this Indenture witnesseth that in pursuance of the said agreement and in consideration of the sum of one dollar (\$1/-) to the said Walter Scott Petherbridge paid by the said David Brown and Lawrence Combe Brown on or before the execution of these presents the receipt whereof the said Walter Scott Petherbridge doth hereby acknowledge he the said Walter Scott Petherbridge doth hereby grant and release unto the said David Brown and Lawrence Combe Brown their heirs Executors administrators All these Eighteen twentieth portions and assigns. or shares of and in the lands tenements and hereditaments described in the hereinbefore recited Indenture of the eleventh day of June 1880 and in the Schedule to the said Indenture annexed and commonly known as "the Teluk Remis Estate", Together with all rights privileges easements advantages and appurtenances whatsoever to the said hereditaments or any part thereof appertaining or with the same or any part thereof now or heretofore enjoyed or reputed as part or parcel thereof or as appurtenant thereto. And All the estate right title interest claim and demand whatsoever of him the said Walter Scott Petherbridge in to and upon the said premises or any part thereof To have and to Hold the said premises unto and to the use of the said David Brown and Lawrence Combe Brown their heirs executors administrators and assigns as tenants in common in equal shares and the said 40 Walter Scott Petherbridge doth hereby for himself his heirs executors and administrators covenant with each of them the said David Frown and Lawrence Combe Brown his heirs executors administrators and assigns respectively that notwithstanding anything by the said Walter Scott Petherbridge done or knowingly suffered he the said Walter Scott Petherbridge now hath power to grant the said premises hereinbefore expressed to be hereby granted in manner aforesaid free from incumbrances. that all the said premises may be quietly entered

10

20

30

into held and enjoyed by the said David Brown and Lawrence Combe Brown their heirs executors administrators and assigns respectively without any interruption by the said Walter Scott Petherbridge or any person claiming through or in trust for him -And that he the said Walter Scott Petherbridge and every person claiming through or in trust for him will at all times at the cost of the said David Brown and Lawrence Combe Brown their heirs executors administrators and assings respectively execute and do all such assurances and things for further or better assuring all or any of the said premises hereinbefore expressed to be hereby granted unto and to the use of the said David Brown and Lawrence Combe Brown their heirs executors administrators and assigns in manner aforesaid as by the said David Brown and Lawrence Combe Brown their heirs executors and administrators and assigns respectively shall be reasonably required.

Plaintiffs' Exhibits

AB 2.7

True Copy of Deed Regd. No. 493 of 1881 11th June 1880 (continued)

In Witness Whereof the said parties have hereunto set their hands and seals the day and year first hereinbefore written.

Signed Sealed and Delivered)

in the presence of:Sd:-David Brown
Sd:-L.C. Brown
Sd:-M.P. Drab

by his Attorney
David Brown

True Copy.

Sd:- Khoo Hock Seang

Dy. Collector of Land Revenue,
Penang

#### EXHIBIT AB 2.8

AB 2.8

# TRUE COPY OF DEED REGD. NO. 727 OF 1881 IN FAVOUR OF ABBULL CAUDER

True Copy of Deed Regd. No. 727 of 1881 8th August 1881

STAMP OFFICE 23 XII 63

True Copy.

PENANG Stamp 50 £

727

Sd. Khoo Hock Seang
Dy. Collector of Land Revenue
Penang.

This Indenture made the 8th day of August A.D. 10 1881 Between Walter Scott Petherbridge, David Brown and Lawrence Combe Brown severally of Penang merchants of the one part and Abdul Cauder of Penang aforesaid Trader of the other part. Whereas by an Indenture dated the 5th day of May 1880 Registered No. 726 of 1881 and made between Walter Scott and the said David Brown as the acting Executors and Trustees of the last Will and Testament of Forbes Scott Brown deceased of the one part and the said Walter Scott Petherbridge of the other part the 20 remaining lands and hereditaments commonly known as Charles Hope Cocoanut Plantation mentioned and described in the First Schedule hereunder written were granted and released by the said Walter Scott and David Brown as such Executors and Trustees as aforesaid unto the said Walter Scott Petherbridge his heirs executors administrators and assings. And Whereas by another Indenture of even date with the last recited Indenture Registered No. 725 of 30 1881 and made between the said Walter Scott Petherbridge of the one part and the said David Brown and Lawrence Combe Brown of the other part the said Walter Scott Petherbridge in consideration of the sum of one dollar paid to him by the said David Brown and Lawrence Combe Brown did grant and release unto the said David Brown and Lawrence Combe Brown their heirs executors administrators and assigns nine undivided tenth parts or shares of and in the pieces of land and hereditements mentioned 40 in the firstly hereinbefore recited Indenture of the 5th May 1880 and also mentioned and described in the said first Schedule hereunder written. Whereas by another Indenture dated the 11th day of June 1880 Registered No. 492 of 1881 and made between the said David Brown as the sole Acting

Executor and Trustee of the last Will and Testament of the said Forbes Scott Brown deceased of the one part and the said Walter Scott Petherbridge of the other part the lands and hereditaments commonly known as the "Teluk Remis Estate" mentioned and described in the Second Schedule hereunder written were together with certain other small pieces of land not comprised in these presents granted and released unto the said Walter Scott Petherbridge his heirs executors administrators and assigns. And Whereas by another Indenture of even date Registered No. 493 of 1881 and made between Walter Scott Petherbridge of the one part and the said David Brown and Lawrence Combe Brown of the other part, the said Walter Scott Petherbridge in consideration of the sum of one dollar paid to him by the said David Brown and Lawrence Combe Brown did grant and release unto the said David Brown and Lawrence Combe Brown their heirs, executors administrators and assigns, eighteen undivided twentieth parts or shares of and in the lands and hereditaments mentioned in the lastly hereinbefore recited Indenture of the 11th June 1880. also mentioned and described in the said Second Schedule hereunder written. And Whereas the said Walter Scott Petherbridge, David Brown and Lawrence Combe have agreed with the said Abdul Cauder for the sale to him of the said several pieces of land and hereditaments mentioned and described in the First and Second Schedules hereunder written at and for the price of one hundred and ten thousand dollars (\$110,000/-). Now This Indenture Witnesseth that in pursuance of the said Agreement and in consideration of the said sum of one hundred and ten thousand dollars (\$110,000/-) to the said Walter Scott Petherbridge, David Brown and Lawrence Combe Brown paid by the said Abdul Cauder on or before the execution of these presents (the receipts whereof the said Walter Scott Petherbridge, David Brown and Lawrence Combe Brown do hereby acknowledge) they the said Walter Scott Petherbridge, David Brown and Lawrence Combe Brown do hereby grant and release unto the said Abdul Cauder his heirs executors administrators and assigns; all those lands tenements and hereditaments situate in the Division of Butterworth in the District of Pry in Province Wellesley commonly known as Charles Hope Cocoanut Plantation And also the land tenements and

10

20

30

40

Plaintiffs' Exhibits

AB 2.8

True Copy of Deed Regd. No. 727 of 1881 8th August 1881 (continued)

AB 2.8

True Copy of Deed Regd. No. 727 of 1881 8th August 1881 (continued)

hereditaments situate in the District of Teluk Remis in Province Wellesley and commonly known as the "Teluk Remis Estate" all of which said several premises are more particularly mentioned and described in the First and Second Schedules hereunder written Together with all buildings, fences hedges, ditches, ways waters, watercourses liberties, privileges easements and appurtenances whatsoever to the said premises belonging or in 10 anywise appertaining or usually held or occupied therewith or reputed to belonging or be appurtenant thereto. And all the Estate, right, title, interest, claim and demand of the said Walter Scott Petherbridge, David Brown and Lawrence Combe Brown and each of them in, to and upon the said premises. To have and To Hold all the said premises hereinbefore expressed to be hereby granted unto the said Abdul Cauder his heirs and assigns To the use of the said Abdul Cauder his heirs and assigns for ever. the said Walter Scott Petherbridge so far as respects 20 his one undivided ten part or share of and in the lands hereditaments and premises in the First Schedule hereunder written and commonly known as the "Charles Hope Cocoanut Plantation" and so far as respects his two undivided twentieth parts or shares of and in the lands and hereditaments in the Second Schedule hereunder written and commonly known as Teluk Remis Estate hereby granted or intended so to be and the acts and deed relating thereto and not 30 further or otherwise doth hereby separately for himself and for his heirs executors and administrators covenant with the said Abdul Cauder his And the said David Brown and heirs and assigns. Lawrence Combe Brown so far as respects their nine undivided tenth parts or shares of and in the land and hereditaments in First Schedule hereunder written and commonly known as the Charles Hope Cocoanut Plantation and so far as respects their eighteen undivided twentieth parts or shares of and in the lands and hereditaments in Second Schedule 40 hereunder written and commonly known as the Teluk Remis Estate hereby granted or intended so to be and the acts and deeds relating thereto and not further or otherwise do hereby separately for themselves and for their heirs, executors and administrators covenants with the said Abdul Cauder his heirs and assigns that notwithstanding enything by them the said Walter Scott Petherbridge, David Brown and Lawrence Combe Brown done omitted or knowingly

suffered they the said Walter Scott Petherbridge, David Brown and Lawrence Combe Brown now have power to grant and dispose all the said premises hereinbefore expressed to be hereby granted to the use of the said Abdul Cauder his heirs and assigns and that the same premises shall at all times remain and be to the use of the said Abdul Cauder his heirs and assigns and be quietly entered unto and upon and held and enjoyed and the rents and profits received by them accordingly without any interruption or disturbance by them the said Walter Scott Petherbridge, David Brown and Lawrence Combe Brown or any person claiming through or in trust for them, and that free and discharged from or otherwise by them the said Water Scott Petherbridge, David Brown and Lawrence Combe Brown their heirs, executors or administrators sufficiently in lemnified against all estates incumbrances, claims and demands created, occasioned or made by the said Walter Scott Petherbridge, David Brown and Lawrence Combe Brown or any person claiming through or in trust for them and further that they the said Walter Scott Petherbridge, David Brown and Lawrence Combe Brown and every person having or claiming any estate or interest in the said premises through or in trust for them will at all times at the cost of the said Abdul Cauder his heirs or assigns execute and do every such assurance and thing for the further or more perfectly assuring all or any of the said premises to the use of the said Abdul Cauder his heirs and assigns as by him or them shall be reasonably required.

The First Schedule referred to in the above written Indenture

No. of Indenture	Date	Name of Grantee		des	y of cribed ture	of l	W	
			A	R	P	conve <b>ye</b> d		
I. 4546	11th April 1853	Forbes Scott Brown	193	Ħ	33	ac 184"	R P O" 55	
I. 4547	do	đo	135	3	9	131"	2" 13	
I. 4548	đo	do	170	11	18	The W	hole	

Plaintiffs' Exhibits

AB 2.8

True copy of Deed Regd. No. 727 of 1881 8th August 1881 (continued)

AB 2.8
True Copy
of Deed
Regd. No.
727 of 1881
8th August
1881
(continued)

	No. of Indt. or	No. of Plan and			tity and	Name of Original Owner	Name of Last Seller	No.of Regis- try of	
(	Grant	Survey	A	R	P	OWLOI	SCIICI	Bill of Sale	
	1677	626	1	1	35	Md.Aliff	Md.Aliff		
P	t.1676	627	2	0	23	Md.Hassan	Md.Hassar	1	
111	1675	628	2	0	09	Brahim	Brahim		10
11	1674	629	1	1	14	Moomin	Leahmin		
<b>31</b>	1671	632	1	2	29	Md.Assan	Md.Assan		
11	1670	633	0	2	25	Pa Alli	Pa Alli	4244	
	1735	637	2	0	25	Sambun	Sambun		
	1906	<b>63</b> 8	2	0	28	Pandah	Alli Exor to Pandak	4091	
	1907	639	2	0	38	Alli	Alli		
	1908	640	(1 (1	0	15) 15)	Long Kitchill	Soonin Long Kitchill		20
	1909	641	2	0	30	Dooee			
Pt	(1916 (1916		1		16 16	Long Long	Putch Long		
	1910	643	2	0	33	Md.Syde	Md.Syde	3742	
	1911	644	2	0	34	Panjang	Mahomed	3525	
Pt	.1912	645	(1 (1	0	17 9	Pah Alli Pah Alli	Pah Alli Mahomed	3743) 3525)	
	1913	646	2	0	<b>3</b> 8	Long Kitchill	Long Kitchill	3749	30
	1914 1905 1915	647 648 649	222	000	38 38 38	Mat ) Manis ) Marican)	Mahomed	3568	

	No. of Indt. or	No. of Plan and			tity and	Name of Original Owner	Name of Last Seller	No.of Regis- try of
	Grant	Survey	A	R	P			Bill of Sale
	4839	650	2	0	01	Boontah	Mahomed	3568
	2352	651	2	0	<b>3</b> 8	Pah Mat	Mat Joosoh	3860
10	2407	(652 (653	1	1	0	Hajie Sahat	Awang	:
	2351	654	0	1	12	Nga	Soorie	
	2350	655	0	1	16	Long Mun	Long Mun	
	2349	656	0	3	3	Mat Joosoh	Mat Joosoh	3860
	2348	657	0	3	17	Dooee	Dooee	
	2347	658	0	3	37	Allang Amat	Allang Amat	3876
	2346	659	0	3	37	Sahad	Sahad	3862
	2345	660	1	0	9	Driss	Driss	3863
20	2034	661	1	1	37	Kamis	Kamis	4245
	2343	662	1	0	36	Engha	Engha	
	2361	663	1	1	10	Intan	Intan	
	2033 2342	664) 665)	3	1	<b>3</b> 6	Md. Joonoos Md.Saman	Amashel- lum Chitty	
	2344	666	1	0	27	Man	Man	3861
	<b>197</b> 6	667	1	1	35	Md.Amin	Mahomed	
	2073	668	1	1	35	Lebby Hoossain	Md.Hassan	

AB 2.8

True Copy of Deed Regd. No. 727 of 1881 8th August 1881 (continued)

AB 2.8

True Copy of Deed Regd. No. 727 of 1881 8th August 1881 (continued)

No. of Indt.	No. of Plan and				Name of Original Owner	Name of Last Seller	No. of Regis- try of	
Grant	Survey	A	R	P	OWLOI	201101	Bill of Sale	
Pt.1893	669	0	2	37	Mustapha	Mustapha	3112	
1680	670	1	<sub>.</sub> 1	∖33	Abdullah	Abdullah	3096	
1820	671	1	1	32	Merican	Leahmun		
1821	672							
1681	673	ı	1	<b>3</b> 8	Saimut	Kamis	3914	10
1682	674	1	1	29	Mahomed	Mahomed		
1683	675	1	1	28	Muntuah	Muntuah	2233	
1684	676	1	1	27	Gowar	Md. Samar	1	
1685	677	1	1	25	Md.Saman	Md. Samar		
1686	678	ı	1	24	Sonan	Sonan		
1660	679	1	2	5	Abdullah	Sara and Abdullah		
4276	680	94	3	11	<u> </u>			
335 <del>4</del>	684	0	1	12	Moomin	G.M.Sandi lands	1936	20
3879	686	0	2	25	Mohomed	đo	1936	
4278	688	4	1	8		   		
	(4001 to (4008							
5654	4010 to 4041 4066 to 4077	30	30	17				30

	Indt. or	No. of Plan and Survey	Quantity of Land			Name of Original Owner	Name of Last Seller	No. of Regis- try of
			A	R	P	OWITEL	Detter	Bill of Sale
	4545	620) 2560)	159	3	11	F.S. Brown		-
	5382	2550	0	1	7	F.S.B. & J.J.E. Brown		
	1689	615	1	3	2	Puteh	Puteh	
	1667	616	1	2	3	Slaman	Slaman	
	1690	617	1	1	37	Awang	Awang	
	1666	618	1.	1	13	Mat Sah	Jamin	
	1655	619	1	1	30	Pachee	Pachee	

AB 2.8

True Copy of Deed Regd. No. 727 of 1881 8th August 1881 (continued)

In Witness Whereof the said parties have hereunto set their hands and seals the day and year first above written.

```
Signed Sealed and Delivered) Sd. - W.S.Petherbridge (L.S.)
in the presence of :- Sd. - David Brown by
Sd. - J.A. Brown Attorney L.C.Brown
Sd. - M.P. Drab (L.S.)
Sd. - J.P.D. Murat Sd. - L.C. Brown (L.S.)
Sd. - Abdul Cauder (L.S.)
```

#### EXHIBIT AB 2.9

AB 2.9

CERTIFIED COPY OF DEED REGD. NO. 913 OF 1885 IN FAVOUR OF FRANK ARTHUR PALMER

Certified Copy of Deed Regd. No. 913 of 1885 1st May 1883 Stemp 50¢ STAMP OFFICE 6 VIII 63 PENANG.

The 10th December, 1885

Number of Registry:

913

Date of Assignment:

lst May, 1883

10

Transferrers:

Abdul Chauder

Transferees:

Frank Arthur Palmer

Value of Consideration: \$2000

Number of Grant:

Pt. of Indenture No. 4276

Date of Grant:

10th November, 1852

Extent:

11 or - 243 jums - 108 ft.

District:

Bagan Ajam

div. Butterworth

Name of Grantee:

Period:

20

Boundaries:

East by Government Road 990 feet, West by sea Beach 990 feet, North by land of George Norris 696 feet, and South by land of Transferrer 653 feet. Registered No. 727 of 1881

initial:

?

Certified copy.

Sd. Khoo Hock Seang
Dy. Collector of Land Revenue,
Penang. 5.8.63.

# CERTIFIED COPY OF DEED POIL REGD. NO. 155 VOLUME XVII IN FAVOUR OF ARTHUR PALMER

Certified Copy No. 97/63 Sheet No.1

Stamp \$3/-25.3.87

10

20

30

40

Stamp 50¢ Fee paid

FEDERATION OF MALAYA

13 **VIII** 63

Know All Men by these presents that I Abdul Cauder of Penang Trader in consideration of the sum of Dollars Five hundred paid by Frank Arthur Palmer for the purchase of the fee simple of the hereditaments intended to be hereby granted (the receipt whereof do hereby acknowledge) do hereby grant, release and confirm unto the said Frank Arthur Palmer in fee simple All the piece of land situate in the Division of Butterworth in the District of Bagen Ajam in Province Wellesley comprised in part of Government Indenture No. 4276 dated 10th November 1852 and being part of the land acquired right to by me the said Abdul Cauder by Deed Poll dated 8th August 1881 Registered No. 727 of 1881 Estimated to contain an area of Two square orlongs Seventy two square Jumbas and one hundred and twelve square feet and is bounded and measured as follows: East by Bagan Ajam Road about one hundred and ninety feet West by sea about Two hundred and nineteen feet North by land of the said Frank Arthur Palmer six hundred and forty feet and South by Mohamed Khamis six hundred and twenty five feet. Together with all ways, lights, sewers, watercourses, rights, privileges easements advantages and appurtenances whatsoever to the said hereditaments or any part thereof appurtaining, or with the same or any part thereof held, used or enjoyed or reputed as part thereof or appurtenant thereto and all the estate and interest in the said premises To Have and to hold the premises unto the said Frank Arthur Palmer to the use of the said Frank Palmer his heirs and assigns for And I do hereby covenant with the said Frank Arthur Palmer his heirs and assigns, that notwithstanding anything by me done, or knowingly suffered I now have power to grant and release all

Plaintiffs' Exhibits

AB 2.10

Certified Copy of Deed Poll Regd. No. 155 Volume XVII 24th March 1887

AB 2.10

Certified Copy of Deed Poll Regd.No. 155 Volume IIVX 24th March 1887 (continued)

and singular the said premises unto and to the use of the said Frank Arthur Palmer in fee simple, free from incumbrances And that all the premises may be quietly entered into, held and enjoyed by the said Frank Arthur Palmer his heirs and assigns without any interruption by me or any person lawfully or equitably claiming through me or in trust for me And that I and my heirs, executors and administrators and every person lawfully and equitably claiming through or in trust for I will, at all times at the cost of the said Frank Arthur Palmer his heirs or assigns execute and do all such assurances and things for further or better assuring all or any of the said premises to the use aforesaid.

In Witness Whereof I have hereunto set my hard and seal this twenty fourth day of March 1887.

Signed Sealed and delivered) in the presence of Sd:

Sd: W.A.B. Cullin

Sd: W.M. Cowan

Part of D. Lot 275 M.XIV

Subdivision not necessary Made by applicant

a r Date 13.8.63 Area of whole Lot = 17.3.06

Checked by Gopalak Sd: R.B.

Date 14.8.63 24.9.97

> Registered this 23rd day of March 1898 at 12.35 p.m. under Lot 275 M.XIV (Title of Govt.Ind. 4276) District Bagan Ajam P.W. in accordance with statement presented in Vol. XVII Page 463 No. 155.

> > Sd: H.A. Heard. Seal of Registrar Registrar of Deeds of Deeds Penang Panang.

Certified to be a TRUE COPY of the Deed registered No. 155 Volume 17 enrolled in this Registry on the 23rd day of March 1898

> Sd: Khoo Hock Seang Dy.Registrar of Deeds, Penang.

30

10

20

# COPY OF INDENTURE IN FAVOUR OF KHOO CHEW ENG REGD. NO. 138 VOLUME XII

Stamp: \$24/-

10

20

30

40

This Indenture made the 27th day of August 1897 Between Elvira Hogan of Penang Widow Executrix of the last Will and Testament of the late John Hogan deceased as well as in her own right of the one part and Khoo Chee Eng also of Penang of the other part. Whereas by an Indenture dated the 8th day of March 1887 (Regd. No. 2777 of 1894) and made between Frank Arthur Palmer of the one part and the said John Hogan as Trustee of Mrs. E. De Munnick of the other part the land and hereditaments hereinafter described and intended to be hereby conveyed were conveyed by the said Frank Arthur Palmer unto the said John Hogan in fee simple by way of mortgage for securing payment of the sum of Dollans Two Thousand One hundred (\$2,100/-) and interest thereon And Whereas by another Indenture dated the 8th day of Sept. 1893 (Regd. No. 2778 of 1894) and made between the said Frank Arthur Palmer of the one part and the said Elvira Hogan of the other part the same land and hereditaments were subject to the said mortgage firstly hereinbefore recited conveyed by the said Frank Arthur Palmer unto the said Elvira Hogan in fee simple by way of Mortgage for securing payment of the sum of Dollars Five Hundred (\$500/-) and interest thereon And Whereas the said John Hogan died on or about the 21st day of April 1888 after having duly executed his last Will and Testament whereby he appointed the said Elvira Hogan sole Executrix thereof and Probate whereof was on the 26th day of July 1888 granted by the Supreme Court of the Straits Settlement at Penang to the said Elvira Hogan And Whereas in Exercise of the power of Sale conferred by the Conveyancing and Law of Property Ordinance 1886 the said Elvira Hogan as such Executrix as aforesaid as well as in her own right has agreed to sell the said land and hereditaments hereinafter described to the said Khoo Chee Eng at the price of Dollars Four thousand (\$4,000,'-) Now This Indenture Witnesseth that in pursuance of the said agreement and in consideration of the sum of Dollars Four

Plaintiffs' Exhibits

AB 2.11

Copy of Indenture Regd.No. 138 Volume XII 27th August 1897

AB 2.11

Copy of Indenture Regd.No. 138 Volume XII 27th August 1897 (continued)

thousand (\$4,000/-) to Daniel Logan and Frederick John Caunter Ross of the firm of Logan & Ross Advocates and Solicitors as the present trustees of the said Mrs. E. De Munnieck paid by the Khoo Chew Eng on or before the Execution of these presents (the receipt whereof is hereby acknowledged) the said Elvira Hogan as such Executrix as aforesaid as well as in her own right as Mortgagee hereby conveys unto the said Khoo Chew Eng All that piece of land situate in the Division of Butterworth in the District of Bagan Ajam in Province Wellesley comprised in Govt. Indenture No. 4276 of 1852 being the whole of the land acquired right to by the said F.A. Palmer by Deed Poll Regd. No. 913 of 1895 which said piece of land is bounded and measured as therein described and is estimated to contain an area of about 11 orlongs 243 jumbas and 108 feet. To Hold the same unto and to the use of the said Khoo Chew In Witness whereof the said Eng in fee simple. parties have hereunto set their hands and seals the day and year first above written.

10

20

30

40

Signed Sealed and delivered )
by abovenamed- Sd: Elvira )
Hogan in the presence of: ) Sd: Elvira Hogan (L.S.)

Sd. R.A.P. Hogan.

On this 27th day of August 1897 before me Reginald A.P. Hogen a Solicitor of the Supreme Court of the Straits Settlements practising in the Strait Settlements personally appeared Elvira Hogen who of my own personal knowledge I know to be the identical person whose name Elvira Hogen is subscribed to the above written instrument and acknowledge that she had voluntarily executed this instrument.

Witness my hand and seal. Sd. Reginald R.A. Hogan (L.S.)

Part D. Lot 275
M.XIV
Subdivision not necessary
Area of whole lot.
A. R. P.
17 3 06
Sd. R.B.
23.9.97.

Registered this 28th day of September 1897 at 2-21 p.m. under Lot 275 M.XIV (Title Govt.Ind.4276) District Bagan Ajam P.W. in accordance with statement presented in Vol. XII Page 481 No. 138.

Sd. A.N. Henid.

Registrar of Deeds,

Penang.

(The Seal of the Registry of Deeds, Pg.)

Plaintiffs' Exhibits

AB 2.11

Copy of Indenture Regd. No. 138 Volume XII 27th August 1897 (continued)

#### EXHIBIT AB 2.12

COPY OF DEED POLL IN FAVOUR OF KHOO CHEW ENG REGD. NO. 139 VOLUME XII

Stamp: \$3/-

10

20

30

Know all men by these presents that I Frank Arthur Palmer at Penang in consideration of the sum of Dollars Five hundred (\$500/-) to me paid by Khoo Chew Eng also of Penang (the receipt whereof I hereby acknowledge) do hereby grant unto the said Khoo Chew Eng his heirs, executors, administrators and assigns ALL that piece of land messuages and hereditaments situate in the division of Butterworth in the District of Bagan Ajam in Province Wellesley being part of the land comprised in Government Indenture No. 4276 of 1852 containing an area of about Two Orlongs seventy two jumbas and One hundred and twelve square feet being part of Lot To Hold the same premises of Mukim unto and to the use of the said Khoo Chew Eng his heirs, Executors, Administrators and Assigns. Witness whereof I have hereunto set my hand and seal this 27th day of August in the year One thousand eight hundred and ninety seven (A.D.1897).

Signed Sealed and Delivered )
in the presence of:- ) Sd: F.A. Palmer
Sd: Edmund A.B. Jeremiah (L.S.)

On this 27th day of August A.D. 1897, before me Frederick J.C. Ross a Solicitor of the Supreme

AB 2.12

Copy of Deed Poll Regd. No. 139 Volume XII 27th August 1897

AB 2.12

Copy of Deed Poil Regd. No. 139 Volume XII 27th August 1897 (continued) Court of the Straits Settlements practising in the Strait Settlements Penang personally appeared Frank Arthur Palmer who of my own personal knowledge I know to be the identical person whose name "F.A. Palmer" is subscribed to the within written instrument and acknowledged that he had voluntarily executed this instrument.

Witness my hand and seal.

Sd. Frederick J.E. Ross (L.S.)

Solicitor, Penang.

Pt. D. Lot 275

Mukim XIV

Subdivision not necessary

Area of whole lot.

A. R. P.

17 3 06

Sd. R.B.

23.9.97.

Registered this 28th day of Sept. 1897 at 2-22 p.m. under Lot 275 M.XIV (Title Govt. Ind. 4276)
District Bagan Ajam P.W. in accordance with statement presented in Vol. XII Page 485 No. 139.

Sd. A.N. Henid

Registrar of Deeds, Penang.

(The Seal of Registry of Deeds, Pg.)

20

## CERTIFIED COPY OF DEED POLL IN FAVOUR OF LIM HUCK CHEOW REGD. NO. 46 VOLUME 113

Certified Copy No.153/63 Sheet No. 1

STAMP OFFICE 11 XII 63 PENANG

10

20

Stamp \$57/-17-2-03

FEE PAID

FEDERATION OF MALAYA

Stamp 50¢

Know All Men by these presents that We Lim Peik Keow and Lee Toon Tock of China Street, Penang the Executrix and Executor of the last Will of Khoo Chew Eng deceased in consideration of the sum of Dollars Nine thousand five hundred (\$9,500/-) to us paid by Lim Huck Cheow of Bagan Jermal, Province Wellesley planter (the receipt whereof we hereby acknowledge) do hereby grant unto the said Lim Huck Cheow his heirs executors administrators and assigns All those two (2) pieces of land messuages and hereditaments situate in the District of Bagan Ajam in Province Wellesley parts comprised in Government Indenture No. 4276 of 1852 and comprised in and acquired right to by the said Khoo Chew Eng deceased by Deeds Registered No. 139 of 1897 Vol. XII Page 485 and 138 of 1397 Vol. XII Page 481 which said lands together Estimated to contain a.s. area of A. 17 R. 3 P. 06.

#### Lot 275 Mukim XIV N.D.

To Have and To Hold the said premises unto and to the use of the said Lim Huck Cheow his heirs, executors, administrators and assigns for ever.

30 In Witness Whereof We have hereunto set out hands and seals this 18th day of February in the year One thousand nine hundred and three (A.D.1903)

> Signed Sealed and Delivered ) in the presence of :-

Sd: Arthur C. Capel

Sd: M. Sheriff

the mark & Seal of X L.S. Lim Peik Keow Executrix as aforesaid

Sd: Lee Toon Tock

Executor as aforesaid L.S.

Plaintiffs' Exhibits

AB 2.13

Certified Copy of Deed Poll Regd. No. 46, Volume 113 18th February 1903

AB 2.13

Certified Copy No. 153/63 Sheet No. 2

P.W. North

Lot 275 Mk. XIV

A. R. P. 17 3 06

> Sd. L.E.P.W. S.D.O. 5.3.03

Certified Copy of Deed Poll Regd. No. 46, Volume 113 18th February 1903 (continued)

Registered this 6th day of March 1903 at 2.01 p.m. Under Lot 275 Mukim XIV Title P.W. 4276

District North P.W. in accordance with Statement presented in Vol. CXIII Page 136 No. 46

Sd: - M. Hallifax

Registrar of Deeds, Penang.

(The Seal of The Registrar of Deeds Penang)

On this 18th day of February A.D. 1903, before me Arthur C. Capel a Solicitor of the Supreme Court of the Straits Settlements practising in the Straits Settlements personally appeared Lim Peik Keow and Lee Toon Tock who of my own personal knowledge I know to be the identical person whose names Lim Peik Keow as Executrix as aforesaid and Lee Toon Tock as Executor as aforesaid are subscribed to the within written instrument and acknowledged that they had voluntarily executed this instrument.

Witness my hand and Seal Sd. Arthur C. Capel Solicitor Penang.

(L.S.)

Certified to be a TRUE COPY of the Deed THE SEAL OF registered No. 46 Volume 113 THE REGISTRY enrolled in this Registry on the 6th OF DEEDS day of March 1903. PENANG.

Sd. Khoo Hock Seang
Dy. Registrar of Deeds, Penang.

Made by Applicant Date 4.12.63. Checked by A. David Date 9.12.63. 20

10

#### CERTIFIED COPY OF DEED POLL IN FAVOUR OF GOH GOH REGD. NO. 80 VOLUME 335

Stamp \$60/-9.7.13.

Stamp 50¢ FEE PAID

STAMP OFFICE 11 XII 63 PENANG.

FEDERATION OF MALAYA

Certified Copy No. 157/63 Sheet No. 1

Know all Men by these Presents that I Lim Huck Cheow of Datch Kramat Road, Penang, trader in consideration of the sum of Dollars Ten thousand (\$10,000/-) to me paid by Goh Goh of permatang Tengah Province Wellesley planter (the receipt whereof I hereby acknowledge) do hereby convey unto the said Goh Goh his heirs, Executors administrators and assigns All those two pieces of land messuages and hereditaments situate in the District of Ragen Ajam north of Province Wellesley part comprised in Indenture No. 4276 of 1852 acquired right to by me by Deed Poll dated 18th February 1903, Registered No. 46 of 1903 Volume CXIII Page 136 Estimated to contain an area of A 17 R 3 P 06 and known as Lot 275 Mukim XIV Together with five attap houses thereon.

To Have and To Hold the said premises unto and to the use of the said Goh Goh his heirs, Executors, Administrators and assigns for ever.

In Witness Whereof I have hereunto set my Hand and Seal this 8th day of July in the year one thousand nine hundred and thirteen (A.D.1913)

Signed Sealed and Delivered in the presence of :-Sd:

Sd:

Sd: Jno. J. Jambu

Sd: Pawanchee

P.W. North Mukim 14

Lot 275 17 3 **0**6

L.S.

Sd: C.H.G.C. D.O.B.

Exhibits

Plaintiffs'

AB 2.14

Certified Copy of Deed Poll Regd. No. 80 Volume 335 8th July 1913

10

20

Registered this 31st day of July 1913 at 12.34 p.m. Under Lot 275 Mk. XIV.

AB 2.14

Certified Copy of Deed Poll Regd. No. 80 Volume 335 8th July

(continued)

1913

Title Ind. 4276
District North P.W. in accordance with Statement presented in Vol. CCCXXXV Page 210 No. 80.

Sd: HABERT C. SELLS Registrar of Deeds, Penang.

(The Seal of The Registrar of Deeds Penang)

On this 8th day of July A.D. 1913, before me H.H. aboorlcader a Solicitor of the Supreme Court of the Straits Settlements practising in the Settlements personally appeared Lim Huck Cheow who from information given to me by trustworthy and respectable persons viz:— Lim Hong Thean of Permatang Toh Jayah P.W. and Pawan Chee of Penang Street, Penang I verily believe to be the identical person whose name "Lim Huck Cheow" in Chinese Characters is subscribed to the within written instrument and acknowledged that he had voluntarily executed this instrument.

Witness my hand and Seal

(Signed)

H.H. abdoolcader (L.S.)
Solicitor,
Penang.

Certified to be a TRUE COPY Made by Applicant of the Deed Date 4.12.63. registered No. 80 Volume 335 Checked by A. David enrolled in this Registry on the 31st Date 9.12.63 day of July 1913

Sd. Khoo Hock Seang
Dy. Registrar of Deeds, Penang.

THE SEAL OF THE REGISTRY OF DEEDS PENANG.

10

20

### CERTIFIED COPY OF STATUTORY RECONVEYANCE IN FAVOUR OF GOH GOH REGD. 187 VOLUME 555

Stamp 50 STAMP OFFICE 11 XII 63 PENANG.

Stamp \$1/-24/1/23

Certified Copy No. 158/63 Sheet No. 1

This Indenture of Statutory Reconveyance made 10 the 22nd day of January A.D. 1923 Between Alagapah Chitty son of Aroonasalam Chetty money lender of the firm "Shavena Navena Ana Ana Lana" of Penang (hereinafter termed "the Mortgagee") of the one part and Goh Goh alias Gawe Goh of Permatang Tengah, P. Wellesley planter (hereinafter termed "the Surety") of the other part; Supplemental to an Indenture of Statutory Mortgage dated 13th May, 1918, Registered No. 40 Vol. CCCCXLII of 1918 and made between one Lim Hong Team (the Mortgagor) 20 of the first part, the Surety as Surety of the second part and the Mortgagee of the third part, Whereas there is still remaining a balance sum of Dollars One thousand Seven hundred (\$1,700/-) being principal money and interest due under that Indenture after the sales of the lands belonging to the said Mortgagor Lim Hong Team and known as Lots 909II, 936 and 933 Mukim X P.W. North, also comprised in the said Indenture at an auction held on the 3rd January 1923. Now this 30 Indenture Witnesseth that in Consideration of the premises and in consideration of the said sum of \$1,700/- and interest now paid by the Surety to the Mortgagee (the receipt whereof is hereby acknowledged) he the Mortgagee doth hereby reconvey unto the Surety All the lands and premises situate in the District of P.W. North Mukim XIV (I) Indenture No. 4276 Lot 275 (II) Indenture No. 4544 Lot 485 and (III) Indenture No. 4544 Lot 498 now vested in the said Mortgagee 40 under the said Indenture.

To Hold to the Surety Goh Goh alias Gawe Goh discharged from all principal money and interest secured by and from all claims and demands under the said Indenture.

Plaintiffs' Exhibits

AB 2.15

Certified Copy of Statutory Reconveyance Regd. No. 187 Volume 555 22nd January 1923

In Witness Whereof the said parties have hereunto set their hands and seals at Penang the day and year first hereinbefore written.

AB 2.15

Certified Copy No. 158/63 Sheet No. 2

Certified Copy of Statutory Reconveyance Regd. No. 187 Volume 555 22nd January 1923 (continued) Signed Sealed and Delivered)
in the presence of:Sd: A.M. Ismail
Clerk to Mr. A.C. Capel.
P.W. North
Mukim XIV

A. R. P.

Lot 275 = 17 3 06

485 = 1 2 02

498 = 9 3 24

S. N. K. C. L. R. 6. 2. 23

Registered this 3rd day of April 1923 at 11.50 a.m. Under Lots 275, 485 & 498 MK. XIV. Title Inds. 4276 & 4544
District North P.W. in accordance with Statement presented in Vol. DLV Page 709 No. 187.

Sd:- G.B. Baptist
Deputy Registrar of Deeds,
Penang.

(The Seal of The Registrar of Deeds)
Penang

Certified Copy No. 158/63 Sheet No. 3

On this 22nd day of January A.D. 1923, before me Arthur C. Capel a Solicitor of the Supreme Court of the Straits Settlements, practising in the Straits Settlements, Penang, personally appeared, Alagapah Chetty who of my own personal knowledge I know to be the identical person whose name Shavena Niavena Ana Ana Iana Alagapah Chetty in Tamil is subscribed to the within written instrument and acknowledged that he had voluntarily executed this instrument.

Witness my hand and seal (L.S.)
Sd:- Arthur C. Capel
Solicitor, Penang.

40

30

10

Made by Applicant Date 4.12.63.

Checked by A. David

Date 9.12.63.

Certified to be a TRUE COPY of the Deed registered No. 187 Volume 555 enrolled in this Registry on the 3rd day of April 1923.

Sd: Khoo Hock Seang

Dy. Registrar of Deeds, Penang. Plaintiffs' Exhibits

AB 2.15

Certified Copy of Statutory Reconveyance Regd. No. 187 Volume 555 22nd January 1923 (Continued)

10

## EXHIBIT AB 2.16

CERTIFIED COPY OF ORDER OF COURT MADE IN O.S. 1934 NO. 104 REGD. No.107 VOLUME 783

Stamp 50¢ STAMP OFFICE 11 XII 63 PENANG.

Certified Copy No. 159/63 Sheet No. 1

Originating Summons 1934 No. 104

In the Supreme Court of the Straits Settlements Settlement of Penang

20 In the Matter of the Will of Goh Eng Goh alias Gawe Goh alias Goh Goh deceased

and

In the Matter of Ordinance No. 36 (L.S.) (Conveyancing and Law of Property)

and

In the Matter of Goh Cheng Ee and Goh Cheng Chuan

Applicants

Before Mr. Justice Whitley.

In Chambers

Upon the application of Goh Cheng Ee and Goh Cheng

AB 2.16 Certified Copy of Court Order Regd. No. 107 Volume 783 31st August 1934

AB 2.16

Certified Copy of Court Order Regd. No. 107 Volume 783 31st August 1934 (continued) Chuan the applicants abovenamed made by way of Originating Summons this day and upon reading the joint affidavit of the said applicants sworn to on the 17th day of August 1934 and filed herein on the 18th day of August 1934 and upon hearing what was alleged by the Solicitor for the applicants It Is Ordered that the applicants be allowed to sell and convey Lots 275(1) and 498 Mukim 14 Northern District Province Wellesley either in parcels or in entirety at a price not below \$357/-an acre.

10=

Dated this 31st day of August 1934.

By Order.

Sd: Tan Hock Aun

Ag. Registrar

Certified Copy No. 159/63 Sheet No. 2

P.W. North Mk.14

Lot 275(1) 498 A. R. P. 16 3 10 9 3 10

20

Sd:- C.E. Robless

A. C. L. R. B'worth

13.3.35.

Registered on the 20th day of March 1935 at 2.15 p.m. Under Lots 275(1) and 498 Mukim 14 Title Inds. 4276 and 4544 District North P.W. in accordance with Statement presented in Vol. 783 Page 425 No. 107.

Sd:- Hector V. d'Aranjo Registrar of Leeds, Penang. (The Seal of The Registrar of Deeds Penang)

Certified to be a TRUE COPY Made by Applicant of the Deed registered No.107 Date 4.12.63
Volume 783 enrolled in this Checked by A. David

Date 9.12.63.

Registry on the 20th day of March 1935.

Sd: Khoo Hock Seang
Dy. Registrar of Deeds, Penang.

THE SEAL OF THE REGISTRAR OF DEEDS PENANG.

40

# CERTIFIED COPY OF CONVEYANCE IN FAVOUR OF M. GOH REGD. NO. 60 VOLUME 785

Stamp 50¢ STAMP OFFICE 11 XII 63 PENANG.

10

20

30

Stamp \$6/-11.3.35.

Certified Copy No. 156/63 Sheet No. 1

This Indenture made the 11th day of March 1935 Between Gob Cheng Ee and Gob Cheng Chuan the executors of the Estate of Gob Eng Gob alias Gob Gob alias Gawe Gob (deceased) of Bagan Ajam, P.W. (hereinafter called the Vendors) of the one part and M. Gob of Sumybeach, Butterworth (hereinafter called the Purchaser) of the other part Witnesseth that in consideration of the sum of Dollars Nine hundred and twenty eight only (\$928/-) paid by the Purchaser to the Vendors on or before the execution of these presents (the receipt whereof the Vendors hereby acknowledge) the Vendors hereby convey unto the Purchaser All the land and hereditaments more particularly described in the Schedule hereto To Hold the same unto the Purchaser in fee simple.

## The Schedule above referred to

All that piece of land messuages and hereditaments situate in the Northern District of Province Wellesley comprised in Indenture No. 4276 estimated to contain an area of 2 acres 0 rood 10 poles and known as Lot 275(3) Mukim 14 together with all the attap houses thereon.

In Witness Whereof the parties hereto have hereunto set their hands and seals the day and year first above written.

Signed Sealed and Delivered)
in the presence of :- Sd:- (L.S.)
Sd:- G.H. Goh, Sd:- (L.S.)

Solicitor, Penang. Plaintiffs' Exhibits

AB 2.17

Certified Copy of Conveyance Regd. No.60 Volume 785 11th March 1935

Certified Copy No. 156/65 Sheet No. 2

P.W. North

Mukim 14

AB 2.17

Certified Copy of Conveyance Regd. No.60 Volume 785 11th March 1935 (continued) Lot

275(3)

Sd: C.E. Robless

A. C. L. R. B'worth 22.3.35.

Registered on the 24th day of April 1935 at 11.31 a.m. Under Lot 275(3) Mukim 14 Title Ind. 4276

Α.

2

District North P.W. in accordance with Statement presented in Vol. 785 Page 237 No. 60.

Sd: Hector V. d'Aranjo Registrar of Deeds, Penang.

R. P.

10

0

(The Seal of The Registrar of Deeds Penang)

Certified Copy No. 156/63 Sheet No. 3

On this 11th day of March 1935, before me Guan Ho Goh a Solicitor of the Supreme Court of the Straits Settlements practising in the Straits Settle- 20 ments, personally appeared Goh Cheng Ee and Goh Cheng Chuan of my own personal knowledge I know to be the identical persons whose names Goh Cheng Ee and Goh Cheng Chuan in Chinese Characters are subscribed to the within written instrument and acknowledged that they had voluntarily executed this instrument.

Witness my hand and Seal

Sd: G.H. Goh Solicitor, Penang.

(L.S.)

Made by Applicant Date 4.12.63 Checked by A. David Date 9.12.63

Certified to be a TRUE COPY of the Deed registered No. 60 Volume 785 enrolled in this Registry on the 24th day of April 1935.

Sd: Khoo Hock Seang

Dy. Registrar of Deeds, Penang.

THE SEAL OF THE REGISTRY OF DEEDS, PENANG.

30

# CERTIFIED COPY OF CONVEYANCE IN FAVOUR OF CHEW KOK KIN AND KIAR ENG COAY (LOT 275(3))

Certified Copy No. 155/63 Sheet No. 1

Stamped \$16-50 5.7.38

10

20

30

Stamp 50¢ STAMP OFFICE 11 XII 63 PENANG. Plaintiffs' Exhibits

AB 2.18

Certified Copy of Conveyance (Lot 275(3)) 23rd June 1938

This Indenture made the 23rd day of June 1938
Between M. Goh of Sunnybeach Butterworth Province
Wellesley (hereinafter called the Vendor) of the one
part and Chew Kok Kin and Kiar Eng Goay husband and
wife of 241 Beach Street Penang (hereinafter called
the Purchasers) of the other part Witnesseth that in
consideration of the sum of Dollars Two thousand and
seven hundred (\$2,700/-) paid by the Purchasers to
the Vendor on or before the execution of these
presents (the receipt whereof the Vendor hereby
acknowledges) the Vendor hereby conveys unto the
Purchasers All the land and hereditaments more
particularly described in the Schedule hereto To
Hold the same unto the Purchasers as joint tenants.

## The Schedule above referred to

All that piece of land and hereditaments situate in the Northern District of Province Wellesley comprised in Indenture No. 4276 and conveyed unto the Vendor by an Indenture dated the 11th day of March 1935 (Registered No. 60 Volume 785) which said piece of land is known as Lot 275(3) Mukim 14 and is estimated to contain an area of 2 acres and 10 poles.

In Witness Whereof the parties hereto have hereunto set their hands and seals the day and year first above written.

Signed Sealed and Delivered ) in the presence of :- ) Sd: M. Goh (L.S.)

Sd:- G. H. Goh Solicitor, Penang.

Certified Copy No. 155/63 Sheet No. 2

P.W. North Mukim 14

AB 2.18

Certified Copy of Conveyance (Lot 275(3)) 23rd June 1938 : (continued) Lot

A. R. P.

275(3)

2 0 10

Sd: S.T. Stewart

f. C. L. R. P.W.

14.7.38.

Registered on the 22nd day of July 1938 at 12.13 p.m. Under Lot 275(3) Mk. 14 Title Ind. 4276

District North P.W. in accordance with statement presented in Vol. 832 Page 565 No. 143.

Sd: Hector V. d'Aranjo Registrar of Deeds, Penang.

(The Seal of The Registrar of Deeds Penang)

Certified Copy No. 155/63 Sheet No. 3

On this 23rd day of June 1938 before me Guan Ho Goh an Advocate & Solicitor of the Supreme Court of the Straits Settlements practising in the Straits Settlements, personally appeared M. Goh who of my own personal knowledge I know to be the identical person whose name M. Goh is subscribed to the within written instrument and acknowledged that she had voluntarily executed this instrument at Butterworth.

Witness my hand Sd: G.H. Goh

Certified to be a TRUE COPY of the Deed registered No. 143 Volume 832 enrolled in this Registry on the 22nd day of July 1938.

Sd: Khoo Hock Seang

Dy. Registrar of Deeds, Penang.

Made by Applicant Date 4.12.63 Checked by A. David Date 9.12.63. THE SEAL OF THE REGISTRY OF DEEDS PENANG 30

20

## CERTIFIED COPY OF CONVEYANCE IN FAVOUR OF GOH CHENG EE AND 3 OTHERS REGD.NO.62 VOL.837

Stamp \$5/-7.11.38.

Stamp 50¢ STAMP OFFICE 11 XII 63 PENANG.

Certified Copy No.154/63 Sheet No.1

This Indenture is made the 5th day of November, 1938 Between Goh Cheng Ee and Goh Cheng Chuan both of Butterworth, P.W. (hereinafter called the Executors) of the one part and Goh Cheng Ee, Goh Cheng Chuan, Goh Seng Seng and Goh Seng Soo all also of the same place (hereinafter called the Devisees) of the other part.

Whereas Goh Eng Goh alias Gawe Goh alias Goh Goh late of Batang Tengah, P.W. (hereinafter called the Testator) duly made his Will dated the 14th day of April, 1923 and appointed the Executors to be the Executors thereof and after giving certain specific and pecuniary legacies and making certain specific devises, devised and bequeathed the residue of all his property to Goh Cheng Ee, Goh Cheng Chuan, Goh Seng Seng and Goh Seng Soo in equal shares.

And Whereas the Testator died on the 20th day of June, 1923 without having revoked or altered his said Will and the said Will was on the 12th day of September, 1923 duly proved in the Registry of the Supreme Court, Penang by the Executors (Probate Reg. No. 40 Volume DLXX).

And Whereas at the date of his death the Testator was entitled inter alia to the land and hereditaments specified in the Schedule hereto in fee simple but subject to an Indenture of Statutory Mortgage dated the 22nd day of January 1923 (Reg. No. 188 Vol. DLV) for the sum of \$6,700/-)

And Whereas the Executors had paid off the Mortgage debt and interest and had obtained a reconveyance dated the 11th day of January, 1935 (Reg. No.100 Vol. 783) of the mortgage property.

Plaintiffs' Exhibits

AB 2.19

Certified Copy of Conveyance Regd. No.62 Volume 837 5th November 1938

30

10

20

AB 2.19

Certified Copy of Conveyance Regd. No.62 Volume 837 5th November 1938 (continued) And Whereas the Devisees have all attained the age of 21 years.

And Whereas the Executors have duly paid all funeral and testamentary expenses of the Testator and all the debts which have come to their knowledge and they have also paid the pecuniary and satisfied the specific bequests and devises in the said Will contained.

And Whereas the said hereditaments described in the Schedule hereto are now vested in the Executors upon trust to sell the same and liberty to sell and convey the said hereditaments was also allowed to the Executors by an Order of the High Court, Penang dated the 31st day of August, 1934 (Reg. No. 107 Vol. 787).

10

20

30

And Whereas the said Goh Cheng Ee, Goh Cheng Chuan, Goh Seng Seng and Goh Seng Soo desire to terminate the said trust for sale and in stead thereof to make a partition thereof of the said hereditaments into four equal parts in severalty.

And Whereas the Devisees have requested the Executors to assent to the residuary devise as in the manner herein mentioned.

Now this Indenture Witnesseth as follows :-

- 1. In consideration of the premises the Executors as personal representatives of the Testator hereby assent and convey unto the said Goh Cheng Ee, Goh Cheng Chuan, Goh Seng Seng and Goh Seng Soo All the land and hereditaments more particularly described in the Schedule hereto To Hold the same unto the said Goh Cheng Ee, Goh Cheng Chuan, Goh Seng Seng and Goh Seng Soo in fee simple as tenants in common.
- 2. The said Goh Seng Seng and Goh Seng Soo for themselves and their successors in title hereby release the Executors and their estates from all actions, claims and proceedings in respect of the said residuary estate of the Testator or the trusts affecting the same.

# The Schedule above referred to

All that piece of land and hereditaments situate 40

in the Northern District of Province Wellesley comprised in Indenture No. 4276 which said piece of land is known as Lot 275(1) Mukim 14 and is estimated to contain an area of 7 acres 3 roods and 36 poles.

In Witness Whereof the parties hereto have hereunto set their hands and seals the day and year first above written.

Signed Sealed and Delivered) Sd:-(L.S.) in the presence of :-Sd:-Sd:-Sd:-Sd:-

> The right thumb print and seal of Goh Seng Soo (L.S.)

> > P.

P. W. North

Mukim 14

Lot R. Α. 275<sup>1</sup> 3 36

Sd:- S.G. Stewart

f. C. L. R. P.W. 10.11.38.

Registered on the 30th November 1938 at 3.09 p.m. Under Lot Nos. and Titles given in the Schedule presented in Volume 837 Page 245 No. 62.

Sd: J. L. Harvey

Registrar of Deeds, Penang.

(The Seal of The Registrar of Deeds Penang)

On this 5th day of November 1938 before me Beng Hong Oon an Advocate & Solicitor of the Supreme Court of the Straits Settlements practising in the Straits Settlements personally appeared Goh Cheng Ee, Goh Cheng Chuan, Goh Cheng Seng and Goh Seng Soo who from information given to me by trustworthy and respectable persons, viz:- Ooi Kim Leong and Tan Cheow both of Butterworth, P.W., I verily believe to be the identical persons whose

Plaintiffs' Exhibits

AB 2.19

Certified Copy of Conveyance Regd.No.62 Volume 837 5th November 1938 (continued)

20

30

AB 2.19

Certified Copy of Conveyance Regd.No.62 Volume 837 5th November 1938 (continued) names Goh Cheng Ee, Goh Cheng Chuan and Goh Cheng Seng in Chinese characters and Goh Seng Soo by his right thumb print and seal are subscribed to the within written instrument and acknowledged that they had voluntarily executed this instrument at Bukit Mertajam, P.W.

Witness my hand

Sd: B.H. Oon

Advocate & Solicitor,

Penang.

10

Made by Applicant Date 4.12.63. Checked by A. David Date 9.12.63. Certified to be a TRUE COPY of the Deed registered No. 62 Volume 837 enrolled in this Registry on the 30th day of November 1938.

Sd: Khoo Hock Seang
Dy. Registrar of Deeds,

Penang.

AB 2.20

# EXHIBIT AB 2.20

Conveyance Regd. No. 32 Volume 858 14th June 1940

# CONVEYANCE IN FAVOUR OF TAN GEOK KIM REGD. NO. 32 VOLUME 858

Stamp \$24/-Penang.

This Indenture made the 14th day of June, 1940
Between Goh Cheng Chuan of Bagan Jermal, Butterworth,
Province Wellesley (hereinafter called the Vendor)
of the one part and Tan Geok Kim (spinster) also of
Bagan Jermal, Butterworth, Province Wellesley
(hereinafter called the Purchaser) of the other part
Witnesseth that in consideration of the sum of
Dollars Three thousand only (\$3,000/-) paid by the
Purchaser to the Vendor on or before the execution
of these presents (the receipt whereof the Vendor
hereby acknowledges) the Vendor hereby conveys unto
the Purchaser All the land and hereditaments more
particularly described in the Schedule hereto To

30

hold the same unto the Purchaser in fee simple.

## The Schedule above referred to

All the one undivided fourth (1/4) share right title and interest in and to all that piece of land messuages and hereditaments situate in the Northern District of Province Wellesley comprised in Indenture No. 4276 which said piece of land is known as Lot 2751 Mukim 14 and is estimated to contain an area of 7 acres 3 roods and 36 poles.

In Witness Whereof the parties hereto have hereunto set their hands and seals the day and year first above written.

Signed Sealed and Delivered) Sd: in the presence of

L.S.

Sd: Sd:

On this 14th day of June, 1940, before me Beng Hong Oon, an Advocate and Solicitor of the Supreme Court of the Straits Settlements, practising in the Straits Settlements, personally appeared Goh Cheng Chuan who from information given to me by trustworthy and respectable persons, Viz: Ooi Kin Leong of Sungei Puyu, Butterworth, P.W. and Goh Cheng Ee of Bagan Jermal, Butterworth, P.W. I verily believe to be the identical person whose name Goh Cheng Chuan in Chinese characters is subscribed to the within written instrument and acknowledged that he had voluntarily executed this instrument at Bukit Mertajam, P.W.

Witness my hand

Sd: B. H. Oon

Advocate & Solicitor, Penang.

P.	W.	Nort1	<u>1</u>	
Mukim		14		
Lot		а	r	p
275 <sup>1</sup>	_	7 .sh:)	3	36
(	und.	.sh:)		

Sd: f. C. L. R., P.W. 20.6.40. Plaintiffs' Exhibits

AB 2.20

Conveyence
Regd. No.
32 Volume 858
14th June
1940
(continued)

20

30

196.

Plaintiffs' Exhibits Registered on the 6th July, 1940 at 11.12 a.m. Under Lot Nos. and Titles given in the Schedule presented in Volume 858 Page 125 No. 32.

AB 2.20

Sd:

Conveyence Regd. No. 32 Volume 858 14th June 1940 (continued)

Deputy Registrar of Deeds,

Penang.

Dated this 14th day of June, 1940

Plaintiffs' Exhibits

AB 2.20

A.

AD 2.020

Conveyence
Regd. No.
32 Volume 858
14th June
1940
(continued)

Goh Cheng Chuan

to

Tan Geok Kim

#### CONVEYANCE

LIM & OON, Solicitors, 287 Cross Street, Bukit Mertajam, Province Wellesley.

Registered on the 6th July, 1940 at 11.12 a.m. Under Lot Nos. and Titles given in the Schedule presented in Volume 858 Page 125 No. 32.

Sd.

L.S.

Deputy Registrar of Deeds, Penang.

AB 2.21

Conveyence Regd. No.38 Volume 861 26th August 1940

## EXHIBIT AB 2.21

# CONVEYANCE IN FAVOUR OF NG KHOEN KIOEN REGD. NO. 38 VOLUME 861

Stamp \$24/-Penang

This Indenture made the 26th day of August 1940 Between Goh Cheng Seng alias Goh Seng Seng of Bagan Jermal, Butterworth, Province Wellesley (hereinafter called the Vendor) of the one part and Ng Khoen Kioen also of the same place aforesaid (hereinafter called the Purchaser) of the other part Witnesseth that in consideration of the sum of Dollars Three thousand (\$3,000/-) only paid by the Purchaser to the Vendor on or before the execution of these presents (the receipt whereof the Vendor hereby acknowledges) the Vendor hereby conveys unto the Purchaser All the land and hereditaments more particularly described in the Schedule hereto To hold the same unto the Purchaser in fee simple.

## The Schedule above referred to

All that the one undivided fourth (1/4) share right title and interest in and to all that piece of land messuages and hereditaments situate in the Northern District of Province Wellesley comprised in Indenture No. 14276 which said piece of land is known as Lot 275 Mukim 14 and is estimated to contain an area of 7 acres 3 roods and 36 poles.

In Witness Whereof the parties hereto have hereunto set their hands and seals the day and year first above written.

Signed Sealed and Delivered)
in the presence of Sd: L.S.
The right thumb print
of Lim Siew Geok (f)
Sd.

On this 26th day of August 1940, before me, Beng Hong Oon an Advocate and Solicitor of the Supreme Court of the Straits Settlement, practising in the Straits Settlements, personally appeared Goh Cheng Seng alias Goh Seng Seng who 10

20

**7**(

**3**0

from information given to me by the trustworthy and respectable persons, viz:- Lim Siew Geok (f) and Lim Eng Soon both of Butterworth, P.W., I verily believe to be the identical person whose name Goh Cheng Seng in Chinese characters is subscribed to the within written instrument and acknowledged that he had voluntarily executed this instrument at Butterworth, P.W.

Plaintiffs' Exhibits

AB 2.21

Conveyance Regd. No.38 Volume 861 26th August 1940 (continued)

Witness my hand

10

Sd: B. H. Oon

Advocate & Solicitor

Penang.

P. W. North

Mukim 14

Lot 275<sup>1</sup>

a. r. p.

7 3 36

(und. Sh:)

Sd:

C. L. R., P. W.

29.8.40

20

Registered on the 6th September 1940 at 3.01 p.m. Under Lot Nos. and Titles given in the Schedule presented in Volume 861 Page 149 No. 38.

Sd:

Deputy Registrar of Deeds, Penang.

Dated this 26th day of August, 1940

AB 2.21

Conveyance Regd. No.38 Volume 861 26th August 1940 (continued) Goh Cheng Seng alias Goh Seng Seng

to

Ng Khoen Kioen

CONVEYANCE

LIM & OON,
Solicitors,
287 Cross Street,
Bukit Mertajam,
Province Wellesley.

10

Registered on the 6th September 1940 at 3.01 p.m. Under Lot Nos. and Titles given in the Schedule presented in Volume 861 Page 149 No. 38

Sã.

REGISTRAR OF DEEDS PENANG.

# CONVEYANCE IN FAVOUR OF NG KHOEN KIOEN REGD. NO. 76 VOLUME 865

Stamp \$24/-28.11.40 Penang.

10

20

This Indenture made the 27th day of November, 1940 Between Goh Cheng Ee of Bagan Jermal, Butterworth, P.W. (hereinafter called the Vendor) of the one part and Ng Khoen Kioen also of Bagan Jermal, Butterworth, P.W. (hereinafter called the Purchaser) of the other part Witnesseth that in consideration of the sum of Dollars Three thousand (\$3,000/-) only paid by the Purchaser to the Vendor on or before the execution of these presents (the receipt whereof the Vendor hereby acknowledges) the Vendor hereby conveys unto the Purchaser All the land and hereditaments more particularly described in the Schedule hereto To hold the same unto the Purchaser in fee simple.

## The Schedule above referred to

All the one undivided fourth (1/4) share right and title and interest in and to all that piece of land messuages and hereditaments situate in the Northern District of Province Wellesley comprised in Indenture No. 4276 which said piece of land is known as Lot 2751 Mukim 14 and is estimated to contain an area of 7 acres 3 roods and 36 poles.

In Witness Whereof the parties hereto have hereunto set their hands and seals the day and year first above written.

Signed Sealed and Delivered) Sd: in the presence of Sd:

B.H. Oon Solicitor

Sd:

On this 27th day of November, 1940 before me, Beng Hong Ocn, an Advocate and Solicitor of the Supreme Court of the Straits Settlements, practising in the Straits Settlements, personally

L.S.

Plaintiffs' Exhibits

AB 2.22

Conveyance Regd.No.76 Volume 865 27th November 1940

AB 2.22

Conveyance Regd.No.76 Volume 865 27th November 1940 (continued)

Witness my hand

Sd: B.H. Oon

Advocate & Solicitor,

Penang.

10

P. W. North

Mukim 14

Lot 275<sup>1</sup> a r n 7 3 36

(und: Sh.)

Sd:

C. L. R., P.W.

3.12.40.

Registered on the 10th December 1940 at 10.41 a.m. Under Lot Nos. and Titles given in the Schedule presented in Volume 865 Page 301 No. 76.

Sd

Deputy Registrar of Deeds, Penang.

DATED this 27th day of November 1940

Plaintiffs' Exhibits

AB 2,22

HD 2,22

g Lie

Conveyance Regd.No.76 Volume 865 27th November

1940

(continued)

Goh Cheng Ee

to

Ng Khoen Kioen

#### CONVEYANCE

IM & OON, Solicitors, 287 Cross Street, Bukit Mertajam, Province Wellesley.

Registered on the 10th December 1940 at 10.41 a.m. Under Lot Nos. and Titles given in the Schedule presented in Volume 865 Page 301 No. 76

Sd:

Deputy Registrar of Deeds, Penang.

### EXHIBIT AB 2.23

AB 2.23

OF LIM BENG HONG - LOT 275(1) - 2 SHARE REGD. NO. 59 VOLUME 893

Certified Copy of Conveyance Regd.No.59 Volume 893 9th August 1904

STAMP OFFICE Stamp \$28.00 Stamp 50 10.8.04. 11 XII 63 PENANG.

Certified Copy No. 151/63 Sheet No. 1

(sic)

This Indenture made the 9th day of August 2604 Between Goh Seng Soo of Bagan Jermal, Province Wellesley (hereinafter called the Vendor) of the one part and Lim Beng Hong of No. 5 Bangkok Lane, Penang, married woman (hereinafter called the Purchaser) of the other part Witnesseth that in Consideration of the sum of Dollars Two thousand eight hundred (\$2,800/-) only paid by the Purchaser to the Vendor on or before the execution of these presents (the receipt whereof the Vendor hereby acknowledges) the Vendor hereby conveys unto the Purchaser All the land and hereditaments more particularly described in the Schedule hereto To Hold the same unto the Purchaser in fee simple.

## The Schedule above referred to

All that the one undivided fourth (1/4) share right title and interest in and to All that piece of land and hereditaments situate in the Northern District of Province Wellesley comprised in Indenture No. 4276 which piece of land is known as Lot 275(1) Mukim 14 estimated to contain an area of 7 acres 3 roods and 36 poles and was conveyed to the Vendor by a Devise dated the 5th day of November 1938 (Regd. No. 62 Vol. 857)

In Witness Whereof the parties hereto have hereunto set their Hands and Seals the day and year first above written.

Signed Sealed and Delivered ) R.T.P. and Seal of in the presence of :- ) Goh Seng Soo

Sd:-Sd:- Lim Chuan Teik (L.S.)

40

30

10

Registered on the 26th August 2604(sic) at 11.40 a.m. Under Lot Nos. and Titles given in the Schedule presented in Volume 893 Page 233 No. 59

Plaintiffs' Exhibits

Sd: Haji Murshid

(The Seal of The Registrar of Deeds Penang)

Registrar of Deeds. Penang.

AB 2.23 Certified

Copy of Conveyance Regd.No.59 Volume 893 9th August 1904 (continued)

# Mk. 14 P. W. North

Lot 275(1) A. R. P. 7 3 36 (1/4

und.sh.)

10

(Chop) Guncho B'worth 14.8.2604(sic) P.W.N.32

Transaction in the following property is hereby permitted within 3 months from the date hereof:-

Name of Vendor

Goh Seng Soo of Bagan

Jermal, P.W.

Name of Purchaser

Lim Beng Hong of 5 Bangkok Lane, Penang.

Nature of Transaction 20

Conveyance

Lot/Mukim/T.S.No. & Area

Lot 275(1) Mukim 14 P.W.N. (1/4 und. sh.)

House No. & Locality

Amount of consideration \$2,800.00

> Dated this 2nd day of August 2604 (sic)

Conveyance d/- 9.8.04

presented for endorsement

(Chop)

(Chop)

(Chop) Guncho B'worth

Zaimukacho Penang Shu Seicho

14.8.04.

AB 2.23

Certified Copy of Conveyance Regd.No.59 Volume 893 9th August 1904 (continued) On this 9th day of August 2604, (sic) before me, G.M. Yusoff Magistrate officiating at Butterworth personally appeared Goh Seng Soo of Bagan Jermal, P.W. who from information given to me by trust-worthy and respectable persons, viz:- Goh Cheng Ee of 2311 Bagan Ajam, Butterworth and Lim Chuan Teik of 152 Kampong Bengali, Butterworth I verily believe to be the identical person whose name "Goh Seng Soo" by his right thumb print and Seal and subscribed to the within written instrument and acknowledged that he had voluntarily executed this instrument at Butterworth, Province Wellesley.

10

Witness my hand

Sd: G.M. Yusoff Magistrate Butterworth.

Certified to be a TRUE COPY of the Deed registered No. 59 Volume 893 enrolled in this Registry on the 26th day of August 2604 (sic)

Made by Applicant Date 4.12.63 Checked by A. David Date 9.12.63.

20

Sd: Khoo Hock Seang

Dy. Registrar of Deeds, Penang.

THE SEAL OF THE REGISTRY OF DEEDS PENANG.

AB 2.24

#### EXHIBIT AB 2.24

Conveyance Regd.No.147 Volume 903 26th June 1947 CONVEYANCE IN FAVOUR OF BENG HONG OON (LOT 275(3)) REGD.NO. 147 VOLUME 903

Stamp \$34.00 26.VI 47 STAMP OFFICE PENANG

30

This Indenture made the 26th day of June 1947

Between Chew Kok Kin and Kiar Eng Goay of 241 Beach Street Penang husband and wife (hereinafter called the Vendors) of the one part and Beng Hong Oon of Butterworth, married woman, (hereinafter called the Purchaser) of the other part Witnesseth that in consideration of the sum of Dollars Four thousand and one hundred and twenty five (\$4125/-) only paid by the Purchaser to the Vendors on or before the execution of these presents (the receipt whereof the Vendors hereby acknowledge) the Vendors hereby convey unto the Purchaser all the land and hereditaments more particularly described in the Schedule hereto To hold the same unto the Purchaser in fee simple.

#### Plaintiffs' Exhibits

AB 2.24

Conveyance Regd.No.147 Volume 903 26th June 1947 (continued)

#### The Schedule above referred to

10

20

30

40

All that the one piece of land messuages and hereditaments situate in the Northern District of Province Wellesley comprised in Indenture No. 4276 known as Lot 2753 Mukim 14, estimated to contain an area of 2 acres and 10 poles, which said piece of land was conveyed to the Vendors by an Indenture dated the 23rd day of June 1938 (Regd. No. 143 Vol. 832)

In Witness Whereof the parties hereto have hereunto set their Hands and Seals the day and year first above written.

Signed Sealed and Delivered )
in the presence of ) Sd: Chew Kok Kin (L.S.)
Sd: M.T. Merican Sd. Ooi Paik Tatt

On this 26th day of June 1947 before me, K.S. Pillai an Advocate and Solicitor of the Supreme Court of the Malayan Union practising in the Malayan Union Penang personally appeared Chew Kok Kin and Kiar Eng Goay who from information given to me by trustworthy and respectable persons viz: M. T. Merican of 2 Mandalay Road Penang and Ooi Paik Tatt of 24 Maccullum Street, Penang, I verily believe to be the identical persons whose names "Chew Kok Kin" and Kiar Eng Goay in Chinese characters are subscribed to the within written instrument and acknowledged that they had voluntarily executed this instrument at Penang.

Witness my hand Sd: K. S. Pillai Advocate & Solicitor, Penang.

Plaintiffs'

P. W. (N)

Exhibits

Mukim 14

AB 2.24

Lot 275(3)

Conveyance Regd.No. 147 26th June

2a. or. 10p.

Sđ:

1947

C.L.R., B'W

3.7.47.

(Continued)

Registered on the 31st July 1947 at 11.38 a.m. Under Lot Nos. and Titles given in the Schedule presented in Volume 903 Page 585 No. 147.

10

Sd:

Dy. Registrar of Deeds, Penang.

THE SEAL OF THE REGISTRY OF DEEDS PENANG.

Dated this 26th day of June, 1947

Plaintiffs' Exhibits

Chew Kok Kin & Kiar Eng Goay

AB2.24

to

Conveyance Regd.No.147 26th June 1947 (continued)

Beng Hong Oon

CONVEYANCE

Lot 275(3) Mk.14 P.W.N.

LIM & OON,
Advocates & Solicitors
287 Cross Street,
Bukit Mertajam,
Province Wellesley.

#### EXHIBIT AB 2.25

AB 2.25

CONVEYANCE IN FAVOUR OF OON GUAN YONG (IOT 275(1) - # SHARE) REGD.NO.31 VOLUME 964

Conveyance Regd.No.31 Volume 964 1st November 1952

Stamp \$30.00 STAMP OFFICE 12 XI 52 PENANG.

This Indenture made the 1st day of November, 1952, Between Tan Geok Kim, spinster, presently of No. 55 Glenbuck Court, Surbiton, Surrey, England, (hereinafter called the Vendor) of the one part and Oon Guan Yong, general medical practitioner of No. 2837 Bagan Jermal, Butterworth, Province Wellesley (hereinafter called the Purchaser) of the other part.

Witnesseth that in consideration of the sum of Dollars Nine thousand only (\$9000/-) paid by the Purchaser to the Vendor on or before the execution of these presents (the receipt whereof the Vendor hereby acknowledges) the Vendor as Beneficial Owner hereby conveys unto the Purchaser All the land and hereditaments more particularly described in the Schedule hereto To Hold the same unto the Purchaser in fee simple.

In Witness Whereof the parties hereto have hereunto set their hands and seals the day and year first above written.

### The Schedule above referred to

All the one undivided fourth (1/4) share right title and interest in and to All that piece of land and hereditaments situate in the Northern District of Province Wellesley comprised in Indenture No. 4276 which said piece of land is known as Lot 275(1) Mukim 14 and is estimated to contain an area of 7 acres 3 roods and 36 poles

Signed Sealed and Delivered) ) Sd: Tan Geok Kim by Lim Swee Ngor, the duly Constituted attorney of the) by her Attorney said Tan Geok Kim in the Lim Swee Ngor presence of

Sd: B.H.Oon Solicitor Penang.

30

20

10

On this 1st day of November, 1952 before me Beng Hong Oon, an Advocate and Solicitor of the Supreme Court of the Federation of Malaya, practising in the Federation of Malaya, Settlement of Penang personally appeared Lim Swee Ngor the duly constituted attorney of Tan Geok Kim who of my own personal knowledge I know to be the identical person whose name "Lim Swee Ngor" preceded by the words "Tan Geok Kim by her attorney" is sucscribed to the within written instrument and acknowledged that she had voluntarily executed this instrument at Penang.

Plaintiffs' Exhibits

AB 2.25

Conveyance Regd.No.31 Volume 964 1st November 1952 (continued)

Witness my hand Sd: B. H. Oon Advocate & Solicitor

Penang.

Registered on the 3rd day of March 1953 at 3.03 p.m. Under Lots Nos. and Titles given in the Schedule presented in Vol. 964 Page 124 No. 31.

THE SEAL OF THE REGISTRY OF DEEDS PENANG.

Sd: Yeap Kee Aik

Dy. Registrar of Deeds, Penang.

P.W. North Mukim 14

Lot a r p 275<sup>1</sup> 7 3 36

30 Sd:

10

20

Collector of Land Revenue, Butterworth P.W. 8.12.52.

Dated this 1st day of November, 1952

AB 2.25

Tan Geok Kim

Conveyance Regd.No.31 Volume 964 1st November 1952 (continued)

to

Oon Guan Yong

CONVEYANCE

LIM, LIM & CON, ADVOCATES & SOLICITORS, 287, CROSS STREET, BUKIT MERTAJAM.

#### EXHIBIT AB 2.26

#### CONVEYANCE IN FAVOUR OF OON PEH TCHIN AND OON PEH SENG (LOT 275(1)-2/4 SHARE) REGU. NO. 70 VOLUME 985

AB 2.26

Conveyance

Regd.No.70

Volume 985

22nd June,

1955

Exhibits

Plaintiffs'

**\$122.00** STAMP OFFICE PENANG 7 X 55

**\$**66.00 PENANG 29 VI 55

**\$122.00** STAMP OFFICE STAMP OFFICE Stamp Duty PENANG 12 X 55

Deficient Reduced Penalty

**\$122.00** 122.00 3244.00

Sd:

Dy. Collector of Stamp Duties Penang.

This Indenture made the 22nd day of June, 1955 Between NG KHOEN KIOEN of No. 2837 Bagan Jermal, Butterworth, Province Wellesley Clerk (hereinafter called the Vendor) of the one part and OON PEH TCHIN and OON PEH SENG both of No. 55 Glenbuck Court, Surbiton, Surrey, England, Students (hereinafter called the Purchasers) of the other part Witnesseth that in consideration of the sum of Dollars SIX THOUSAND AND SIX HUNDRED only (\$6,600.00) paid by the Purchasers to the Vendor on or before the execution of these presents (the receipt whereof the Vendor hereby acknowledges) the Vendor as beneficial owner hereby conveys unto the Purchasers All the land and hereditaments more particularly described in the Schedule hereto To Hold the same unto the Purchasers in fee simple as joint tenants.

#### The Schedule above referred to

All that the two-fourth (2/4) undivided share right title and interest in and to All that piece of land and hereditaments situate in the Northern District of Province Wellesley comprised in Indenture No. 4276 known as Lot 275(1) Mukim 14 and estimated to contain an area of 7 acres 3 roods and 36 poles.

And Also All that the one-third (1/3) undivided share right title and interest in and to All that

10

**30** ...

20

AB 2.26

Conveyance Regd.No.70 Volume 985 22nd June 1955 (continued) piece of land and hereditaments situate in the Northern District of Province Wellesley comprised in Indenture No. 4276 known as Iot 273(1) Mukim 14 and estimated to contain an area of 1 acre 1 rood and Ol.7 poles.

In Witness Whereof the parties hereto have hereunto set their hands and seals the day and year first above written.

Signed Sealed and Delivered) in the presence of

) Sd: Ng Khoen Kioen L.S.

10

20

30

Sd: Chang Min Tat Advocate & Solicitor

Penang.

On this 22nd day of June 1955, before me, Chang Min Tat an Advocate and Solicitor of the Supreme Court of the Federation of Malaya, practising in the Federation of Malaya, Settlement of Penang, personally appeared Ng Khoen Kioen who of my own personal knowledge I know to be the identical person whose name "Ng Khoen Kioen" is subscribed to the within-written instrument and acknowledged that he had voluntarily executed this instrument at Penang.

Witness my hand, Sd: Chang Min Tat Advocate & Solicitor, Penang.

P. W. NORTH MUKIM 14

Lot a r p
275(1) 7 3 36
(2/4 und. sh.)
273(1) 1 1 01 7

273(1) 1 1 01.7 (1/3 wnd. sh.)

Sd: Gunn Chit Tuan

Dy. Collector of Lend Revenue Butterworth, P. W. 16.7.55.

Registered on the 20th day of August 1955 at 10.33 a.m. Under Lots Nos. and Titles given in the Schedule 40 presented in Vol. 985 Page 280 No. 70.

THE SEAL OF THE REGISTRY Sd:
OF DEEDS PENANG.
Dy. Registrar of Deeds Penang.

Dated this 22nd day of June, 1955

Plaintiffs' Exhibits

AB 2.26

Conveyance Regd.No.70 Volume 985 22nd June

1955

(continued)

to

Lots 275<sup>1</sup> & 273<sup>1</sup> Mk. 14 P.W.N.

### CONVEYANCE

LIM, LIM & OON,
Advocates & Solicitors
287 Cross Street,
Bukit Mertajem,
Province Wellesley.

EXHIBIT AB 2.27

LEASE 1182

AB 2.27

ORIGINAL

Issued vide RCP/1074; DOB. 313/54

Lease 1182 12th August 1959

FEDERATION OF MALAYA

Sd:

STATE OF PENANG

Collector of Land Revenue, Butterworth, P.W.

LEASE No. 1182

10

/The State Land Ordinance (S.S. Chapter 113).7

THIS LEASE made the 12th day of AUGUST, 1959, under the Lands Ordinance (S.S. Chapter 113)
RETWEEN His Excellency the Governor of the State of Penang (hereinafter called the LESSOR) of the one part and The Central Electricity Board of the Federation of Malaya (hereinafter called the LESSEE which expression where the context so admits shall include successors in title) of the other part.

#### WITNESSETH as follows :

20

а

a That in consideration of the sum of Dollars Seven thousand and Eight hundred and four only (\$7,804.00) paid as premium and of the

That in consideration of the b annual rent

hereby reserved and of the covenants and conditions on the part of the LESSEE to be performed and observed whether expressed or implied herein by virtue of the provisions of Sections 4 and 6 of the Lands Ordinance the LESSOR HEREBY DEMISES unto the LESSEE ALL that land described in the Schedule hereto and delineated on the plan attached hereto and thereon edged in Green TO HOLD the same unto the LESSEE for the term of Thirty-three (33) years from 12th December, 1957 YIELDING AND PAYING without demand on the First day of January in every year in advance at the Land Office at Butterworth, P.W. or such other place as the Collector

of Land Revenue of the district in which the

land is situate may from time to time appoint

40

the yearly rent of Dollars One thousand Four hundred and Eighteen only (\$1,418.00)

Plaintiffs!
Exhibits

AB 2.27

Lease 1182
12th August

1959

(continued)

THE LESSEE HEREBY COVENANTS with the LESSOR, his SUCCESSORS and ASSIGNS, that the LESSEE (i) will pay to the LESSOR, his SUCCESSORS and ASSIGNS, the annual rent at the time and in the manner aforesaid and (ii) will maintain in substantial repair all landmarks by which the boundaries of the land demised are defined, and c (iii) will not assign or demise such land during the term of Ten (10) years to be computed from 12th December, 1957 and will not thereafter assign or demise such land in parcels or otherwise than the entirety thereof without the consent in writing of the LESSOR first obtained. c

It shall be a condition of the LEASE that the LESSEE will farm, cultivate, manure and manage the whole of the land demised in a good, clean and husband like manner to the satisfaction of the Collector of Land Revenue of the district in which the land is situate and will keep the whole thereof in good heart and condition and will not allow any part to become impoverished, injured or deteriorated.

It shall be a further condition of this LEASE that the LESSEE shall not plant or suffer or permit to be planted on the land demised any rubber plant, that is to say, any of the following plants, Hevea Brasiliensis (Para Rubber), Manihot Glaziovii (Ceara Rubber), Castilloa Elastica, Ficus Elastica (Rambong), or any other plant which the Governor by notification in the Gazette shall have declared to be a rubber plant.

It shall be a further condition of this LEASE that the LESSEE will comply with any directions issued or which may hereafter be issued for the cultivation of any regulated crop notified or which may hereafter be notified as regulated by Rule or other regulation under the Lands Ordinance.

It shall be a further condition of this LEASE that the LESSEE will comply with the provisions of the Rice Cultivation Ordinance (S.S. Chapter 145) if such provisions are applied to the land hereby demised (or any part thereof) in the manner prescribed by law; and will further comply with all statutory and other provisions and regulations for

20

10

**30** 

the time being in force relating to the cultivation of padi.

AB 2.27 Lease 1182 12th August 1959 (continued)

It shall be a further condition of this LEASE that by the , 19 day of , there shall have been erected on the land demised a substantial building to the specifications and satisfaction of

It shall be a further condition of this LEASE that the LESSEE will not erect, or cause or suffer or permit to be erected, on the land demised any dwelling, shelter, enclosure or store without the previous consent in writing of the Collector of Land Revenue of the district in which the land is situate.

#### SPECIAL CONDITIONS (IF ANY)

PROVIDED ALSO that it shall be a further condition of this LEASE that --

- (1) Alienated for the purpose of quarters which must be built within 2 years from the date of alienation:
- 20 (2) The Lessee will pay and discharge all taxes, rates and assessments whatsoever now or hereafter to become payable for or in respect of the said land hereby demised.
- AND IT IS HEREBY AGREED that if there shall be II. any failure by the LESSEE to perform or observe any covenant, condition, stipulation, agreement or provision herein contained or implied by any written law for the time being in force, then the LESSOR may at any time thereafter re-enter upon the demised property or any part thereof and thereupon this demise shall absolutely determine without prejudice to any remedy or right of action under the Government Proceedings Ordinance 1956 or otherwise which might accrue in respect of any of the tenant's covenants herein contained or implied in the manner hereinbefore described.
- III. IT IS HEREBY FURTHER AGREED that the burden of the aforesaid covenants conditions shall run with the land demised.

10

30

#### IV. IT IS HEREBY FURTHER AGREED that --

If the LESSEE is desirous of dividing or partitioning the land hereby demised, he may apply to the LESSOR to accept the surrender of this LEASE and to demise the land comprised herein in parcels:

Whereupon the LESSOR, if satisfied with the title of the LESSEE and on payment by the LESSEE of all costs and expenses of or consequent upon such application, and if satisfied also that the parcels will be of such size that they can be efficiently managed may in his discretion accept a surrender of this Lease and may issue in lieu thereof to the LESSEE Leases of the said land in such portions as the LESSEE desires. Such Leases shall be subject to the same terms and conditions as are herein mentioned.

Provided that no such division or partition shall be allowed unless all arrears (if any) of rent under this LEASE has been paid and PROVIDED FURTHER that in no Lease issued in virtue of this Clause shall a less rent than fifty cents per annum be reserved.

IN WITNESS WHEREOF I, Raja Tun Uda bin Raja
Muhammad Seri Maharaja Mangku Negara Governor of the
State of Penang, have hereto set my hand and affixed
the Public Seal of the State and \* the LESSEES has/have
hereto set his/their hands and seals \* the LESSEE has
caused its Common Seal to be hereto affixed the day
and year first above written.

SIGNED, and the PURLIC SEAL)
of the State was hereto
affixed by the Governor in
the presence of:

10

20

30

Sd: Governor, Penang.

Sd. State Secretary, Penang.

L.S.
SIGNED SEALED AND DELIVERED by the said
in the presence of:

Plaintiffs' Exhibits

AB 2.27 Lease 1182 12th August 1959 (continued) Plaintiffs'
Exhibits
AB 2.27

THE COMMON SEAL of
The Central Electricity)
Board of the Federation
of Malaya was hereto
affixed in the presence
of:

Sd. Deputy Chairman, CENTRAL ELECTRICITY BOARD Federation of Malaya.

Lease 1182 12th August 1959 (continued)

Sd: REGISTRAR OF TITLES STATE OF SELANGOR

Sd. Secretary CENTRAL ELECTRICITY BOARD Federation of Malaya.

10

#### SCHEDULE

ALL that piece of land known as Lot 808 and situate in the Mukim of 14 District of Butterworth, P.W. North in the State of PENANG as delineated on the plan attached hereto and thereon edged in Green and containing by admeasurement an area of 119,287 sq. ft. acres roods poles.

#### PARTICULARS OF REGISTRATION

No. 831

Registered at the District/Land Office, Butterworth, Province Wellesley this 17th day of September, 1959, under the number noted above.

20

Engrossed by: Examined by: Dy.Collector of Land Revenue District Officer, Butterworth. Certified under Sec. 3 of the Land and Mining Plans (Photographic Copies) Ordinance, 1950, to be an accurate Copy of Plan 30567 made on 20.10.1958.

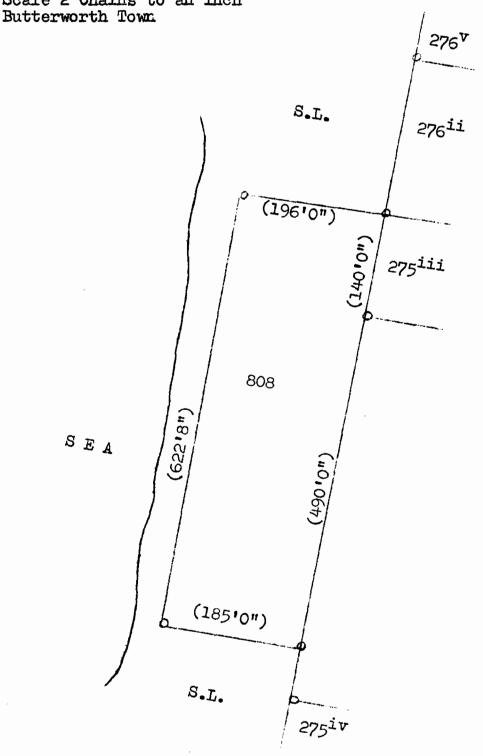
Lot 808
Mukim 14
NORTHERN DISTRICT
PROVINCE WELLESLEY
Scale 2 Chains to a

PROVINCE WELLESLEY
Scale 2 Chains to an Inch

Sd. Chief Surveyor, Penang. Plaintiffs' Exhibits

AB 2.27

Lease 1182 12th August 1959 (continued)



AB.3-1

Plan - Sheet No. 139 of land containing an area of 94a.3r.llp. Prior to 1852.

HARGA \$2-00

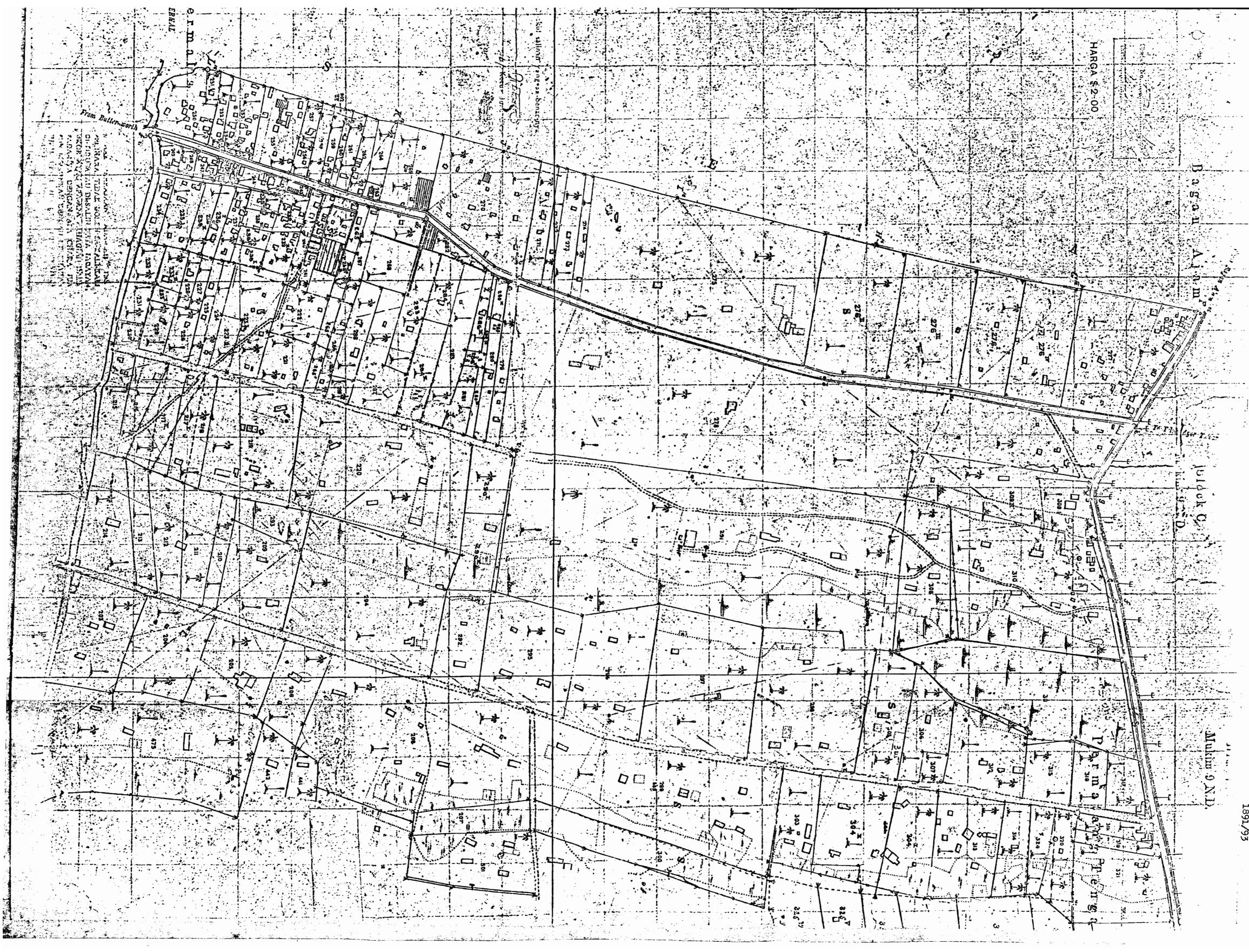
A Blaire to an elnos.

DI-akui salinan yang sa-ber/An Ketua Juru Ukor

· 8 APR 1-69


Phoso 9: 139\_ vision Saluh Ramis\_

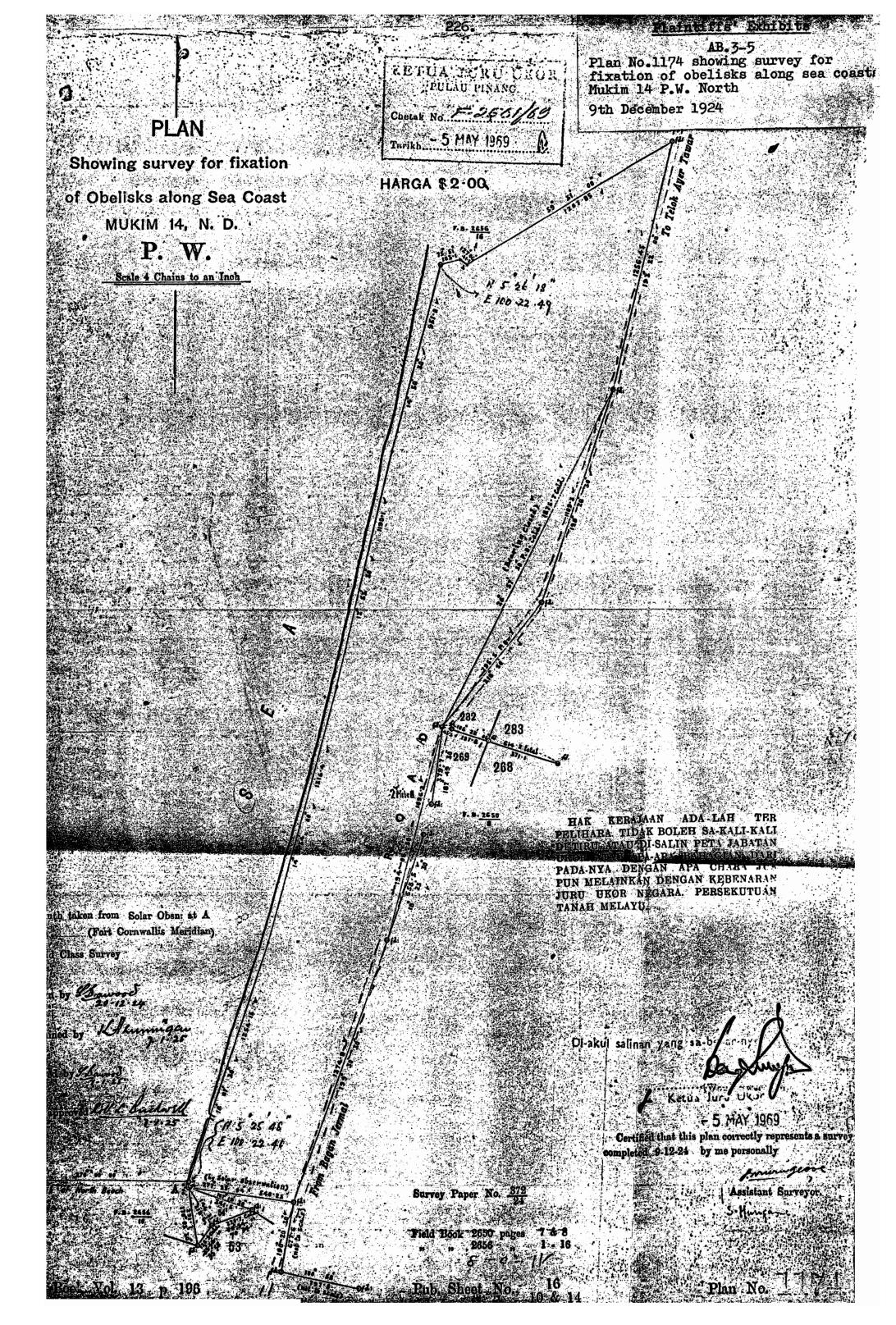
ימון מחשיחשה הבהוחה אבה PALIHARA. TIDAK BOLEH SA-KALI-KALI DI-TIRU ATAU DI-SALIFI PETA JAMATAN UXOR ATAU APARTA BAHASIAN DALL FADA-NYA DELIGIN APA CHARA JUF MARAHATER HADN'S SYNNALEM MIKE ONU UZGA SONO PARA PROGRAMMEN

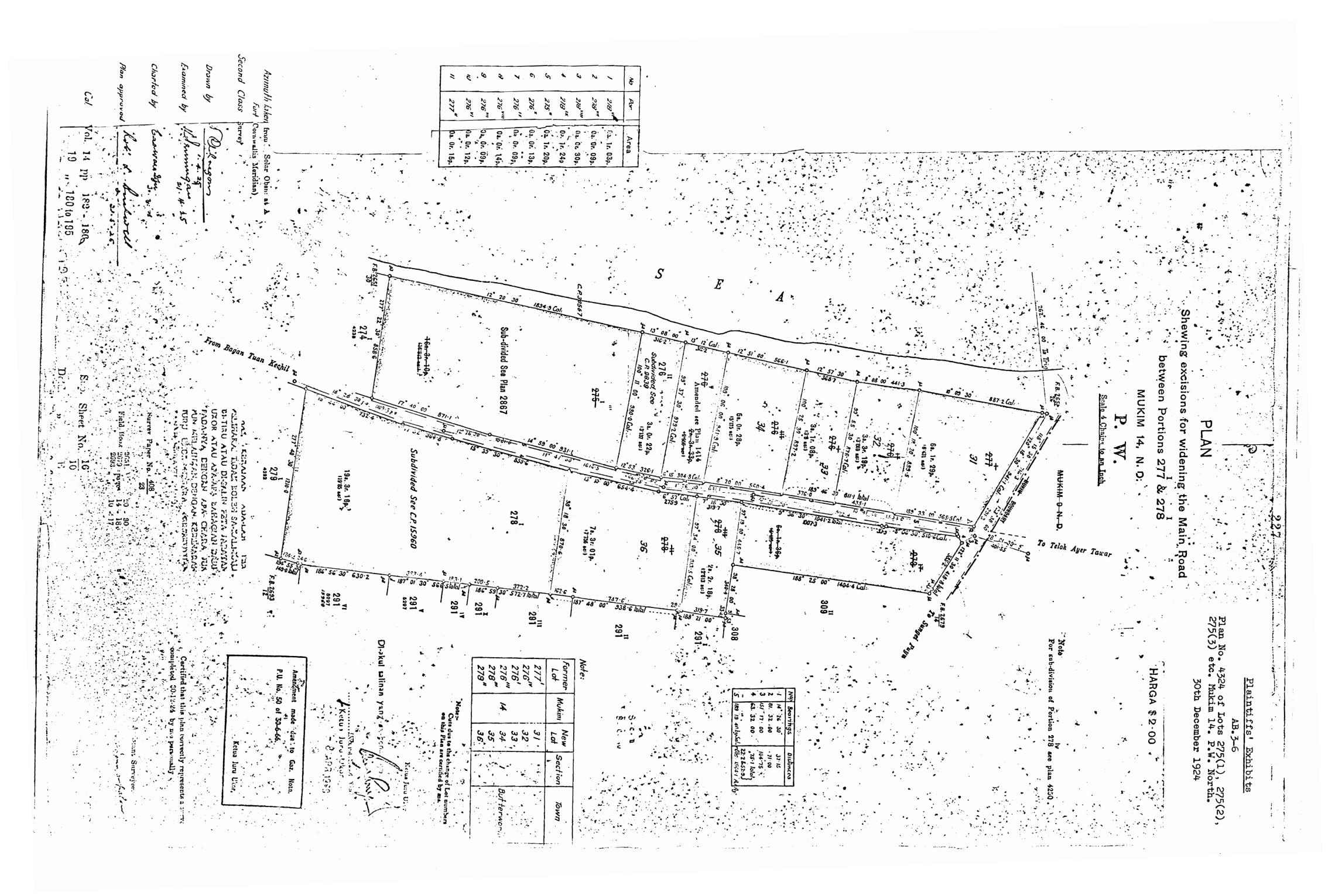


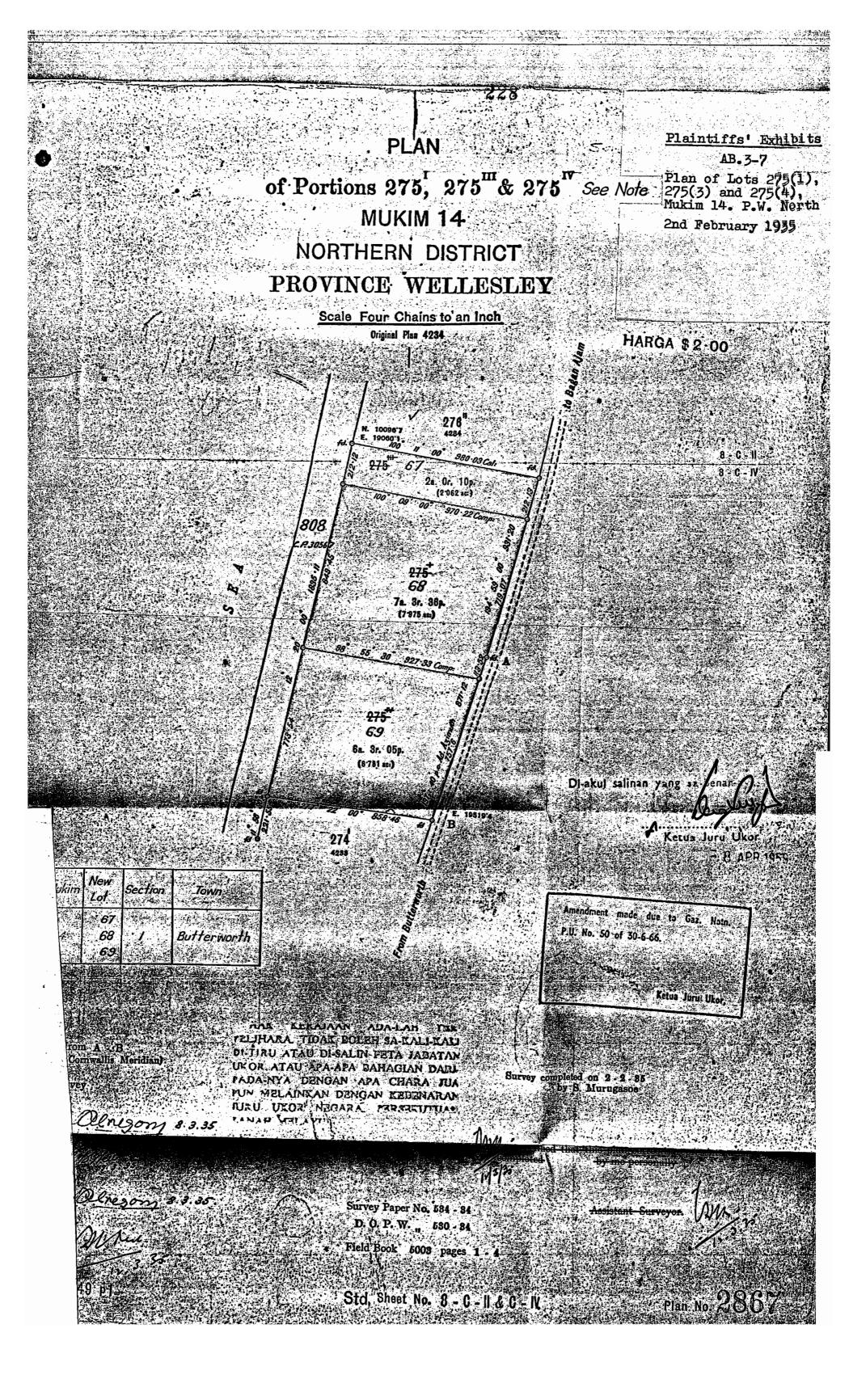
Plaintiffs' Ex AB. 3-2 Plan of Block (Kelly Plan) 1891/93











### EXHIBIT AB 4. COPY OF GOVERNMENT NOTIFICATION No.363

## PUBLIC RECORD OFFICE COPY (Pursuant to Statute 6 & 7 Elizabeth II

Colonial Office, Straits Settlements, Government Gazettes Volume 30 1895 January-June

Copy No. 616 C/E AB 4. 1-2

Exhibits

Plaintiffs'

Copy of Government Notification No. 363 27th June 1895

STRAITS SETTLEMENTS GOVERNMENT GAZETTE, JUNE 27, 1895 657

No. 363.- GENERAL NOTICE UNDER SECTION 15 OF ORDINANCE VIII OF 1884.

All persons owning, occupying or otherwise interested in any lands situated within those portions of the Northern District of Province Wellesley in the Settlement of Penang, which are bounded as follows:-

Mukim No. I, Kuala Muda.

North by the River Muda.
South by the Tumbus River or Canal.
East by the Road from Sungei Tumbus Village to River Muda.
West by the Seashore from Kuala Tumbus to Kuala Muda.

Mukim No. IV, Penaga

North and North-East by the Sungei Tumbus and the Main Road from Sungei Tumbus Village to Simpang Ampat, Permatang Sintoh. South by the Main Road from Simpang Ampat, Permatang Sintoh to Titi Abdul and thence by Titi Abdul River to the Sea. West by the Sea.

Mukim No. V, Lahar Ikan Mati.

North by the Canal running from Sungei Tumbus to Tanjong Rambai. South and South-West by the Road from Simpang

10

20

Plaintiffs	•
Exhibits	

#### AB 4. 1-2

Copy of Government Notification No. 363

27th June 1895

(continued)

Ampat, Permatang Sintoh to Permatang Bertam and Road from Sungei Tumbus Village to Simpang Ampat, Permatang Sintoh.

East by the Road From Permatang Bertam to Lahar Ikan Mati and thence by Lahar Ikan Mati to Tanjong Rambai.

Mukim No. VII, Telok Ayer Tawar.

North and North-West by Titi Abdul River and Road from Titi Abdul to Simpang Ampat, Permatang Sintoh.

South by Lots 1 VI and 1 III Mukim VII and Permatang Kuching Road. East by Mukim VIII.

West by the Sea.

Mukim No. VIII, Bertam.

North by Road from Permatang Binjai to Kapala Batas and Road from Pajak Song to Ararendang.

South by Road from Ararendang to Permatang Toh Jayah.

East by Bertam Estate and Road from Nior Sabatang to Simpang Ampat, Ararendang. West by Mukim VII.

Mukim No. IX, Telok Remis.

North by Road from Main Penaga Road through Permatang Kuching to Simpang Ampat, Pekan Darat.

South by Road from Sea to Maklom. East by Road from Simpang Ampat, Pekan Darat to Maklom. West by the Sea.

Mukim No. X, Sungei Dua and Maklom.

North by Road from Permatang Toh Jayah to Simpang Ampat, Permatang Buloh.

South by Road from Maklom to Sungei Dua. East by Road from Sungei Dua to Simpang Ampat, Permatang Buloh.

West by Road from Permatang Toh Jayah to Maklom.

40

30

10

#### Mukim No. XI, Permatang Krai.

North by Road from Simpang Ampat, Permatang Buloh to Simpang Tiga, Ararendang. South by the Rivers Prai and Jarak. East by Road from Simpang Tiga, Ararendang t

East by Road from Simpang Tiga, Ararendang to Nior Sabatang, and from Nior Sabatang to Padang Manorah.

West by Road from Aor Gading Ferry to Simpang Ampat, Permatang Buloh.

Mukim No. XII, Sungei Kreh.

North by the Kreh River and Road from Simpang Ampat, Ararendang to Tassek Glugor. South by the Jarak River. East by the Kedah Frontier. West by the Road from Simpang Ampat, Ararendang to Nior Sabatang and from Nior Sabatang to Padang Manorah.

Mukim No. XIII, Jarak.

North by the Jarak River. South by the Kulim River. East by the Kedah Frontier. West by the Rivers Prai and Jarak.

Mukim No. XIV, Bagan Ajam.

North by the Main Road from the Sea at Bagan Ajam to Sungei Puyu. South by the Road from Jetty at Bagan Tuan Kechil to Pontoon Bridge, Bagan Serai. East by the River Prai and by the Road from Bagan Lalang to Sungei Puyu. West by the Sea.

Mukim No. XV, Kuala Prai and Butterworth.

North by Road from Jetty at Bagan Tuan Kechil to Pontoon Bridge, Bagan Serai. South and East by the Prai River. West by the Sea.

are hereby informed that the maps of the said Subdivisions of the said District are now open to inspection every day (Sundays and Government Holidays excepted) at the District Office, Butterworth, and at Plaintiffs' Exhibits

AB 4. 1-2

Copy of Government Notification No. 363 27th June 1895

(continued)

30

20

10

the Revenue Survey Office, Penang, between the hours of 10 A.M. and 4 P.M. (Saturdays 1 P.M.).

to any boundary shown in the said maps is hereby required to submit a written statement of such

objection within three months from the date of

Any person who may have any objection to make

AB 4. 1-2

Copy of Government Notification No. 363

27th June 1895

A. W. S. O'SULLIVAN,

publication of the present notice.

Acting Senior District Officer and Collector of Land Revenue.

(continued)

DISTRICT OFFICE, Butterworth, 20th June, 1895

I certify that the foregoing is a true and authentic сору

6 MAY 1963

(Sgd.)

Assistant Keeper of the Public Records.

# EXHIBIT AB4.3 COPY OF LETTER FROM B.H.OON TO COLLECTOR OF LAND REVENUE BUTTERWORTH

Our Ref: BHO/R/C

LIM, LIM & OON, ADVOCATES & SOLICITORS

28th June, 1955

The Collector of Land Revenue, District Office, Butterworth.

Dear Sir,

10

Will you kindly inform me :-

- (i) How and under what authority the accretion abutting on Lots 274(1), 275(1), 275(111) 275 (IV), 276(11) etc. Mukim 14 P.W.N. is claimed to be Crown Land?
- (ii) What is the westward boundary of the above lots according to their original Title or Grant?
- 20 (iii) A photostat print of these lots in my possession dated 28th May 1955 shows the west boundary as being a fixed line.

  How and when was this fixed boundary established?

Your early reply will be appreciated.

Yours faithfully,

Sd. B. H. Oon.

Plaintiffs' Exhibits

AB4.3

Copy of Letter from B.H.Oon to Collector of Land Revenue Butterworth

28th June 1955

#### EXHIBIT AB4.4 COPY OF LETTER FROM COLLECTOR OF LAND REVENUE BUTTERWORTH TO LIM, LIM & OON.

#### AB4.4

Copy Letter from Collector of Land Revenue Butterworth to Lim. Lim & Oon

21st November 1955

Ref: No: DOB 168/55/6 Tel B'worth 61

District Office, Butterworth P.W.

21st November, 1955

Messrs.Lim, Lim & Oon, Advocates and Solicitors, Penang.

Sirs.

Crown Land adjoining Lots 274(1) 275(1) etc. Mukim 14 P.W. North (Bagan Ajam)

I am directed to refer to your letter Ref. BHO/R/C dated 28th June 1955 on the above matter and to inform you that the abovementioned lots were covered by Indenture No: 4276 of 1850 and the plan drawn thereon shows the western boundary as a straight line joining one point to the other.

- The present survey made in 1924 adopted the original boundary marks found at the western boundaries according to Kelly's survey, which marks are identical with that shown on the Map published under the Boundaries Ordinance (now Cap. 130 of the S.S. Laws) by G.N. NO: 363 of 27.6.1895.
- The Land outside the said western boundaries of the lots is therefore Crown Land. I am also to point out that the said land outside the western boundaries are and have been held under Temporary Occupation Licences from the Crown.

I am, Sirs,

Your obedient servant.

Sd. Gunn Chit Tuan

For Collector of Land Revenue Butterworth.

10

20

## COPY OF LETTER FROM B.H.OON TO COLLECTOR OF LAND REVENUE BUTTERWORTH

LIM, LIM, & OON ADVOCATES & SOLICITORS

BHO/KS

16th March, 1956

The Collector of Land Revenue, Butterworth

Crown Land adjoining Lots 274(1), 275(1) etc. Mukim 14 P.W. North (Bagan Ajam)

Dear Sir.

I refer to your letter DOB 168/55/6 dated the 21st November, 1955.

I cannot agree with the statement in paragraph one with regard to the western boundary. If it was intended when the land was alienated that the boundary was to be straight line it would or could have been so stated in the Indenture instead of the description "West by sea beach Four thousand and sixty seven feet".

As it is, this description is definite and admits of no ambiguity that the Sea beach is the boundary on the west. Wherever the sea beach happens to be, that is the western boundary of the land.

In the circumstances it is my contention that the Government has no claim at all to the land lying between the Sea beach and my land. I claim this land it cannot be deemed to be Crown Land.

The Government therefore has not the right to have issued Temporary Occupation Licences.

Yours faithfully,

Sd. B. H. Oon.

Plaintiffs' Exhibits

AB4.5

Copy Letter B.H.Oon to Collector of Land Revenue Butterworth

16th March, 1956

20

30

Plaintiffs<sup>‡</sup> Exhibits

# EXHIBIT AB4.6 COPY OF LETTER FROM HOGAN, ADAMS & ALLAN TO COLLECTOR OF LAND REVENUE BUTTERWORTH

AB4.6

Copy Letter Hogan Adams & Allan to Collector of Land Revenue Butterworth

8th November, 1958 Our ref: RDH/BBW

HOGAN, ADAMS & ALLAN, ADVOCATES & SOLICITORS

4A & B BEACH STREET, LOGAN'S BUILDING, PENANG.

8th November, 1958

Sir,

Lots 271(1), 275(1) & 270(1) Mukim 14 P.W. North 10

Mrs.B.H.Oon has handed us your three notices all dated the 3rd September 1958 relating to the land adjoining the above properties.

- 2. Mrs. Oon was in the United Kingdom in Septemberm and the notices were only received by her on her return to Malaya on November 4th.
- 3. Our client, and her co-owners, decline to remove from the said pieces of land. Although it is correct that she accepted a T.O.L. in respect of the land, she has always made it clear that the land in fact belongs to her and to her co-owners.

4. The land in question was formerly covered by the sea which gradually and imperceptibly receded. There is no doubt that where the sea so recedes, the land uncovered goes as an accretion to the land adjoining, in this case the land belonging to our client.

5. We are further instructed that recently persons have entered on the land so belonging to our client, and have plucked coconuts from the trees growing thereon. Will you please inform us if this was done with your consent or connivance, and if so the names of the persons so trespassing.

We have the honour to be, Sir, Your obedient servants,

Sd. Hogan, Adams & Allan.

The Collector of Land Revenue, Land Office, Butterworth, P.W.

40

20

# EXHIBIT AB4.7 COPY OF LETTER FROM COLLECTOR OF LAND REVENUE BUTTERWORTH TO HOGAN, ADAMS & ALLAN

Ref: DOB. 168/55(42)
Tel: B'worth 61

District Office, Butterworth P.W.

12th December, 1958

Messrs. Hogan, Adams & Allan, Advocates & Solicitors, 4-A & B Beach Street, Penang.

10 Gentlemen,

20

30

T.O.L. on State Land adjoining Lots 270(1), 271(1) and 275(1) Mukim 14 P.Wellesley North

I have the honour to refer to your letter RDH/BBW of the 8th November 1958.

- 2. This matter has been the subject of lengthy correspondence since the year 1955 and was subsequently closed in 1956 upon the final opinion of the then Legal Adviser, after consultation with the Commissioner of Lands, Federation of Malaya, and the Solicitor-General who were in full agreement that the accretion land is State Land.
- 3. With regard to your paragraph 4 would you please refer to the copy of the Legal Adviser's opinion that was forwarded to your client under cover of my letter No: (37) of this series dated 31st December, 1956.
- 4. Referring to your paragraph 5 the accretion land (State Land) adjoining Lots 275(1) and 275(3) Mukim 14 P.W. North has been alienated to the Central Electricity Board with the approval of the State Government.
- 5. At the present your client is still encroaching upon the State Land and should be advised to remove forthwith.

I have the honour to be, Gentlemen, Your obedient servent,

sd. Mohd. Ghazali

Collector of Land Revenue, Butterworth.

(Mohd. Ghazali)

Plaintiffs' Exhibits

AB4.7

Copy Letter Collector of Land Revenue to Hogan Adams & Allan

12th December 1958

40 CL/wap

AB4.8
HOGAN, ADAMS & ALLAN,
ADVOCATES & SOLICITORS

4A & B, BEACH STREET, LOGAN'S BUILDING, PENANG.

ADAMS & ALLAN TO

Copy Letter Hogan, Adams & Allan to

Collector of Land Revenue Butterworth

18th December 1958 Our Ref: RDH/BBW

COPY OF LETTER FROM HOGAN.

Your Ref: DOB.108/55(42)

EXHIBIT AB4.8

COLLECTOR OF LAND REVENUE BUTTERWORTH

18th December, 1958.

Sir,

T.O.L. on State Land adjoining Lots 270(1), 271(1) and 275(1) Mukim 14
P.W.North

We have the honour to acknowledge the receipt of your letter of the 12th instant, which however was received only on December 16th.

- 2. Our client does not agree that the accretion is State Land. We have been instructed to commence proceedings against the State and the Central Electricity Board for a declaration that our client is entitled to the land in question and for ancillary relief.
- 3. The copy of the Legal Adviser's opinion referred to in the 3rd paragraph of your letter was handed by us to our client and she will return it to us to be forwarded to you in due course.

We have the honour to be, Sir, Your obedient servants,

Sd. Hogan Adams & Allan

30

10

20

The Collector of Land Revenue, Butterworth, P.W.

c.c. to Mrs. B.H.Oon, c/o Messrs. Lim, Lim & Oon, PENANG.

#### EXHIBIT AB4.9 COPY OF LETTER TO B.H.OON TO THE COLLECTOR OF LAND REVENUE BUTTERWORTH

Exhibits

Plaintiffs'

BHO/sk

1st November, 61 AB4.9

The Collector of Land Revenue, Butterworth.

Copy Letter B.H.Oon to Collector of Land Revenue Butterworth

Sir,

10

20

30

1st November 1961

### E.I. Indenture of 1852

I have the honour to request you to let me have a history of Lots 271(1), 275(1) and 275(3) Mukim 14 Province Wellesley North from A.D. 1852. I undertake to pay your search fees.

> Yours obediently, Sd. B.H. Oon.

EXHIBIT AB4.10 COPY OF LETTER FROM COLLECTOR OF LAND REVENUE TO LIM, LIM & OON.

AB4.10 Copy Letter

Collector of

Tel: Butterworth 61.

District Office, Butterworth, P.W. Land Revenue to Lim, Lim & Oon

Messrs.Lim, Lim & Oon, Advocates & Solicitors.

2nd November, 1961.

3844 Bagan Luar Road, BUTTERWORTH P.W.

2nd November 1961

### E.I. Indenture 4276 of 1852

Reference to your BHO/sk of 1st November, 1961, can you kindly elaborate on the "history" you require concerning Lots 271(1), 275(1) and 275(3) Mukim 14, Province Wellesley North.

> Sd. Illegible.

Collector of Land Revenue, Butterworth, P.W. (Abu Mansor bin Haji Hassen)

LBN/TKH

# EXHIBIT AB4.11 COPY OF LETTER FROM B.H. OON TO COLLECTOR OF LAND REVENUE BUTTERWORTH

AB4.11

Copy Letter B.H. Oon to Collector of Land Revenue Butterworth Mrs. B.H. Oon

BHO/sk

4th November, 61

4th November 1961

The Collector of Land Revenue, Butterworth, Province Wellesley.

E.I.Indenture 4276 of 1852

10

In reply to your memo of 2/11/61 the history required includes information as follows:-

In the Indenture of 1852 the area of the land granted by the East India Company to John Forkes Brown was about 94 acres.

When did it become known as Lots 271 and 275 and then when did Lots 271 and 275 become known as Lots 271(1) and 275(1) and the reasons for the subdivision.

When was Lot 275(1) subdivided again and the reason therefor.

Was there a revision survey at any time after 1852.

Sd. Illegible.

Advocates & Solicitors.

#### EXHIBIT AB4.12 COPY OF LETTER FROM DISTRICT OFFICER BUTTERWORTH TO LIM, LIM & OON

Ref: No. DOB 168/55/(63)

7th December 1961

Messrs. Lim, Lim & Oon, Advocates & Solicitors, 3844 Bagan Luar Road, Butterworth.

#### Re: E.I. Indenture 4276 of 1852.

With reference to your letter BHO/sk of 4th November, 1961 I furnish the following "history" of the lot in question:-

- a) at some stage for which no records exist lot 271 and 275 were surveyed by Kelly and marked as separate lots with areas respectively la. Or. 36p. and 17a. 3r. These two lots were of course parts of the original lot.
- a revision survey in 1924 was carried out in conjunction with the widening of the road reserve. Lots 271 and 275 became 271(1), 271(2) and 275(1) and 275(2) Lots 271(1) and 275(1) had precise areas of 16a. 3r. 10p. and la. Or. 31.7p.
- c) a subdivision took place in 1935 and lot 275(1) became the present lots 275(1), 275(3) and 275(4).
- Please remit \$2/- being search fee. 2.

	•
,	, ,

District Officer, Butterworth.

Tel. No. B'worth 90. Land Office, Butterworth,

Plaintiffs'

Exhibits

AB4.12

Copy Letter District Officer Butterworth to Lim Lim & Oon 7th December 1961

30

10

#### EXHIBIT AB4.13 COPY OF LETTER FROM LIM, LIM & OON TO COLLECTOR OF LAND REVENUE BUTTERWORTH

AB4.13

Copy Letter Lim Lim & Oon to Collector of Land Revenue Butterworth

9th December 1961

BHO/sk

DOB 168/55(63)

9th December 1961

The Collector of Land Revenue, Butterworth. Province Wellesley.

Re: E.I. Indenture 4276 of 1852

10

We enclose \$2/- for search fee as advised in your letter of December 7th 1961.

Please acknowledge receipt.

With regard to paragraph (b) of your said letter we do not admit that there was a revision survey in 1924.

It was only a subdivision for purposes of excising a portion for road reserve and not for the purpose of fixing the boundaries under the Boundaries and Survey Ordinance.

20

The area obtained was only an estimated one.

The owner's rights under the principle of accretion were not impaired or prejudiced thereby.

Sd. Lim, Lim & Oon.

Advocates & Solicitors.

Encl: \$2/-

COPY OF NOTICE NO. 87 OF 1962 FROM LIM, LIM & OON TO THE STATE SECRETARY, THE CENTRAL ELECTRICITY BOARD AND THE LEGAL ADVISER PENANG.

#### A.R. REGISTERED

LIM, LIM & OON,
ADVOCATES & SOLICITORS,
FEDERATION OF MALAYA,
29, CHURCH STREET,
PENANG.

NO. 87 OF 1962.

Ref: COL/HS

#### NOTICE OF ACTION

The State Secretary, Penang.

The Central Electricity Board, Chartered Bank Building, Butterworth.

The Legal Adviser, Penang.

Re: Lot 275 & 3 Mukim 14 Province Wellesley
North

Our clients Beng Hong Oon alias Lim Beng Hong (m.w.) the last registered owner of Lot 2752 Mukim 14 P.W.N., and the joint owner with Oon Guan Yong, Oon Peh Tchin and Oon Peh Seng of Lot 2751 Mukim 14 P.W.N. have instructed us to write to you as follows:-

By virtue of the action of the sea adjoining the said lands alluvion above high water mark at ordinary spring tides has adhered to and is still increasingly adhering to the said lands by gradual slow imperceptible and natural degrees. As a result of such natural accretion our clients claim to be entitled to such alluvion and further claims to be entitled to free and unrestricted access over every part of the portions of the said pieces of land lying between their frontages and the sea to the sea from every part of the western frontages of the

Plaintiffs' Exhibits

AB4.14

Copy of Notice
No. 87 of
1962 from Lim
Lim & Oon to
the State
Secretary, the
Central Electricity Board
and the Legal
Adviser Penang

13th March 1962

30

20

AB4.14

Copy of Notice No. 87 of 1962 from Lim Lim & Oon to the State Secretary, the Central Electricity Board and the Legal Adviser Penang

13th March 1962

(continued)

said pieces of land.

Our clients understand that you claim such accretion to be Crown land and that you seek to exercise the right of ownership over it.

We are therefore instructed to which we hereby do give you formal notice to remove whatever erections you may have caused to be put up on such accretion land and further to refrain from doing any act as would obstruct free access or egress to and from the sea by our clients.

We are further instructed to demand from you vacant possession of the said portion of alluvion.

Failing a satisfactory reply from you within three days from the date hereof our instructions are to issue a writ.

Dated this 13th day of March 1962.

Sd. Lim, Lim & Oon

Advocates & Solicitors Penang.

c.c. Collector of Land Revenue Penang

Butterworth By Despatch Book on 14/3/62.

10

#### EXHIBIT AB4.15 LETTER FROM PENASIHAT UNDANG2 PULAU PINANG TO LIM, LIM & OON.

Plaintiffs' Exhibits

AB4.15

Our ref: No.(7) in LAP 1128

LEGAL ADVISER'S CHAMBERS,

HIGH COURT BUILDING,

PENANG.

Messrs. Lim, Lim & Oon, Advocates & Solicitors, No. 29 Church Street,

15th March, 1962

Letter from Penasihat Undang2 Pulau Pinang to Lim Lim & Oon

15th March, 1962

10 Penang.

> Re: Lot  $275^{\frac{1}{2}}$  &  $\frac{3}{2}$  Mukim 14 Province Wellesley North

I acknowledge receipt of your Notice of Action reference COL/HS dated 13th March, 1962.

I regret I find myself unable to advise the State Government to accede to your demand for vacant possession of the portion of alluvion referred to in your Notice of Action. I would therefore respectfully suggest that this matter be referred to the Supreme Court with the object of obtaining a declaratory judgment on the right of ownership of the land in question.

Received: 16 Mar.1962 Replied .....

Sd. Illegible (WAN SULEIMAN) PENASIHAT UNDANG2 PULAU PINANG

WS/JB

The State Secretary, Penang. Copies to: The Central Electricity Board,

Chartered Bank Building, Butterworth.

The Collector of Land Revenue, Penang.

Wrote C.E.B., Butterworth 16/3/62

30

AB4.16

Letter from
Lim, Lim & Oon
to the District
Manager, Central
Electricity
Board,
Butterworth

16th March, 1962 EXHIBIT AB4.16

COPY OF LETTER FROM LIM, LIM & OON TO THE DISTRICT MANAGER, CENTRAL ELECTRICITY BOARD, BUTTERWORTH.

COL/HS WEL/10/4/4/165

16th March, 62

The District Manager, Central Electricity Board, of the Federation of Malaya, P.O. Box WD.202, Butterworth, Province Wellesley.

Dear Sir,

Notice of Action No. 87 of 1962

Re: Lot 275 & 2 Mukim 14 Province
Wellesley North

We are in receipt of your letter of the 14th March 1962.

We refer you to letter No. (7) in LAP.1128 dated 15th March 1962 which we have received from the Penasihat Undang2, Pulau Pinang (Legal Adviser's Chambers), a copy of which was sent to you. In the meantime we would request you to stop cutting down any more trees in the above-mentioned Lot pending a Court declaratory judgment on the right of ownership of thd land in question.

Yours faithfully,

Sd. Lim, Lim & Oon.

10

EXHIBIT AB4.17
LETTER FROM SHEARN DELAMORE & CO. TO LIM, LIM & OON.

Plaintiffs' Exhibits

AB4.17

SHEARN DELAMORE & CO., Amalgamated with DREW & NAPIER.

The Eastern Bank Building, Letter 2 the Embankment (2nd Floor) Shearn Kuala Lumpur, Delamon Malaya. Co. to

Letter from c)Shearn
Delamore & Co. to Lim,
Iim & Oon

22nd March, 1962

22nd March 1962

SD(NY) 2897/611

10 Messrs. Lim, Lim & Oon, Advocates & Solicitors, 29 Church Street, PENANG.

Dear Sirs,

20

Lot No. 808, Mukim 14 Province Wellesley
North

We act on behalf of the Central Electricity Board of the Federation of Malaya who have handed us the Notice of Action issued by you on behalf of your clients in respect of the property above mentioned.

We have instructions from our clients to contest your claim and to receive service of any writ you may decide to issue.

Yours faithfully,

Sd. Shearn Delamore & Co.

c.c. The State Secretary, PENANG.

Received 23 MAR 1962 Replied.....

#### AB4.18

Letter from Timbalan Pemungut Hasil Tanah Butterworth to Lim. Lim & Oon. 24th July

1963

#### EXHIBIT AB4.18-19 LETTER FROM TIMBALAN PEMUNGUT HASIL TANAH BUTTERWORTH TO LIM, LIM & OON.

Ref: DOB/17/61 ( ) Tel: No: 31661

Pejabat Daerah, Butterworth, P.W.

24th July, 1963

M/S Lim, Lim & Oon, 29, Church Street. Penang.

> Certified copies of Deed Polls for Lot 275(1) Mukim 15 & Lots 275(1) and 275(3) Mukim 14, P.W. North

Reference your letters BHO/PT/LSP and BHO/PT/HS with the respective dates 19.7.63 and 20.7.63, I regret to inform you that certified copies of Deed Polls of the above cannot be obtained from this office. However, I am to advise you to refer to the Registrar of Deeds, Penang, if you wish to apply for these.

Certified copy of the entry in our Settlement Register for part of Lot 2 75 Mukim 14 is appended below:-

Demarcation Lot No: 275(1) Regd. No. of latest conveyance or date of No. & Date of Crown unregistered & Lease: Indenture No. 4276 consideration paid

Goh Cheng Ee Owner: Goh Cheng Chuan

of 1852

1. Goh Cheng Ee 2. Goh Cheng Chuan 3. Goh Seng Seng

> 32-858 \$3,000/-(\frac{1}{4} sh)
> 14.6.40 38-861 \$3,000/-(4 sh) 26.8.40

76-865 \$3,000/-(-do-) 27.11.40

**§2,**800/-(-do-)

Name of

4. Goh Seng Soo

Ng Khoen Kioen

Tan Geok Kim

Ng Khoen Kioen

Lim Beng Hong

10

20

```
31-964 $9,000/-(-do-)
                   Oon Guan Yong
                                                                        Plaintiffs'
                                            1.11.52
                                                                        Exhibits
                   Oon Guan Yong for
                   Oon Peh Tchin &
                                                                            AB4.18
                                            10.11.52
                   Oon Peh Seng JT.
                   Oon Peh Tchin &
                                            70-985 $6,600/-(2/3 sh)
                                                                        Letter from
                   Oon Peh Seng as
                                            22.6.55
                                                                         Timbalan
                   JT
                                                                        Pemungut Hasil
     Prior
                   T of M.to S.N.AA.L.C.T.Sithambaram Chetty
                                                                         Tanah Butter-
                                 $4,000/- <u>117-DCLXXV</u>
31.5.28w.498.
     Devolution:
10
                                                                        worth to Lim,
                                                                        Lim & Oon
                   R/C. 100-783 Vol. 498.
                                                                         24th July,
                                                                            1963
                   M <u>63-837</u> Guan Yong Oon $500/-(1 und.Sh. 5.11.38 of 1 & 2)
                                                                         (continued)
                      R/C. <u>31-858</u>
14.6.40
                 M 101-838 Oon Guan Yong $150/- (1 und.Sh. 29.11.38 of 3)
                   R/C. <u>37-861</u>
26.8.40
20
                 M 33-858 Goh Cheng Chuan $800/-(\frac{1}{4}\text{und.Sh.of} \text{No.1})
                   R/C. 75-865
27.11.40
                   O/C No.1040 of 1934 to be allowed to
     Remarks:
                                                sell 107-783
     Area according to new Survey: 7 Acres 3 Roods 36 Poles
30
     Demarcation Lot No: 275(3)
                                            Regd. No. of latest
                                            conveyance or date
                                            or unregistered &
     No. & Date of
                        Indenture
                       4276 of 1852
                                            consideration paid.
      Crown Lease:
     Name of owner: Goh Cheng Ee &)
                                                     $928/-
                       Goh Cheng Chuan)
                     ( M Goh
                      (Chew Kok Kin )
                                                      $2,700/-
                      (Kian Eng Goay)
                                                     $4,125/-
                       Beng Hong Oon
40
     Area according to New Survey: 2 Acres O Rood 10 Poles.
```

Regarding your para 3 of above letters, you

are invited to make searches in respect of any

AB4.18-19

Letter from Timbalan Pemungut Hasil Tanah Butterworth to Lim, Lim & Oon

24th July, 1963

(continued)

Collector of Land Revenue Butterworth to Secretary Central Electricity Board

AB4.20

Letter from

18th December 1957

information you require in our Settlement Register on payment of Search Fee. Please remit a sum of \$2/- being Search Fee for part of Lot 275 Mukim 14.

> Sd. Illegible. Timbalan Pemungut Hasil Tanah, Butterworth. (LIM BOR YEE)

Received 26 JUL 1963

Replied .....

EXHIBIT AB4.20 LETTER FROM COLLECTOR OF LAND REVENUE, BUTTERWORTH TO THE SECRETARY, CENTRAL ELECTRICITY BOARD.

DOB - 313/54(42) Ref B'worth 64. Tel

District Office, Butterworth, P.W. 18th December, 1957

The Secretary, Central Electricity Board, Federation of Malaya, Kuala Lumpur.

Sir.

HKK/-

Land for Senior Officers' Quarters for the Central Electricity Board at Butterworth.

I have the honour to refer to your application dated 23rd August, 1957 for a piece of State Land for the above mentioned purpose.

The State Government has agreed to the alienation of the most southerly two acres of the area delineated on the plan attached to your application on the following terms:

10

20

Title:

33 year lease.

Premium:

\$2,850 per acre.

Quit Rent:

\$518 per acre.

Special conditions:

(1) Alienated for the purpose of quarters which must be built within 2 years from the date of alienation.

(2) That the Lessee will pay and discharge all taxes rates and assessments what-soever now or hereafter to become payable for or in respect of the said land

hereby demised.

Central Electricity

Plaintiffs'

AB4.20

Letter from

Collector of

Land Revenue

to Secretary

Butterworth

Exhibits

Board

18th December 1957

(continued)

3. Would you please inform me as soon as possible if these terms are acceptable to you.

I have the honour to be Sir, Your obedient servant,

(Sgd.)

Collector of Land Revenue, Butterworth. (V.G. Bennett.)

c.c. Area Manager, C.E.B., Ipoh.
District Manager, C.E.B., B'worth

10

#### EXHIBIT AB4.21 COPY OF LETTER FROM LIM, LIM & OON TO THE LEGAL ADVISER PENANG

AB4.21

Copy Letter from Lim, Lim & Oon to the Legal Adviser Penang 23rd July

1964

BHO/HS

23rd July 1964

The Legal Adviser, Penang.

Dear Sir,

#### Penang Civil Suit No.118 etc. of 1962

We are instructed by our clients to bring officially to your notice a Statement of Policy of the Federal Government on the subject of the National Land Code (Penang & Malacca Titles) Act.

The statement of policy is by none other than the Deputy Prime Minister who is also the Minister for Rural Development.

We are instructed in particular to draw your attention to paragraph 28, and to indicate our clients' respect for the morally just and legally correct approach of the Federal Government to this problem.

In the context of the statement of Federal Policy we find it difficult to understand how the State Government of Penang can resist our clients' claim in this action, and although the Defence is overdue, we are instructed to give you a further fortnight from today and, if necessary, even further time, so that the attitude of the State Government of Penang may be clarified in the context of the statement of policy of the Federal Government in its application to our clients' claim.

Yours faithfully,

Sd. Lim, Lim & Oon

10

20

#### EXHIBIT AB4. 22-35 BOOKLET ENTITLED "YOUR LAND"

YOUR LAND

NEW LAND REFORMS PENANG AND MALACCA Plaintiffs' Exhibits

AB4.22-35

Booklet entitled "Your Land"

### FOREWORD BY THE HON'BLE THE DEPUTY PRIME MINISTER

The National Land Code (Penang and Malacca Titles) Act.

10 If you own land in Penang or Malacca or are thinking of buying, selling or otherwise dealing in land there, then this pamphlet will be of interest to you - and I hope of value too.

50

0

You have probably already heard that during the course of this year a new land law with the above title is to be introduced into these two States. When you are told as now that your land is becoming subject to entirely new laws it is only natural that you should feel some concern or even alarm and I therefore assure you straightaway that the new Act is intended only for the benefit of land-owners and of every one concerned in land-dealings.

Briefly, the Act will convert the land systems in Penang and Malacca to the same system that is current in the other States of the Federation and those persons who already own land in those States or who have friends owning landthere will immediately appreciate the advantages of the change.

One of the main innovations will be the introduction of registration of title and together with other provisions of the law the general result will be:-

- (i) to protect the interests of every landowner by guaranteeing his boundaries and his title;
- (ii) greatly to simplify the procedure for transacting dealings in land and to make the process shorter and cheaper;

# (iii) to decentralise land administration so that rural smallholders can transact all their business in district headquarters;

#### AB4.22-35

Booklet entitled "Your Land"

(continued)

(iv) to take away no rights that land-owners at present enjoy and place no new burdens of any kind upon them.

I hope these assurances and the contents of this pamphlet will dispel any misgivings you may have felt. If you read on you will find answers to those questions which it is expected that land—owners will be asking. If you do not find an answer to the question which is troubling you then please write to or go and see your District Officer or your State Commissioner of Lands and Mines or the Commissioner of Land Titles, Penang and Malacca, who has his main office in the Government Offices, Penang.

(Sgd.)

### (TUN ABDUL RAZAK BIN HUSSAIN)

Deputy Prime Minister and Minister of Rural Development

THE NEW LAND REFORMS - IN QUESTION AND ANSWER

#### GENERAL

1. I hear that the new law is going to change the whole land system. I have got used to the old methods which have been working quite well for generations. Why is Government upsetting everything now?

#### Government wants:-

- (i) every land-owner to have a title which is clear and beyond doubt;
- (ii) dealings in land to be made simple and cheap.
  - 2. How is Government going to do this?

10

20

Government is bringing in the system already used in the other 9 States of the Federation. This system has given no trouble in the 50 or 60 years that it has been used; if you have friends living in those States they will tell you how easy and straightforward it is.

3. But I am quite satisfied with my title and my title-deeds and I don't see how any change will improve them.

In place of a bundle of documents you cannot really understand you will get a Replacement Title i.e. a single piece of paper with a plan of your land on it and clearly naming you as the title holder.

#### Replacement Titles

4. Will this new title be just as good as my old?

It will be better because:-

10

20

30

- (i) it will be clear, definite and easy to understand;
- (ii) Government will guarantee your title as correct. In future you can always prove that you own the land by simply showing your title.
- 5. I have got a very old title and I still think that it must be better than anything new.

If you want to keep your old title documents you may still do so after Government has inspected them and marked them as replaced by the new title. In future you will find that if you wish to sell, it is the new title that people will be interested in not the old?

6. Will this new title be issued at once?

No, there are a hundred and thirty thousand new titles to be issued and this cannot be done in a day or a week. A few people will be lucky and get a title early but in most cases you will have to wait for several months or even years. Everyone cannot be first.

Plaintiffs' Exhibits

AB4.22-35 Booklet entitled

(continued)

"Your Land"

7. I see that I will be all right once the new title issues but in the meantime, how shall I prove that I own the land?

AB4.22-35 Booklet entitled "Your Land"

You will still be holding your title-deeds and moreover Government is preparing a complete Register of all lands in the two States showing exactly who is believed to own all land and all leases, mortgages, etc.

(continued)

#### The Interim Register

8. Where is this Register to be found and what is it called?

10

The Register will be kept in the two State Registries in Georgetown and in Malacca.

This new Register is to be called the "Interim Register" and that is a new official title you should make yourself familiar with since you will hear a great deal of it in the future.

9. The Interim Register may help Government but will it help me? Will I be able to see it myself?

20

Yes, on payment of a nominal fee you will be able either to inspect the Register or to obtain a written extract of the particulars relating to your land.

10. You say that the Interim Register will contain the names of people whom Government believes to own land or leases, etc. Do you mean that there will be a doubt about the rights of people named in the Register?

Under the old system of registration of deeds Government only knows what vendors and purchasers have registered and it is quite possible that existing Government records are not in fact absolutely correct. If people have neglected to register deeds or take out probate on wills and so on, then Government's records are obviously going to be defective.

30

11. Do you mean that in the Interim Register Government may have entered somebody else as the owner of my land?

It is not very likely but as explained above it could happen owing to faults or omissions in registration of deeds. If you have the least doubt as to whether deeds relating to your land have been registered in the past, then you would be well advised to make a search of the Interim Register.

12. Supposing I find that the land is registered in somebody else's name what happens then? Am I to be turned out of my land?

Plaintiffs' Exhibits

AB4. 22-35 Booklet entitled "Your Land"

(continued)

- No, if you find in the Interim Register anything which you maintain is wrong you should immediately put in a claim to the Commissioner asking him to amend the Interim Register.
- 13. I know nothing about law or matters of that kind. How am I to make a claim?

You can get a simple form from your District Officer and if you are in any difficulty he will help you fill it up, and send it for you to the Commissioner.

Issue of New Titles

14. What must I do to get my old title changed into a new one?

You will not need to do anything at all. The change from old to new titles will be done quite automatically by the Government. On the day when the new system is introduced your name will be recorded in the new Register as the owner of the land you hold.

15. I am an old man and if my new title is going to be better than my old I would like to have it before I die.

If you have some special reason for wanting your new title you can go to the Land Office and make an application for special urgent consideration of your case. If there is nothing wrong with your old title Government will then issue you a new one as early as possible.

16. How much will I have to pay to get a new title?

You will pay nothing except the actual fee for

20

10

AB4. 22-35
Booklet
entitled
"Your Lend"

(continued)

the new document and for the photostat plan on it. It seems only right that you should pay for the materials used since this document of title is something you have never possessed before. All the work of investigating your rights is being done without any charge at all.

17. Do I have to pay survey fees?

Normally there will be no survey fees to pay. In some cases however where a new survey is required through some fault or omission of your own then you will be charged for the work done e.g. where you have sold a portion of your land without having a proper survey made.

18. I am holding my land under a life interest. How will Government recognise the interest of the beneficiaries?

Since you have only a life interest in your land you are in a sense holding it in trust for your successors.

In practice you will be recorded in the Register as the "owner for life, as trustee". Your own personal rights will be protected by the words "owner for life" and the rights of the beneficaries will be protected by the words "as trustee".

The registered number of the conveyance or other deed which established your life interest and the interest of the beneficiaries will be recorded and upon your death that deed can be used to effect transmission to the lawful beneficiaries.

Buying and Selling and other Dealings in Land

19. Government says that it is going to make dealings in land cheap and simple. What exactly will the difference be in future?

Any man who wishes to sell or lease or charge his land will be able to do so by filling in a simple form in the Land Office: the Government will then mark the change on the new title registers.

If, for example, you sell your land the name of the purchaser will be written on to your title to show that he now owns it and not you; the title 10

20

30

will then be passed to him.

10

20

30

40

20. But what happens while I am waiting for my new title? If I don't get it for 2 or 3 years does that mean I cannot sell my land?

No. You can sell it in exactly the same way by filling in the simple form. The only difference as far as you are concerned will be that a copy of the form will be added to your title deeds and the whole bundle handed to the new owner.

Government however will have marked the change in the Interim Registers and when the new title is issued it will be given direct to the new owner with his name on it.

21. I have leased the land to Mr. X. Does he continue to be the lessee or must I give him a new lease?

You need do nothing at all. On the day when you are recorded in the Interim Register as the owner of the land Mr. X will automatically be recorded as the lessee and the registered number of his lease will be recorded also.

22. I have mortgaged my land to Mr. Y. Does he continue automatically to be the mortgagee?

Yes. The position will be the same as with a lessee. Mr. Y will be recorded in the Register as the holder of a mortgage over your property and the registered number of that mortgage will be noted on the title.

23. What will happen to the right of way I am enjoying over my neighbour's land.

If you have a definite lawful right of way over neighbouring land and that right is not disputed by your neighbour then your right of way will be confirmed and guaranteed by the State. An endorsement will be made both on your title and upon your neighbour's title that this right of way exists so that at no time in the future can your rights be disputed.

24. Under the new system what must I do if I wish to investigate the title to land I am buying?

Plaintiffs' Exhibits

AB4. 22-35 Booklet entitled "Your Land"

(continued)

AB4. 22-35 Booklet entitled "Your Land"

(continued)

Once the new system is fully established and final title has been issued there will never be any necessity for you to carry out an investigation since all conditions and obligations will have been recorded once and for all on the document of title itself and you will see at a glance the names of the owner and of any charge or other interested party.

Until Government investigations are complete and the new title issued, your rights of investigation remain precisely as they are at the moment. However, reference to the Interim Register will make your task much easier.

10

20

40

#### Dealings in Sub-Divisions of Land

25. I have just entered into an agreement to buy a housing plot on one of the big new housing estates. I understand that it may be years before the land is properly surveyed and sub-divided. What is going to happen to me?

A very special provision has been included in the new law to deal with cases like yours. The developer of the estate will be required to deposit a plan showing how he proposes to sub-divide his land and on which your housing plot and that of all other purchasers will be clearly shown. Records will then be opened for each one of these plots of land. Your interest will be protected at once and it is also possible that you may get a final guarantee title long before you could have expected finality under the old system.

26. Do you mean that I can register my agreement 30 with the Commissioner of Land Titles?

No, it will not be possible for you to do that any more than it was possible under the old system for you to register an agreement. The point is that once the sub-divisional plan has been filed with the Registrar the developer will be able to draw up a formal transfer of the land without further delay. It is this transfer that will be registered.

#### Sea-ward and Stream-ward Boundaries

27. My land has fluctuating boundaries. Will the Government change this?

Yes. As stated above Government wants every man

to have a clear and definite title and this means that the boundaries themselves must be fixed.

28. During the last 10 years my land on the shore has been built up by deposition of sand and the seashore is now two or three hundred yards further out than it was 10 years ago. Does Government intend to take this new land away from me?

No. Government will confirm your ownership of it. Wherever the sea coast may be on the appointed day, i.e. the day on which the new law takes effect, there will your boundary be recorded.

10

40

- 29. Some years ago I built a sea-wall at great expense at the bottom of my garden at the point to which the sea then reached. My neighbour did not and the sea has advanced over his land for a hundred yards or more. Does Government propose to say that the new seashore is at the level reached on my neighbour's land?
- No. By building the sea-wall you stabilised the coastline opposite your land and Government will confirm that your land projects further into the sea than your neighbour's.
  - 30. During the last 5 years the sea has been invading my land and washing it away. My boundary is now a hundred feet further back than it was when I bought the land. I do not think it fair for Government to say that my boundary has changed. I paid for the land and I want to keep it even if it is under the sea.

Government cannot be responsible for what in law are "acts of God". If your land was sufficiently valuable to you you could have protected it by building a sea-wall. Since you did not you have no one to blame but yourself.

You must also understand that Government has not changed the law in this matter at all. Under the laws which have been in force in Penang since its foundation in 1783 the property in the foreshore has always vested in the Government and if the foreshore advances on to your land the Government has the legal right to claim its property.

Plaintiffs' Exhibits

AB4. 22-35 Booklet entitled "Your Land"

(continued)

#### Miscellaneous

AB4. 22-35

Booklet entitled "Your Land"

(continued)

31. Should I lose my title what happens to my rights?

Under the new system should you lose the issue document of title which has been given to you, it will always be possible for you upon a statutory declaration of the loss and upon payment of a small fee to obtain a copy of the title which will be as effective as the original that was lost.

32. I'm told I am going to get an E.M.R. title only. Is there any difference between the status of a Grant and a title by Entry in the Mukim Register?

10

There is no difference in status as regards certainty of title and its guarantee by the Government. So far as your own powers are concerned there is one minor distinction i.e. if you wish to raise a loan on the land by means of a "charge" the form of charge used differs in the two cases. The essence of this difference is that a chargee of E.M.R. land cannot sell the land without first obtaining an Order from the Collector. A chargee of land under Grant has greater freedom of action.

20

Should this minor difference be of significance to you, then if you hold land on the Mukim Register it will always be possible for you to apply for the Mukim Register title to be exchanged for a Grant title. For this however you will need to pay a scheduled fee.

33. I hear that Government is also going to introduce a Small Estate Distribution Act. Will this have any effect upon the disposal of my land when I die?

30

The Act will only apply to your land if the value of your whole estate on death, i.e. not only the land but all other property you possess, is less than \$5,000/-. If your estate is worth more than that, no matter how big or how little the value of the land, it will make no difference at all since the Act will not apply and your land will be subject to the Probate and Administration Ordinance.

In any event if your land is subject to this new Act you need have no fear of its effect. Its whole object is to make the winding up of your affairs

simpler and more expeditious. The law applied will be the same as in the High Court but the work will be done at the Land Office of your own district.

34. My land has been in the family since the time of my great-grandfather but no one has ever given me any document to prove I own it although I know my father got it from his father,

It looks as though neither you nor your father nor perhaps your grandfather ever bothered to go to the High Court to obtain distribution of a deceased's estate. If so this new legislation gives you the opportunity to regularise your position and to have yourself registered as the true owner.

10

Your first step should be to apply for a search of the Interim Register to find out precisely in whose name your land is registered. After that you should go to your District Officer and ask for his advice and help. He will be able to arrange for an enquiry to be held.

Plaintiffs' Exhibits

Booklet entitled "Your Land"

(continued)

#### EXHIBIT AB4.36 & 37 LETTER FROM SHEARN DELAMORE & CO. TO LIM. LIM & OOM

AB4. 36 & 37

Letter from Shearn Delamore & Co. to Lim, Lim & Oon

20th February 1967

SHEARN, DELAMORE & CO. Amalgamated with DREW & NAPIER (Kuala Lumpur)

Advocates, Solicitors & Notaries Public. P.O. Box 138 The Eastern Bank Building, 2 Benteng, Kuala Lumpur, Malaysia.

BHO/PT/CK S.D. (S) 2897/611

20th February, 1967

Messrs.Lim, Lim & Oon, Advocates & Solicitors, 29, Church Street, PENANG.

Dear Sirs,

Penang High Court Civil Suit No.118/62 -Beng Hong Oon & ors. vs. The Government of the State of Penang and another.

- We refer to your letter of the 13th and 14th instant and we apologise for the slight delay in attending to this matter.
- Please be informed that we will rely on our existing Statement of Defence in answer to the Plaintiffs' further Amended Statement of Claim.
- For this purpose the words, "Amended Statement of Claim" wherever they appear in the existing Statement of Defence should read, "Further Amended Statement of Claim".

- 4. To save costs, we trust you will agree that this amendment can be made at the trial but if you insist that we should file a formal Statement of Defence merely to make this amendment we will do so.
- Finally, could you please note that we are reserving the right to make any further amendments to the existing Statement of Defence before the trial should we think fit to do so, but in this event we will make the application in the usual way.

Yours faithfully.

40

Sd. Shearn, Delamore & Co.

0./20

c.c. Peguam Negara, Jabatan Peguam Negara, Kuala Lumpur. (Your Ref: AG. 3666 Untok: Inche Au Ah Wah) 20

1.0

## EXHIBIT P. 5 LETTER FROM PEMUNGUT HASIL TANAH BUTTERWORTH TO SHARIKAT LIM LIM & OON

Bil.No. PDB 113/68(2)

Bil.No. Pg. 31661

Pejabat Tanah, Butterworth. 23hb Mei, 1968

Sharikat Lim, Lim & Oon, Peguam2chara & Peguam2bela, 29, Church Street, Pulau Pinang.

Tuan2,

10

20

30

Penang High Court Civil Suit No. 118 of 1962 Beng Hong Oon & ors - Plaintiffs

The Govt. of the State of Penang & another - Defendants

I have the honour to refer to your letter BHO/PT/TTH dated 4th May, 1968 on the above matter and have to inform you that records pertaining to TOLs issued during period 1945 to 1958 are not available. Records which are available are from 1959 onwards and these show that no TOL has been issued over any part of the land on the sea-beach adjoining Lots 275(1) and 275(3) Mukim 14, P.W.North during the said period.

2. As regards your para. 2, I am to inform you that my file on this subject had been forwarded to the Legal Adviser, Penang some years back and is still with him. I am therefore unable to provide you with the copies of notices applied for and would advice that you write to the Legal Adviser on this matter.

Saya yang menurut perentah,
(Sgd.) Piara Singh
Pemungut Hasil Tanah,
Butterworth.
(Piara Singh)

s.k. Legal Adviser, Penang. Plaintiffs' Exhibits

P. 5

Letter from
Pemungut Hasil
Tanah Butterworth to
Sharikat Lim,
Lim & Oon

23rd May 1968

266

P15

								267	Defendants' Exhibits		
	19.5 YEARS 19.5 19			DISTRICT		ა. <i>(</i> (1)				MUKIM TOWN SUB-DIVISION	D6 Register of T.O.L. for years 1949 and 1950
Annual Rent	Arrears	Total due	Receipt	First Half-year	Lot No.	Receipt	Second Half-year	Arreace B/ Gredits	Arrears	Remarks,	
273	Mrs.  Ooi  Mrs.	Kean Hual B. H. Con		20 7		221192 221418			2100 Sp.//	A. Short term crops one short hand  Anils - Scationlys  Up keep of cocount plants site of house.  Faults - Scationlys  Faults - Scation	
	Ray Ray Che D. Man 6	Theam Hoe Beng Hoe Paix Inch Seng Lean Hoe Reng Hoe Reng Lang Lang Lang Lang Lang Lang Lang La	ck : A bouls!			36123 36123 36123 36123	12 - 1 - 20 - 12 - 20 - 12 - 20 - 20 - 2		24,000 of the 24	Four francisco francisco  Four francisco fra	

(continued

19.49

YEARS 19.50

DISTRICT P. L. (M.)

MUKIM
TOWN SUB-DIVISION

Total ; due Arreare First Lot Receipt Half-year No. Arrears . ! Receipt Rent Gredits Half-year 231 91= 250 (3) 98338 270 18356 ५५८७ ८० 68980 18947 2000 1200

							: .	NUMBER OF LICEN	E AND DATE OF IS	SUE	•	Defendants * Exhibits D7
( ) ·	OCCUPANT	COCALITY	PURPOSE	AREA	RENT PAYABLE			in Alba		•		Register of T.O.
				. 1.	*		,					for the year 1956 (continued)
599		1984 9 11 1 12 12 12	Me 2873 19		12 00	3046	10.00					
•												•
98			1 2594 19/5		12 00	3007	12-00					
08(4)			" 2895 1/2-		21,00	3068	24.00					
						1.				The same of the sa	1918	
۶(غ)			" 2896 17/5-		2.50	2274	2-50	The section of the se				
					C min	2045	8.00					
5					\$ 00	2845	•					
5 5			. 2897 19/5		800	3012	8-00					
·												
5(1)					16 00	7335	16-00					
0(1) -												
				ari suin su suit la								
1(1)												
70/33							X, 0 (1)					
75(1)												
(1)			- 2578 19		.16.00	3057	16-00		- · · · · · · · · · · · · · · · · · · ·			
(1). )			- 2897 195		-100				Des [285 [56; 20	s rin. d. 29.9.	57 / JX	
-6.1			st Aluncolo	1-12-00	_/2 _				* Concelled.	+10/15.	and	
											1205	
.a j.277	(1)		31m- S-11	400 9/	6 00	3040	6-00		New offen No 1	/ wile	and !	
											20.6-6	
		r dag en faktiger en en en en faktig. Dag en faktiger en en en faktiger en							· · · · · · · · · · · · · · · · · · ·			
		ر به الله الله المستقدم و المستقدم المستقدم و المستقدم				•					7.33	
										7.0		
									Notice to Rung	ne No :000 289	PEGAWAI DABRAH, TUTTERWORTH 12-61	
									7,5	26	TUTTERWORTH	
į												
				* 1		<b>A</b> .						

## EXHIBIT D. 8 NOTICE OF REVOCATION

Defendants' Exhibits

DOB.173/53 I/21A/12.5.55 21A DOB. 173/53I.

D. 8

NOTICE TO REMOVE ISSUED PURSUANT TO RULE NO. 30 OF THE CROWN LANDS RULES, 1923

Notice of Revocation

Mrs. B.H.Oon C.L. adj: Lot 275(3) Mk 14 P.W.North 12th May 1955

Temporary Occupation Licence No. 23035/55 is hereby revoked (er-has-expired) and you are hereby required to remove from the land occupied under the said licence within 30 days of service of this notice. The land is required for a housing scheme.

District Office,

(Sgd.)

Butterworth. 12th May 1955

Collector of Land Revenue,

(FOR DUPLICATE)

10

20

Butterworth.

(Sgd.)

Signature of recipient

Served by me Hussain at on 18.5.55

Land Bailiff.

	L2 Nº 20063	
1. This licence does not create a tenancy and, as against the Crown, does not give exclusive right to occupation of the land described overleaf. It may be revoked at any time without notice or compensation and is issued subject to Rules 24 to 29 inclusive of the Crown Land Rules, 1947 and also to the following conditions (and to the special conditions endorsed hereon).  2. This licence is not transferable or assignable in any manner whatsoever and must be produced on	SCHEDULE I CROWN LANDS ORDINANCE (CHAPTER 113) TEMPORARY OCCUPATION LICENCE ISSUED PURSUANT TO THE CROWN LAND RULES, 1947 January Grafface	
demand to any Collector or Deputy Collector of Land Revenue or any Land Bailiff.  3. No fish ponds shall be constructed or permitted to be constructed on the land occupied under this licence.  4. No permanent buildings shall be constructed or permitted to be constructed on the land occupied under this licence.	Identity Card No. 2/26/433  is hereby permitted to occupy (subject to the conditions overleaf) for the period  from	1
5. No rubber, coconut or fruit trees shall be planted or permitted to be planted on the land occupied under this licence, nor any crop other than short term crops.	the portion of Crown Land described below at a	
6. The licensee shall comply with the reasonable requirements of any Government Health Officer.  7. Breach of any condition of this licence renders the licence liable to immediate cancellation.	hereby acknowledged.	STOR OF LOW
SPECIAL CONDITIONS	LAND OFFICE,  Butterworth.  SINGAPORE— The Aft day of Aft 1958	ENTERWOST.
	DESCRIPTION OF LAND  Mukim 3 - LF 604 - 1.00 M.  Description Veget ables	
	Area 0a - 32 - 146.	

Defendants'
Exhibits

**D**9

T.O. Licence Ist April

U. No. 23091

ŷ ,...

Defendants Exhibits

D10

710

T.O. Licence

Photograph of licenses:		EMPORARY OCCU ALIENATED FOR			AND
Name and address of licens	Date	Toll mic	/		
Purpose for which licence, Area.  Locality		Comment of the second	\/\(\alpha\)	OF US	
This licence is not transfers sation if any as the		be cancelled by the Connay deem fit. Planting of	llector upon pa		ompen•
thewing the period of validity of نه وانه شد بـید۲ ملس دهن تیاد منبایر نان: نانی دهن لیسین بغ بهارون شد تیف۲	الله renowal must be obtain دیمالکن اوله توان قسموفوه خزا ۲ یغ ککل داشن اله لیسین	ned for each renewal. کفد نام اورځ لاین دان بوله مد دنگهکن درقد بوتالم توکو د لاگی کمدین درقد برتالم توکو	اداله بوله داوکرکن دفکی تانه ایسد. اداله بوله دگوناکر	دالست لیسین این کر روگین کفد یا مندو مساک لیسین این ک	اب ا
條 顧 日 註 人 時 一 期 明 須 張 式 之 有 収 領	(では、 といれば) では、 ではい。 ではない ではない ではない では、 須 ・ ・ ・ ・ ・ ・ ・ ・ ・ ・ ・ ・ ・ ・ ・ ・ ・ ・	此 此	須 批 將 此	业, 刺激 测	此執照不能

## EXHIBIT D.11A LETTER FROM DISTRICT OFFICER BUTTERWORTH

Defendants' Exhibits

#### DllA

Ref. No. DOB 283/56(5A)

District Officer Butterworth, P.W. Letter from District Officer Butterworth

Tel. B'worth 61

29th October 1957

29th October 1957

State Secretary, Penang.

Temporary Occupation Licence Arrears to be written off

In accordance with S.S.G.O.167(4) I forward herewith for approval a list of arrears of Temporary Occupation Licence fees to be written off, because the Lots have been unoccupied.

JOHN NG HOONG KEM

District Officer, Butterworth.

Defendants	•
Exhibits	
Exhibits	

D.11A

288.

č

TEMPORARY OCCUPATION LICENCE

DOB 283/56(5A)

	Remarks	
Arrears to be Written Oil - 1957	Amount \$ s	
to be w	Area A.R.P.	
Arrears	Cultivation	
	Lot No.	
	Claim	

8,00 1956 Abandoned vide DOB 200/57(3)					Notice to Quit vide DOB 173/53/3	for Housing
ned vide	– იр –	- op -	- go -	<b>-</b> op -	to Quit	acquired 1e)
6 Abando					Notice 173/53	(Land ac Scheme)
8,00 195	16.00	16.00	16.00	16.00	.ft. 6.00	{
1.2.02	1.2.02	1.2.02	1.200	1.1.33	10,300 sq.ft. 6.00	1
Vegetable	=	=	E	<b>\$</b>	Picking coconut	
Resv.	Resv.	Resv.	Regv.		Picki	
300 ft.	300 ft.	300 ft.	300 ft.	1003(3)	275(3)	
1956 3	1955 3	1955 3	1955 3	1955 4	1955 14	

10

\$78.00

John Ng Hoong Kem District Officer, Butterworth

## EXHIBIT D.11B LETTER FROM DISTRICT OFFICER BUTTERWORTH

Defendants \* Exhibits

D.11B

Ref.No. DOB 283/56(10A)

District Office, Butterworth, P.W.

Letter from District Officer Butterworth

Tel. B'worth 61

22nd October, 1958

22nd October 1958

The State Secretary, PENANG

Temporary Occupation Licence Arrears to be written off

In accordance with S.S.G.O.167(4) I forward herewith for approval a list of arrears of Temporary Occupation Licence fees to be written off.

(Sgd.)

District Officer, Butterworth

P.22/10/58

Defendants' Exhibits  D.11B	290	Remarks	Dues unpaid. Licence cancelled vide DOB 168/55.	qo	do	Unoccupied vide DOB 86/57(12)	Dues unpaid Licence cancelled vide DOB 234/58.			District Officer, Butterworth
	Ice	From the year of Arrears	1956	1956	1956	1955	1955		(Sgd.)	Distri But
	ion Licence itten off.	Amount	12.00	10.00	40,00	12.00	126.00	200.00		
	Temporary Occupation Licence Arrears to be written off.	Area A.R.P.	22,000 sq.ft.	7,200 sq.ft.	5.0.00	0.2.33	6.2.25	Total		
	Ter A:	Gultivation	Fruits & Sea Frontage.	qo	qo	Vegetable	Ni p <b>ah</b>			
	DOB 283/56(10A)	Lot No.	Adj.270(1)	Adj.271(1)	Adj.275(1)	495(1)"T"	578			
	DOB 28	Makim	14	14	14	15	16			

### IN THE JUDICIAL COMMITTEE OF THE PRIVY COUNCIL

ON APPEAL

FROM THE FEDERAL COURT OF MALAYSIA (APPELLATE JURISDICTION)

#### BETWEEN:

THE GOVERNMENT OF THE STATE OF PENANG and

THE CENTRAL ELECTRICITY BOARD OF THE FEDERATION OF MALAYA

(Defendants) Appellants

- and -

BENG HONG OON alias LIM BENG HONG (Married Woman) OON GUAN YONG OON PEH TCHIN and OON PEH SENG

(Plaintiffs) Respondents

RECORD OF PROCEEDINGS

STEPHENSON HARWOOD & TATHAM, Saddlers' Hall, Gutter Lane, Cheapside, London, E.C.2. Solicitors for the Appellants. COWARD CHANCE & CO., St. Swithin's House, Walbrook, London, E.C.4.

Solicitors for the Respondents.